#### **RESOLUTION 04-17**

(passed Q-0)

# TO ADOPT A WRITTEN FISCAL PLAN AND TO ESTABLISH A POLICY FOR THE PROVISION OF CITY SERVICES TO AN ANNEXED AREA (Rhorer/Gordon Area)

WHEREAS, the City of Bloomington desires to annex the area known as the Rhorer/Gordon Area,

which is more specifically described in Ordinance 04-26; and

WHEREAS, responsible planning and state law require adoption of a fiscal plan and a definite

policy for the provision of City services to the annexed area; and

WHEREAS, such a plan has been developed and presented to the Common Council, entitled,

"Fiscal Plan, Annexation of the Rhorer/Gordon Area";

NOW, THEREFORE, BE IT HEREBY RESOLVED BY THE COMMON COUNCIL OF THE CITY OF BLOOMINGTON, MONROE COUNTY, INDIANA, THAT:

SECTION 1. The Common Council of the City of Bloomington, Monroe County, Indiana, hereby approves and adopts the Fiscal Plan, Annexation of the Rhorer/Gordon Area, which plan is attached hereto and made a part hereof, and hereby approves and adopts the specific policies for implementation of the plan as set out therein, and establishes a definite policy to provide services in accordance with said plan.

SECTION 2. Any monies necessary for the provision of services as described and itemized in the attached plan shall be budgeted and appropriated from the applicable fund, pursuant to state law and the City's budget procedure.

SECTION 3. It is anticipated that this annexation will not result in the elimination of jobs for employees of other governmental entities, but in the event it does, then the Director of Employee Services of the City of Bloomington is hereby directed to assist such employees in obtaining new employment but nothing herein shall require the City to hire such employees.

PASSED AND ADOPTED by the Common Council of the City of Bloomington, Monroe County, Indiana, upon this 17th day of September 2004.

MICHAEL DEIKHOYF, Presiden Bloomington Company Council

ATTEST:

REGINA MOORE, Clerk
City of Bloomington

PRESENTED by me to the Mayor of the City of Bloomington, Monroe County, Indiana, upon this Sthe day of September, 2004.

RÉGINA MOORE, Clerk
City of Bloomington

SIGNED and APPROVED by me upon this  $8\tau \mu$  day of

, 200

MARK KRUZAN, Mayor City of Bloomington

City of Biocinii

SYNOPSIS

This resolution approves and adopts the Fiscal Plan, Annexation of the Rhorer/Gordon Area. A fiscal plan is required by state law and sets forth a schedule and policy for the implementation of the various services the City will provide to the annexed area.

Signed copies to: layue co controllar

(passed Q-0)

#### **RESOLUTION 04-17**

## TO ADOPT A WRITTEN FISCAL PLAN AND TO ESTABLISH A POLICY FOR THE PROVISION OF CITY SERVICES TO AN ANNEXED AREA (Rhorer/Gordon Area)

WHEREAS,

the City of Bloomington desires to annex the area known as the Rhorer/Gordon Area,

which is more specifically described in Ordinance 04-26; and

WHEREAS,

responsible planning and state law require adoption of a fiscal plan and a definite

policy for the provision of City services to the annexed area; and

WHEREAS.

such a plan has been developed and presented to the Common Council, entitled,

"Fiscal Plan, Annexation of the Rhorer/Gordon Area";

NOW, THEREFORE, BE IT HEREBY RESOLVED BY THE COMMON COUNCIL OF THE CITY OF BLOOMINGTON, MONROE COUNTY, INDIANA, THAT:

SECTION 1. The Common Council of the City of Bloomington, Monroe County, Indiana, hereby approves and adopts the Fiscal Plan, Annexation of the Rhorer/Gordon Area, which plan is attached hereto and made a part hereof, and hereby approves and adopts the specific policies for implementation of the plan as set out therein, and establishes a definite policy to provide services in accordance with said plan.

SECTION 2. Any monies necessary for the provision of services as described and itemized in the attached plan shall be budgeted and appropriated from the applicable fund, pursuant to state law and the City's budget procedure.

SECTION 3. It is anticipated that this annexation will not result in the elimination of jobs for employees of other governmental entities, but in the event it does, then the Director of Employee Services of the City of Bloomington is hereby directed to assist such employees in obtaining new employment but nothing herein shall require the City to hire such employees.

PASSED AND ADOPTED by the Common Council of the City of Bloomington, Monroe County, Indiana, upon this 3th day of September 2004.

MICHAEL DEIKHOFF, President Bloomington Council

ATTEST:

REGINA MOORE, Clerk
City of Bloomington

PRESENTED by me to the Mayor of the City of Bloomington, Monroe County, Indiana, upon this day of September, 2004.

REGINA MOORE, Clerk
City of Bloomington

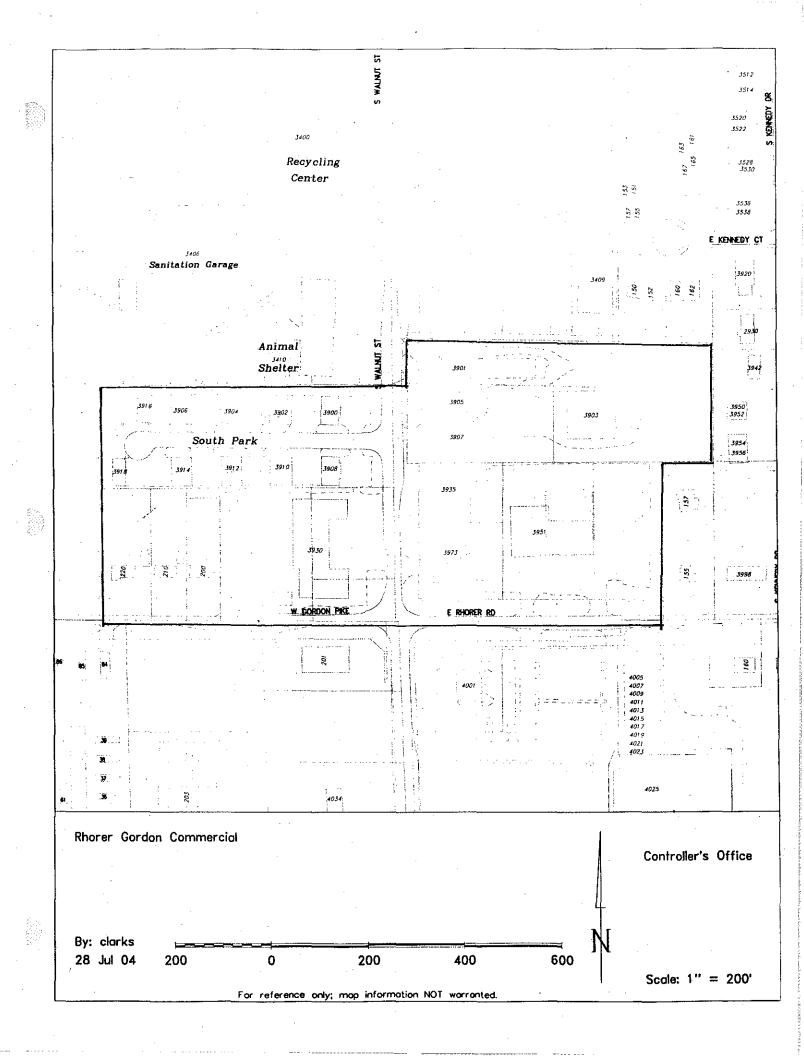
SIGNED and APPROVED by me upon this 8+4 day of

MARK KRUZAN, Mayor City of Bloomington

SYNOPSIS

This resolution approves and adopts the Fiscal Plan, Annexation of the Rhorer/Gordon Area. A fiscal plan is required by state law and sets forth a schedule and policy for the implementation of the various services the City will provide to the annexed area.

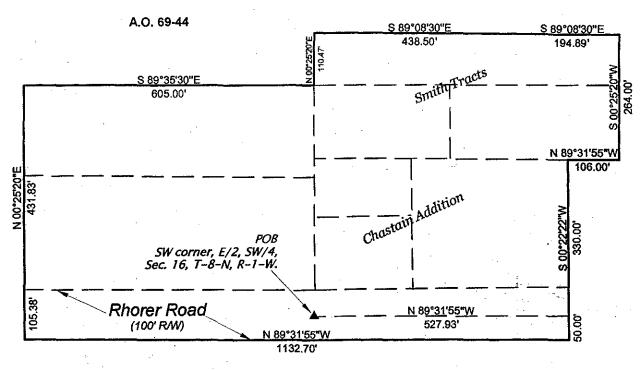
Signed cuptes to: legal Costroller ES

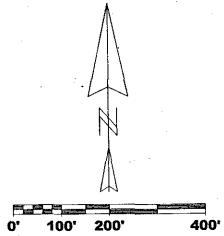


### Bloomington Annexations Rhorer/Gordon Commercial

Job #389

A.O. 94-59





Jess A. Gwinn, RLS #9900019
RR #1, Box 285
Solsberry, IN 47459
812/876-7111



### LEGAL DESCRIPTION BLOOMINGTON ANNEXATIONS RHORER/GORDON COMMERCIAL JOB #389

A part of the southwest quarter of Section 16 and a part of the northwest quarter of Section 21, Township 8 North, Range 1 West, Monroe County, Indiana, and being more particularly described as follows:

Commencing at the southwest corner of the east half of said southwest quarter; thence South 89 degrees 31 minutes 55 seconds East 529.73 feet on the south line of said east half to the POINT OF BEGINNING; thence South 0 degrees 22 minutes 22 seconds West 50.00 feet to the south right-of-way line of Rhorer Road, thence North 89 degrees 31 minutes 55 seconds West 1132.70 feet on said south right-of-way line; thence North 0 degrees 25 minutes 20 seconds East 105.38 feet to the north right-of-way line of Gordon Pike; thence continuing North 0 degrees 25 minutes 20 seconds East 431.83 feet on the east line of Annexation Ordinance 69-44; thence South 89 degrees 35 minutes 30 seconds East 605.00 feet on the south line of said Annexation Ordinance 69-44 to the west line of the aforesaid east half of the southwest quarter; thence North 0 degrees 25 minutes 20 seconds East 110.47 feet on said west line to the south line of Annexation Ordinance 94-59; thence South 89 degrees 08 minutes 30 seconds East 438.50 feet on said south line; thence continuing South 89 degrees 08 minutes 30 seconds East along said south line 194.89 feet; thence South 0 degrees 25 minutes 20 seconds West 264.00 feet; thence North 89 degrees 31 minutes 55 seconds West 106.00 feet; thence South 0 degrees 22 minutes 22 seconds West 330.00 feet to the POINT OF BEGINNING, said described tract containing 15.94 acres, more or less.

This deed description was prepared in the office without benefit of a field survey or examination of adjoining deeds.

The survey work shown hereon was performed either by me or under my direct supervision and control and to the best of my knowledge and belief was performed according to the survey requirements in 865 IAC 1-12-1 to 19.

Jess A. Gwinn, RLS #9300019

RR #1, Box 285 Solsberry, IN 47459 812/876-7111

3/24/04