

TECHNICAL ADVISORY COMMITTEE

September 18, 2019 10:00 – 12:00 p.m. McCloskey Room (#135)

- I. Call to Order and Introductions
- II. Approval of Minutes:
 - a. August 28, 2019
- III. Communications from the Chair and Vice Chair
- IV. Reports from Officers and/or Committees
- V. Reports from Staff
- VI. Old Business
 - a. BMCMPO Bylaws Update*

VII. New Business

- a. FY 2020 2024 Transportation Improvement Program Amendments*
 - (1) INDOT DES#1801087 SR446 HMA Overlay from 7.83 miles N. of SR58 (Chapel Hill Road) to 0.98 miles S of SR46 (E. Moores Pike)
 - (2) Rural Transit Projects DES# 1902111 Replacement of two (2) Low Floor Mini-Vans (LFMV) and replacement of four (4) <30' Transit Vehicles
- VIII. Communications from Committee Members and the public (non-agenda items)
 - a. Topic suggestions for future agendas
- IX. Upcoming Meetings
 - a. Policy Committee October 11, 2019 at 1:30 p.m. (Council Chambers)
 - b. Technical Advisory Committee October 23, 2019 at 10:00 a.m. (McCloskey Room)
 - c. Citizens Advisory Committee October 23, 2019 at 6:30 p.m. (McCloskey Room)

Adjournment

*Action Requested / Public comment prior to vote (limited to five minutes per speaker).

Auxiliary aids for people with disabilities are available upon request with adequate notice. Please call <u>812-349-3429</u> or e-mail <u>human.rights@bloomington.in.gov</u>.



TECHNICAL ADVISORY COMMITTEE MINUTES

August 28, 2019 10:00 – 12:00 p.m. McCloskey Room (#135)

Technical Advisory Committee Minutes are transcribed in a summarized outline manner. Audio recordings of the meeting are available in the Planning & Transportation Department for reference.

Members Present: Jane Fleig, Jim Ude, Chris Muench, Erica Tait, Laura Haley, Kurt Babcock, Paul Satterly, Terri Porter, Sarah Ryterband, Zac Huneck, Lew May, Beth Rosenbarger, Neil Kopper, Steve Cotter

Staff Present: Ryan Clemens, Pat Martin

Guests Present: None.

- I. Call to Order and Introductions
- II. Approval of Minutes:
 - a. June 26, 2019
 *Ryterband moved approval of the June 26, 2019 minutes. Porter seconded. The Motion passes by a voice vote.
- III. Communications from the Chair and Vice Chair Lew May reported that Bloomington Transit successfully obtained a competitive FTA grant for the balance of a second battery electric bus acquisition. The purchase will move forward pending approval by the Bloomington City Council. Bloomington Transit shall order two battery electric buses by the end of calendar year 2019.
- IV. Reports from Officers and/or Committees Paul Satterly reported that Fullerton Pike Phase I has reached substantial completion. The Fullerton Pike Phase II roundabout opened the day before county school corporation classes began. Corridor construction and the bridge continues and shall open by the end of calendar year 2019. A Fullerton Pike Phase III public information meeting is scheduled for September 26th at the project area middle school. Jim Ude reported construction lane switching occurred on SR46 beyond Arlington Road. A bridge beam strike in the project area is under repair. Steve Cotter reported on greenway project planning and construction. Beth Rosenbarger reported on the 2nd Street/Bloomfield Road construction between Patterson Drive and Landmark Avenue. Lew May welcomed Erica Tait from the FHWA, Indiana Division Office.
- V. Reports from Staff
 - a. Staff introduced Erica Tait who is the FHWA, Indiana Division's planner assigned to the BMCMPO. The IU Health Bloomington executive staff shall make a presentation to the BMCMPO Policy Committee on September 13th addressing a project overview and emergency medical support, road enhancements, game day and event traffic management, and questions from the Policy Committee membership.
 - b. The staff presented the FY 2019 Annual List of Obligated Projects (ALOP) with data from INDOT submitted by the staff to the FHWA, Indiana Division.
- VI. Old Business None.
- VII. New Business

- a. FY 2020 2024 Transportation Improvement Program Amendments
 - (1) INDOT Projects
 - (a) DES# 1900098 SR46 Bridge superstructure replacement 6.04 miles W of SR37 @ Jacks Defeat Creek WBL
 - (b) DES# 1800371 SR37 Intersection improvement with added turn lanes at intersection with Dillman Road in Bloomington
 - (c) DES# 1900331 SR46 HMA overlay, structural from SR446 to West junction of SR135
 - (d) DES# 1900710 SR46 Bridge thin deck overlay 0.75 miles West of SR37, EBL over Center Fork Stout Creek
 - (e) DES# 1900711 SR46 Bridge thin deck overlay 0.75 miles West of SR37, WBL over Center Fork Stout Creek
 - (f) DES# 1900717 SR46 Bridge thin deck overlay 1.49 miles West of SR37, EBL over West Fork Stout Creek
 - (g) DES# 1900718 SR46 Bridge thin deck overlay 1.49 miles West of SR37, WBL over West Fork Stout Creek
 - (h) DES# 1902018 Raised Pavement Markings at various locations in the Seymour District
 - ** Sarah Ryterband moved to approve all INDOT projects as presented. Terri Porter seconded. The motion passes by a voice vote.
 - (2) Monroe County Project
 - (a) DES# 1900405 Karst Farm Greenway Connector Trail
 - ** Jane Fleig moved to approve the Karst Farm Greenway Connector Trail project as presented. Jim Ude seconded. The motion passes by a voice vote.
- b. BMCMPO Bylaws Update Staff presented for discussion copies of recommended updates noting a pending distribution to the Policy Committee on September 13th. In-depth TAC and CAC discussions will occur at the September 18th meeting.
- VIII. Communications from Committee Members (non-agenda items)
- IX. Upcoming Meetings
 - a. Policy Committee September 13, 2019 at 1:30 p.m. (Council Chambers)
 - b. Technical Advisory Committee September 18, 2019 at 10:00 a.m. (McCloskey Room)
 - c. Citizens Advisory Committee September 18, 2019 at 6:30 p.m. (McCloskey Room)

Adjournment - Sarah Ryterband motioned to adjourn.

Auxiliary aids for people with disabilities are available upon request with adequate notice. Please call <u>812-349-3429</u> or e-mail <u>human.rights@bloomington.in.gov</u>.

^{*}Action Requested / Public comment prior to vote (limited to five minutes per speaker).



BACKGROUND

Federal legislation requires the establishment of a Metropolitan Planning Organization (MPO) in urban areas where the population exceeds 50,000 people to conduct transportation planning. The basic objective of an MPO is to encourage and to promote the development of transportation systems, embrace multiple modes of transportation, and to minimize transportation related fuel consumption and air pollution.

Indiana Governor Robert D. Orr designated the City of Bloomington Plan Commission as the MPO for the Bloomington urban area on March 4, 1982.

Locally, the Bloomington—Monroe County Metropolitan Planning Organization (MPOBMCMPO) fulfills the MPO mission as an intergovernmental transportation policy group that manages transportation project funding for the Bloomington—Monroe County Urbanized Area (which includes the local public agencies (LPAs) of the City of Bloomington, the Town of Ellettsville, and portions of Monroe County)—The Bloomington—Monroe County Transit, Rural Transit, and Indiana University Campus Bus). The MPO is responsible for ensuring that the transportation planning program in the Urbanized Area incorporates consultation, cooperation, and coordination between the MPO, various civic organizations, and the public. All MPO decisions are endorsed by a Policy Committee upon the recommendation of both the Technical Advisory Committee and the Citizens Advisory Committee.

The Policy Committee (PC) consists of municipal and county elected officials, non-elected members, membership from the Bloomington Public Transportation Corporation, Indiana University, Indiana Department of Transportation (INDOT), and the Federal Highway Administration (FHWA). The Technical Advisory Committee (TAC) includes state and local planners, engineers, transit operators and other transportation-related professionals. The Citizens Advisory Committee (CAC) represents a broad cross-section of Bloomington-and Monroe County citizen and community interests.

The public is actively encouraged to attend MPO meetings and to be involved in the transportation planning process. Meeting agendas for each of the three MPO committees are published online at www.bloomington.in.gov/mpo.

PREAMBLE

The following constitutes the bylaws, procedures, and responsibilities which shall serve to establish, organize, and guide the proper functioning of the Bloomington—Monroe County Metropolitan Planning Organization.

This organization shall be responsible for fulfilling the requirements of the Federal-Aid Highway Act of 1962, as amended, the Urban Mass Transportation Act of 1964, as amended, and other subsequent laws setting forth requirements for transportation planning for all modes of travel. This responsibility shall be accomplished within a cooperative framework properly related to comprehensive planning on a continual basis. This organization shall also carry out any other transportation planning and programming functions as set forth in any agreements entered into by this process and the Indiana Department of Transportation, the U.S. Department of Transportation or in such manner as events shall dictate.



CHAPTER 1: GENERAL PROVISIONS

1.1 Organization Name

The name for the Metropolitan Planning Organization is the Bloomington—Monroe County Metropolitan Planning Organization. It may also be Previously, it has been referred to as the Bloomington Area Transportation Study.

1.2 Organizational Structure

The Metropolitan Planning Organization structure shall consist of three committees:

- 1. Policy Committee (PC);
- 2. Technical Advisory Committee (TAC+); and the
- 3. Citizens Advisory Committee (CAC).

1.3 MPO Staff Designation

A. Staff: The following staff members of Tthe City of Bloomington Planning and Transportation Department shall be the staff for the Bloomington-Monroe County Metropolitan Planning Organization. These staff include the Planning Services Manager, Senior Transportation Planner, Transportation Planner, Bicycle and Pedestrian Coordinator, Planning Technician, and Administrative Assistant.

B. Executive Secretary: The City of Bloomington Planning and Transportation Department Director, the Senior Transportation Planner, and/or their Director's designee shall serve as the BMCMPO Executive Secretary on behalf of the MPO as designated by the State of Indiana.

1.4 Policies

- A. **Applicability:** All transportation policies shall apply to all committees and participants of the Bloomington—Monroe County Metropolitan Planning Organization.
- B. Committee Review: The Citizens Advisory Committee and the Technical Advisory Committee shall be afforded sufficient time to comment on drafts prior to action by the Metropolitan Planning Organization Policy Committee.
- C. Adoption: Reports, programs, and plans become official process documents following adoption by resolution of the Metropolitan Planning Organization Policy Committee.
- D. Multimodal Consideration: All MPO committees shall proceed with their respective responsibilities and duties with proper consideration at all times, for all modes of transportation and associated facilities.
- E. Coordination: All studies undertaken by the MPO shall be coordinated with individual modal planning programs and with comprehensive planning efforts in the urban area.

Formatted: Indent: Left: 0.5", Hanging: 0.25"

Formatted: Indent: Left: 0", First line: 0"



- F. Efficient Development: Transportation planning activities shall be used to promote efficient urban development. Reasonable forecasts of land use and socioeconomic conditions shall be made to guide these activities.
- G. Open Meetings: All meetings of the Policy Committee, the Technical Advisory Committee, and the Citizens Advisory Committee, shall be open to the public.
- H. Publications: All published data and/or reports shall be made available to the public and stakeholder agencies.

1.5 Procedures

- A. Rules of Order: The rules of order herein contained shall govern deliberations and meetings of all MPO Committees. Any point of order applicable to the deliberations of the Committees and not contained herein shall be governed by Roberts Rules of Order.
- B. **Voting:** All MPO Committee votes shall be by voice vote; however, upon the request of at least one (1) voting member, a roll call vote shall be taken. Unless specified otherwise in these Bylaws, all motions before MPO Committees shall be decided by a majority vote. In the event of a tie vote, the motion before the Committee shall fail.
- C. Scheduling: All MPO Committee meetings shall be scheduled by the MPO Staff.
- D. Meeting Notice: At least five (5) days notice shall be provided for all MPO Committee meetings.
 - Agenda: A proposed agenda shall be provided to ensure adequate preparation.
 Such agenda shall include the date, time and location of the Committee meeting.
 - 2. <u>Delivery:</u> The notice, agenda, minutes, and other Committee meeting materials may be delivered electronically.
- E. Meeting Cancellation: At the discretion of the City of Bloomington Planning Department Director Executive Secretary and the approval of the Chair of the Committee, a regularly scheduled MPO Committee meeting can be canceled. Notification of the cancellation shall be made at least three (3) days prior to the date of the scheduled meeting.
- F. Committee Chair Participation: During and MPO Committee meeting, the Chair of the Committee may make motions and debate policy items, and shall not be deprived of any rights and privileges of a member by reason of acting as the presiding officer.

1.6 Amendment of Bylaws

- A. Process: Amendments to the MPO Bylaws shall be made according to the following process:
 - Committee Review: Proposed bylaws amendments shall be placed on the agendas of the next available Technical Advisory Committee and Citizens Advisory Committee meetings. The Policy Committee shall not take action on



- proposed amendments before the TAC and CAC have the opportunity to review and comment on such proposals.
- Notice: MPO Staff shall include the proposed bylaws amendment, specifying the exact form of the amendment, in the public notice for any MPO Committee meeting at which the proposal will be reviewed.
- 3. <u>Policy Committee Action:</u> After receiving input from the TAC and CAC, the Policy Committee may vote on the proposed bylaws amendment. Amendments shall become effective upon a positive vote of 2/3 of the voting members of the Policy Committee.
- B. **Staff Role:** The MPO staff shall be responsible for drafting proposed amendments for consideration by the Policy Committee.



CHAPTER 2: POLICY COMMITTEE

2.1 Purpose

The purpose of the <u>Bloomington-Monroe County</u> Metropolitan Planning Organization Policy Committee shall be to serve the Bloomington—Monroe County <u>metropolitan areaMetropolitan Planning Area (MPA)</u> as the official decision making body for transportation planning matters.

2.2 Responsibilities

The responsibilities of the Policy Committee shall be as follows:

- A. To give overall guidance for the transportation planning process;
- B. To have overall responsibility for review and approval of all plans and programs which are developed by the transportation planning process;
- C. To organize membership of the Technical Advisory Committee;
- D. To encourage membership and participation in the Citizens Advisory Committee;
- To take official action on committee recommendations and other matters pertaining to furthering the transportation planning process;
- To adopt transportation goals and objectives to guide the transportation planning process;
- G. To adopt the annual Unified Planning Work Program (UPWP), the Transportation Improvement Program (TIP), the Long-Range Transportation Plan₇ (LRTP), and other plans and reports;
- H. To submit plans and recommendations to participating agencies and obtain resolutions for adoption from governing agencies;
- To establish a transportation study area boundary, also known as the Metropolitan Planning Area (MPA);
- J. To change the designated membership as deemed necessary; and
- K. To ensure that citizen participation is achieved in the transportation planning process.

2.3 Membership

- A. Members: The membership of the Policy Committee shall be as follows:
 - 1. Mayor, City of Bloomington
 - 2. President, Monroe County Commissioners
 - 3. President, Monroe County Council
 - 4. President, City of Bloomington Common Council



- 5. President, Monroe County Plan Commission
- 6. President, City of Bloomington Plan Commission
- 7. President, Ellettsville Town Council
- 8. Chair, Board of Directors, Bloomington Public Transportation Corporation
- Director of Real Estate Vice President & Chief Administrative Officer, Indiana University
- 10. Director, City of Bloomington Public Works Department
- 11. Director, Monroe County Highway Department
- 12. Chair, **BMC**MPO Citizens Advisory Committee
- 13. Deputy Commissioner Director, INDOT Seymour District
- Indiana Division Administrator, Federal Highway Administration FHWA, Indiana Division (Non-Voting)
- Regional Administrator Region 5, Federal Transit Administration FTA, Region V-(Non-Voting)
- B. Alternate Representation: If the designated Policy Committee representative for a board, commission, institution, or other organization is unable to serve on the Policy Committee, an alternate representative may be appointed by the same board, commission, institution, or organization to serve the term of the regular designee. In such cases, the regular designee shall not be required to submit a proxy statement for each meeting that the alternate representative attends.
- C. Terms: The voting members of the Policy Committee shall serve terms on the Committee that coincide with the terms of their respective offices.
- D. **Proxy:** Each voting member of the Policy Committee may name a proxy in writing for a particular meeting or vote.
 - Representation: The proxy shall be from the same agency, jurisdiction, or organization which the member represents.
 - 2. Powers: The proxy's powers shall be delineated in the written notice.
 - 3. <u>Notification:</u> The member shall be responsible for notifying the proxy of meetings, and once confirmed, notify MPO staff of the proxy representation.
 - 4. <u>Committee Chair Proxy:</u> If the Chair of the Policy Committee is absent, then the Vice-Chair shall conduct the meeting, even if the Chair designates a proxy.
- E. Additional Appointments: Additional appointments to, or changes in the composition of, the Policy Committee shall require an amendment to these Bylaws as outlined in Section 1.6. Any Policy Committee membership changes shall be made in consultation with the Indiana Department of Transportation, the Federal Highway Administration and the Federal Transit Administration.

2.4 Officers

A. Officers: The Policy Committee shall elect the following officers:



- 1. Chair
- 2. Vice-Chair
- B. **Eligibility:** Officers of the Policy Committee shall be chosen from the voting members of the Policy Committee.
- C. Elections: Election of officers shall occur in Januaryat the first Policy Committee meeting of each calendar year. Elections for all officers shall be by majority vote.
- D. **Duties:** The duties of the elected officers of the Policy Committee shall be as follows:
 - 1. Chair
 - a. Preside over the meetings of the Policy Committee.
 - 2. Vice-Chair
 - a. In the absence of the Policy Committee Chair, to preside over the meetings of the Policy Committee.

2.5 Meeting Procedure

- A. **Quorum:** A quorum shall consist of seven (7) voting members of the Policy Committee or their proxies.
 - Committee Action: No action shall be taken by the Policy Committee without a quorum.
 - <u>Rescheduling:</u> If a quorum is not present, those present may tentatively reschedule the meeting to another day when a quorum can be obtained.
- B. Schedule: Meetings of the Policy Committee shall be open to the public and be held on a bimonthly basis or monthly on the second Friday of each month except for theduring the months of month of the summer recess and winter recessJuly and December. Our as needed for special business.
- C. **Special Votes:** The Chair of the Policy Committee may request a mail, fax, or e-mail vote on issues already presented at previous meetings.
 - <u>Limitations:</u> This practice will be used only if Federal and/or State imposed deadlines are an issue or if the vote is necessitated due to the urgency of a local, State, or Federal project.
 - Committee Report: A mail, fax, or e-mail vote will be presented at the next scheduled Policy Committee meeting as part of the previous meeting minutes.

2.6 Order of Business

The business of the Policy Committee shall be taken up for consideration and disposition in the following order, unless order is suspended by unanimous consent:

- 1. 1. Call to order by the Chair
- 2. 2. Approval of minutes the Agenda
- 3. Approval of Minutes of the Pprevious Mmeeting

Formatted: Numbered + Level: 1 + Numbering Style: 1, 2, 3, ... + Start at: 1 + Alignment: Left + Aligned at: 0.75" + Indent at: 1"



- 34. Communications from the Chair
- 45. Reports from officers Officers and/or committees Committees
- 56. Reports from the MPO staffStaff
- 67. Old Business

Public comment prior to vote (limited to five minutes per speaker)

8. New Business

Public comment prior to vote (limited to five minutes per speaker, and may be reduced by the Chair if numerous people wish to speak)

New Business

Public comment prior to vote (limited to five minutes per speaker)

- 89. Public comment on matters not included on the agenda
- $\underline{10}$. Communications from Committee members on matters not included in the agenda
- 911.——Adjournment



CHAPTER 3: TECHNICAL ADVISORY COMMITTEE

3.1 Purpose

The purpose of the Technical Advisory Committee is to provide the MPO Policy Committee with technical support concerning the development of annual documents and the implementation of specific projects contained therein.

3.2 Responsibilities

The responsibilities of the Technical Advisory Committee shall be:

- A. To recommend technical methods, procedures, and standards to the Policy Committee to further the transportation planning process;
- B. To help coordinate work of operating departments and agencies participating in the transportation planning process;
- C. To discuss and recommend alternative transportation plans and programs to the Policy Committee; and
- D. To comment and make recommendations on draft reports of the Unified Planning Work Program (UPWP), the Transportation Improvement Program (TIP), the Long-Range Transportation Plan, (LRTP), and other plans and reports.

3.3 Membership

- A. **Members:** The membership of the Technical Advisory Committee shall -be as follows:
 - 1. City Engineer, City of Bloomington
 - 2. Deputy Director Public Works, City of Bloomington
 - 3. Controller, City of Bloomington
 - 4. Planning Director, City of Bloomington
 - Director of Operations & Development, City of Bloomington Parks and Recreation
 - 6. Assistant Utilities Assistant Engineer Director, City of Bloomington Utilities
 - 7. GIS Coordinator, City of Bloomington
 - 8. <u>Director of Street OperationsStreets Superintendent</u>, City of Bloomington<u>Street Department</u>
 - 9. Highway Engineer Assistant Director, Monroe County Highway Department
 - 10. Director, Monroe County Planning Department
 - 11. Auditor, Monroe County
 - 12. Parks & Recreation Administrator Director, Monroe County
 - 13. GIS Coordinator, Monroe County
 - 14. <u>Planning Director Director of Planning Services</u>, Town of Ellettsville <u>Planning Department</u>
 - 15. <u>Street Commissioner Town Engineer</u>, Town of Ellettsville <u>Street Department</u>

Formatted: Font color: Red, Strikethrough



- 16. <u>Director of IU Campus Bus Service Executive Director of Transportation</u>, Indiana University
- 17. General Manager, Bloomington Transit
- 18. Chief Executive Officer Manager, Area-10 Rural Transit
- 19. Executive Director, Monroe County Airport
- 20. <u>Director of Building Operations Transportation Director</u>, Monroe County Community School Corporation
- Transportation Director, Richland-Bean Blossom Community School Corporation
- 22. Vice-Chair, Citizens Advisory Committee
- 23. Transportation Planner/MPO Liaison, INDOT-Planning/Programming Representative
- 24. Project Manager Transit, INDOT-Public Transportation Representative
- 25. <u>Special Projects Engineer</u>, INDOT Seymour District Office, Planning and Programming Director
- 26. <u>Community Planner Indiana Division, Federal Highway Administration</u> FHWA, Indiana Division (Non-Voting)
- 27. Community Planner Region 5, Federal Transit Administration FTA, Region V (Non-Voting)
- B. Alternate Representation: If the designated Technical Advisory Committee representative for a department, board, commission, institution, or other organization is unable to serve on the Technical Advisory Committee, an alternate representative may be appointed by the same department, board, commission, institution, or organization to serve the term of the regular designee. In such cases, the regular designee shall not be required to submit a proxy statement for each meeting that the alternate representative attends.
- C. **Terms:** The voting members of the Technical Advisory Committee shall serve terms on the Committee that coincide with the terms of their respective offices.
- D. Proxy: Each voting member of the Technical Advisory Committee may name a proxy in writing for a particular meeting or vote.
 - <u>Representation:</u> The proxy shall be from the same agency, jurisdiction, or organization which the member represents.
 - 2. <u>Powers:</u> The proxy's powers shall be delineated in the written notice.
 - 3. <u>Notification:</u> The member shall be responsible for notifying the proxy of meetings, and once confirmed, notify the MPO staff of the proxy representative.
 - Committee Chair Proxy: If the Chair of the Technical Advisory Committee is absent and designates a proxy, then the Vice-Chair shall conduct the meeting even if the Chair designates a proxy.
- E. Additional Appointments: Additional appointments to, or changes in the composition of, the Technical Advisory Committee shall require an amendment to



these Bylaws as outlined in Section 1.6. Any Technical Advisory Committee membership changes shall be made in consultation with the Indiana Department of Transportation, the Federal Highway Administration and the Federal Transit Administration.

3.4 Officers

- A. **Officers:** The Technical Advisory Committee shall elect the following officers:
 - 1 Chair
 - 2. Vice-Chair
- B. **Eligibility:** Officers of the Technical Advisory Committee shall be chosen from the voting members of the Technical Advisory Committee.
- C. Elections: Election of officers shall occur in <u>Januaryat the first Technical Advisory</u> Committee meeting of each <u>calendar</u> year. Elections for all officers shall be by majority vote.
- D. **Duties:** The duties of the elected officers of the Technical Advisory Committee shall be as follows:
 - 1. Chair
 - a. Preside over the meetings of the Technical Advisory Committee.
 - Vice-Chair
 - a. In the absence of the Technical Advisory Committee Chair, to preside over the meetings of the Technical Advisory Committee.

3.5 Meeting Procedure

- A. **Quorum:** A quorum shall consist of nine (9) voting members of the Technical Advisory Committee, or their proxies.
 - Committee Action: No action shall be taken by the Technical Advisory Committee without a quorum.
 - Rescheduling: If a quorum is not present, those present may tentatively reschedule the meeting to another day when a quorum can be obtained.
- B. Schedule: Meetings of the Technical Advisory Committee shall be open to the public and be_held on a monthly basis except for during the month of the summer recess and winter recesswith the exception of July and December, or as needed for special business.
- C. Special Votes: The Chair of the Technical Advisory Committee may request a mail, fax, or e-mail vote on issues already presented at previous meetings.



- <u>Limitations:</u> This practice will be used only if Federal and/or State imposed deadlines are an issue or if the vote is necessitated due to the urgency of a local, State, or Federal project.
- Committee Report: A mail, fax, or e-mail vote will be presented at the next scheduled Technical Advisory Committee meeting as part of the previous meeting minutes.

3.6 Order of Business

The business of the Technical Advisory Committee shall be taken up for consideration and disposition in the following order, unless order is suspended by unanimous consent:

- 1. Call to order by the Chair
- 2. Approval of minutesthe Agenda
- 3. Approval of Minutes of the previous meeting
- 34. Communications from the Chair
- 45. Reports from officers and/or committees
- 56. Reports from the MPO staff
- 67. Old Business

Public comment prior to vote (limited to five minutes per speaker)

- 78. New Business
 - Public comment prior to vote (limited to five minutes per speaker)
- 8. Communications from Committee membersthe public on matters not included in the agenda Agenda
- Communications from Committee members on matters not included in the Agenda
- 10. Adjournment



Formatted: Font: Arial, 12 pt, Bold

CHAPTER 4: CITIZENS ADVISORY COMMITTEE

4.1 Purpose

The purpose of the Citizens Advisory Committee (CAC) is to serve as the formal means through which active citizen participation provides the Policy Committee with public input on official decision making for transportation planning matters.

4.2 Responsibilities

The responsibilities of the Citizens Advisory Committee shall be:

- A. To foster and develop citizen awareness and understanding regarding transportation policy and planning;
- B. To promote necessary interaction between citizens and the Policy Committee, the Technical Advisory Committee, and the Metropolitan Planning Organization staff; and
- C. To keep the Policy Committee, the Technical Advisory Committee, and the Metropolitan Planning Organization staff apprised of current and emerging citizen concerns in relation to transportation issues within the urban area.

4.3 Membership

A. Members: The membership of the Citizens Advisory Committee shall be comprised of citizens of the City of Bloomington, Monroe County and the Town of Ellettsville. Key stakeholder groups, agencies and organizations from each community should also be represented. The following groups, as well as others that may not be listed, are strongly encouraged to send a representative to participate in the Citizens Advisory Committee.



- 1. Bloomington Traffic Commission
- 2. Monroe County Traffic Commission
- 3. Indiana University Student Association
- 4. Bloomington Commission on Sustainability
- 5. Bloomington Bicycle and Pedestrian Safety Commission
- 6. Greater Bloomington Chamber of Commerce
- 7. Ellettsville Chamber of Commerce
- 8. Bloomington Environmental Commission
- 9. League of Women Voters
- 10. Bloomington Historic Preservation Commission
- 11. Bloomington Council of Neighborhood Associations
- 12. Bloomington Bicycle Club
- 13. Bloomington Board of Realtors
- 14. Bloomington Council for Community Accessibility
- 15. Downtown Bloomington, Inc.
- 16. Area 10 Agency on Aging
- 17. Bloomington Urban Enterprise Association
- 18. Monroe County Soil & Water Conservation District
- 19. INDOT, Seymour District (Non-voting)
- 20. FHWA, Indiana Division (Non-Voting)
- B. Eligibility: All citizens and organization representatives that attend Citizens Advisory Committee meetings shall be considered Committee Members.
- C. Registration: Anyone wishing to become a member of the Committee shall register using a form provided by the MPO Staff. Such registration shall include contact information (mailing address, phone number, email address, etc.) as well as indicate whether the member has been designated as an official representative of a community organization or agency.
- D. Voting Privileges: Citizens Advisory Committee members shall attend three (3) consecutive Committee meetings before they are eligible to vote on Committee business. Members may vote on Committee business as of the third consecutive meeting they attend.
- E. **Revocation of Voting Privileges:** Citizens Advisory Committee members who miss three consecutive meetings may have their voting privileges revoked with concurrence from the Chair and Vice-Chair. Exceptions may be made if the Committee member can demonstrate extenuating circumstances. A Committee member whose voting privileges have been revoked shall be required to follow the process outlined in 4.3(D) to regain voting status.



4.4 Officers

- A. Officers: The Citizens Advisory Committee shall elect the following officers:
 - 1. Chair
 - 2. Vice-Chair
- B. **Eligibility:** Officers of the Citizens Advisory Committee shall be chosen from the voting members of the Citizens Advisory Committee.
- C. Elections: Election of officers shall occur in <u>Januaryat</u> the first <u>Citizens Advisory</u> <u>Committee meeting</u> of each <u>calendar</u> year. Officers shall be elected by a secret ballot of the voting members of the Committee. Elections for all officers shall be by majority vote.
- D. **Duties:** The duties of the elected officers of the Citizens Advisory Committee shall be as follows:
 - 1. Chair
 - a. Preside over the meetings of the Citizens Advisory Committee.
 - Set the Agenda for Citizens Advisory Committee meetings, in consultation with the Vice-Chair and the MPO Staff.
 - c. Attend meetings of the Policy Committee as a voting member.
 - 2. Vice-Chair
 - In the absence of the Committee Chair, to preside over the meetings of the Citizens Advisory Committee.
 - b. Set the Agenda for Citizens Advisory Committee meetings, in consultation with the Chair and the MPO Staff.
 - c. Attend meetings of the Technical Advisory Committee as a voting member.

4.5 Meeting Procedure

- A. **Quorum:** A quorum shall consist of a simple majority of Citizens Advisory Committee members eligible to vote. At an absolute minimum, quorum shall consist of four (4) voting-eligible Committee members.
 - <u>Committee Action:</u> No action shall be taken by the Citizens Advisory Committee without a quorum.
 - Rescheduling: If a quorum is not present, those present may tentatively
 reschedule the meeting to another day when a quorum can be obtained. The
 members present may also conduct the meeting as an informational session, but
 shall not take any official action on business items.
- B. **Schedule:** Meetings of the Citizens Advisory Committee shall be open to the public and be held on a monthly basis, except for during the month of the summer recess and winter recess, or as needed for special business.
- C. **Special Votes:** The Chair of the Citizens Advisory Committee may request a mail, fax, or e-mail vote on issues already presented at previous meetings.



- Limitations: This practice will be used only if Federal and/or State imposed deadlines are an issue or if the vote is necessitated due to the urgency of a local, State, or Federal project.
- Committee Report: A mail, fax, or e-mail vote will be presented at the next scheduled Citizens Advisory Committee meeting as part of the previous meeting minutes.
- D. **Agenda Items:** Members of the CAC may suggest agenda items at least seven (7) days prior to the next scheduled meeting.

4.6 Order of Business

The business of the Citizens Advisory Committee shall be taken up for consideration and disposition in the following order, unless order is suspended by unanimous consent.

- 1. Call to order by the Chair
- 2.—_Approval of minutes of the previous meeting Agenda
- 33. Approval of Minutes of the previous meeting
- 4. Communications from the Chair
- 45. Reports from officers and/or committees
- 56. Reports from the MPO staff
- 67. Old Business

Public comment prior to vote (limited at the discretion of the Chair)

- 78. New Business
 - Public comment prior to vote (limited at the discretion of the Chair)
- 89. Communications from the public on matters not included in the agenda.
- $\underline{10}$. Communications from Committee members on matters not included in the agenda
- 9<u>11</u>. Adjournment



To: BMCMPO Technical Advisory Committee & Citizens Advisory Committee

From: Pat Martin, Ryan Clemens

Date: September 15, 2019

Re: FY 2020 - 2024 Transportation Improvement Program (TIP) Amendments

INDOT requests two (2) amendments to the BMCMPO FY 2020-2024 TIP. The proposed amendments include:

SR446 from 7.83 miles N of SR58 (Chapel Hill Rd) to 0.98 miles S of SR46 (E Moores Pike) – HMA Overlay, Preventative Maintenance (DES#1801087)

SR446 HMA Overlay, Preventative Maintenance (DES#1801087)											
Project Phase	Fiscal Year	Federal Source	Federal Funding	State Match	Total						
CN	2020	STP	\$3,377,601	\$844,400	\$4,222,001						
Totals			\$3,377,601	\$844,400	\$4,222,001						

Rural Transit – Two (2) Low Floor Mini Vans (LFMV) vehicle replacements and four (4) <30 foot transit vehicle replacements (DES#1902111). This project will replace a total of six (6) current Rural Transit vehicles beyond their useful service life.

Rural Transit -	- Six (6) Vehicle	Replacements (DI	ES#1902111)		
Project Phase	Fiscal Year	Federal Source	Federal Funding	State Match	Total
CN	2020	FTA 5339	\$239,200	\$60,040	\$299.240
Totals			\$239,200	\$60,040	\$299,240

Requested Action

Recommend the addition of the presented projects to the BMCMPO FY2020-2024 Transportation Improvement Program amendments for the October 11, 2019 BMCMPO Policy Committee meeting.

PPM/pm



$\textbf{Bloomington/Monroe} \ \textbf{County} \ \textbf{Metropolitan} \ \textbf{Planning} \ \textbf{Organization} \\ \text{{\tiny TIP Project Form (Updated 01/03/2017)}} \\$

Transportation Improvement Program Project Request Form

NOTE: This form must be completed in its entirety in order for a new project to be considered for inclusion in the Transportation Improvement Program (TIP) *OR* to make changes to an existing project already programmed in the TIP. Please complete all parts, including signature verification and attach support materials before returning to BMCMPO staff at the address listed below.

Mail:	401 N. PO Bo	ington/Monroe County MP Morton Street Suite 160 x 100 ington, IN 47402	O -OR-	email: fax:	mpo@bloomington.in.gov (812) 349-3535	
1. Public A	Agency	Information (Fill in al	ll applicable f	ields):		
☐ Monroe C	County	☐ City of Bloomington	□ То	wn of Ellett	sville xx INDOT	
☐ Rural Tra	nsit	☐ Indiana University	☐ Bl	oomington	Transit	
Contact Name	e (<u>ERC</u>) k	Karlei Metcalf Phone: 8	12-524-3792	Fa	X:	
Address: 185	5 Agrico	Lane, Seymour, IN 47274				
Email: kmeto	ealf@indo	ot.in.gov				
2. Project	Inform	nation: (Fill in all applic	cable fields):			
• Proje	ct Name:	DES Number: #1801087	<mark>7</mark>			
• Is this	s project a	ılready in the TIP?	Yes	x□ No		
• Project	ct Locatio	on: <mark>7.83 miles N of SR 58 (</mark>	Chapel Hill R	(d) to 0.98 m	niles S of SR 46 (E Moores Pik	e)
• Brief	Project D	escription:HMA Overlay, l	Preventive Ma	aintenance		
• Suppo	ort for the	Project (e.g. Local plans, I	LRTP, TDP, e	tc.):		
• Allied	d Projects	(other projects related to the	nis one):	<u> </u>		
		et have an Intelligent Transject included in the MPO's			nent?N/A	

3. Financial Plan:

Identify *ALL* anticipated project costs for all phases, including total anticipated project costs beyond the four years to be programmed in the TIP (i.e. outlying years). Please identify any illustrative phases or costs in *italics*.

Note: Fiscal Year runs from July 1 to June 30 (ie: FY 2016 starts 7/1/15 and ends 6/30/16.)

Phase	Funding Source	FY 2018	FY 2019	FY 2020	FY 2021	Outlying Years
	NHPP	\$		\$	\$	\$
PE	State	\$		\$	\$	\$
		\$	\$	\$	\$	\$
	STP	\$	\$	\$3,377601		\$
CN	ST		\$	\$844,400		\$
		\$	\$	\$	\$	\$
	NHPP	\$		\$	\$	\$
RW	ST	\$		\$	\$	\$
		\$	\$	\$	\$	\$
	Totals:			4,222,001		\$

Construction Engineering/Inspection:

•	Does the project include an acceptable percentage of construction costs set aside for construction engineering or inspections? \square Yes \square No $x\square$ N/A	
Ye	ear of Implementation Cost:	
•	Has a four percent (4%) inflation factor been applied to all future costs? $x \square Yes$	☐ No

4. Complete Streets

New Projects – If this is a new project to be included in the TIP, then section III **MUST** be completed.

Existing Projects – If a project is already included in the current, adopted TIP (compliant or exempt) and changes have occurred or will occur to the project which would have bearing on the Complete Streets Policy information on file, then all of section III must be updated and resubmitted for consideration.

Not Applicable – If project is subject to the Complete Streets Policy, check the **Not Applicable** box and proceed to Section 5.

x Not Applicable — If project is Not Applicable, please skip to Section 5. The project is not subject to the Complete Streets Policy because it is a transit project, a non-road project, a resurfacing activity that does not alter the current/existing geometric designs of the roadway, a 'grandfathered' local roadway project included in the TIP before the adoption of the policy, or is a project that uses federal funds which the BMCMPO does NOT have programming authority. No Additional Information items (below) have to be provided for projects to which the Complete Streets Policy does not apply: Compliant - The project will accommodate all users of the corridor. The project is new construction or reconstruction of local roadways that will use federal funds through the BMCMPO for any phase of project implementation. Additional Information items 1-8 (below) must be submitted for compliant projects. Exempt - The project is unable to accommodate all users of the corridor due to certain circumstances or special constraints, as detailed in Section IV of the CS Policy. Additional Information items 1, 4-8 (below) must be submitted for exempt projects. Reason for exemption: Additional Information — Attach to this application form the following information as required by the Complete Streets Policy. If any fields are unknown at the time of application, the applicant may indicate that "specific information has not yet been determined." 1) Detailed Scope of Work — Provide relevant details about the project that would be sufficient to use when seeking consulting services (detailed project description, vehicular elements, non-vehicular elements, new construction/reconstruction). 2) Performance Standards — List specific performance standards for multimodal transportation, including, but not limited to transit, pedestrian, bicycle, and automobile users, ADA and Universal Design, environmental, utilities, land use, right of way, historic preservation, maintenance of services plan, and any other pertinent design component in r	Compl	plete Streets Applicability and Compliance – Check one of the	e following:
or reconstruction of local roadways that will use federal funds through the BMCMPO for any phase of project implementation. Additional Information items 1-8 (below) must be submitted for compliant projects. Exempt - The project is unable to accommodate all users of the corridor due to certain circumstances or special constraints, as detailed in Section IV of the CS Policy. Additional Information items 1, 4-8 (below) must be submitted for exempt projects. Reason for exemption:	x No	the Complete Streets Policy because it is a transit project, a not does not alter the current/existing geometric designs of the roaproject included in the TIP before the adoption of the policy, of the BMCMPO does NOT have programming authority. <i>No A</i>	on-road project, a resurfacing activity that adway, a 'grandfathered' local roadway or is a project that uses federal funds which additional Information items (below) have to
or special constraints, as detailed in Section IV of the CS Policy. Additional Information items 1, 4-8 (below) must be submitted for exempt projects. Reason for exemption: Reason for exemption: Additional Information — Attach to this application form the following information as required by the Complete Streets Policy. If any fields are unknown at the time of application, the applicant may indicate that "specific information has not yet been determined." 1) Detailed Scope of Work — Provide relevant details about the project that would be sufficient to use when seeking consulting services (detailed project description, vehicular elements, non-vehicular elements, new construction/reconstruction). 2) Performance Standards — List specific performance standards for multimodal transportation, including, but not limited to transit, pedestrian, bicycle, and automobile users, ADA and Universal Design, environmental, utilities, land use, right of way, historic preservation, maintenance of services plan, and any other pertinent design component in relation to current conditions, during implementation/construction, and upon project completion. 3) Measurable Outcomes — Identify measurable outcomes the project is seeking to attain (e.g. safety, congestion and/or access management, level-of-service, capacity expansion, utility services, etc.) 4) Project Timeline — Identify anticipated timelines for consultant selection, public participation, design, right-of-way acquisition, construction period, and completion date. 5) Key Milestones — identify key milestones (approvals, permits, agreements, design status, etc.) 6) Project Cost — Identify any anticipated cost limitations, additional funding sources, project timing, and other important cost considerations not included in the table above. 7) Public Participation Process — Describe the public participation process (types of outreach, levels of accountability and corresponding response methods to input received, etc.). 8) Stakeholder List — Identify the key partics/ag	□ Сол	or reconstruction of local roadways that will use federal funds project implementation. <i>Additional Information items</i> 1-8 (be	through the BMCMPO for any phase of
Additional Information – Attach to this application form the following information as required by the Complete Streets Policy. If any fields are unknown at the time of application, the applicant may indicate that "specific information has not yet been determined." 1) Detailed Scope of Work – Provide relevant details about the project that would be sufficient to use when seeking consulting services (detailed project description, vehicular elements, non-vehicular elements, new construction/reconstruction). 2) Performance Standards – List specific performance standards for multimodal transportation, including, but not limited to transit, pedestrian, bicycle, and automobile users, ADA and Universal Design, environmental, utilities, land use, right of way, historic preservation, maintenance of services plan, and any other pertinent design component in relation to current conditions, during implementation/construction, and upon project completion. 3) Measurable Outcomes – Identify measurable outcomes the project is seeking to attain (e.g. safety, congestion and/or access management, level-of-service, capacity expansion, utility services, etc.) 4) Project Timeline – Identify anticipated timelines for consultant selection, public participation, design, right-of-way acquisition, construction period, and completion date. 5) Key Milestones – identify key milestones (approvals, permits, agreements, design status, etc.) 6) Project Cost – Identify any anticipated cost limitations, additional funding sources, project timing, and other important cost considerations not included in the table above. 7) Public Participation Process – Describe the public participation process (types of outreach, number and type of meetings, etc.), and the benchmark goals for the project (participation rates, levels of outreach, levels of accountability and corresponding response methods to input received, etc.). 8) Stakeholder List – Identify the key partics/agencies/stakeholders/interest groups anticipated to be engaged during project dev	Exe	or special constraints, as detailed in Section IV of the CS Police	
 Streets Policy. If any fields are unknown at the time of application, the applicant may indicate that "specific information has not yet been determined." Detailed Scope of Work – Provide relevant details about the project that would be sufficient to use when seeking consulting services (detailed project description, vehicular elements, non-vehicular elements, new construction/reconstruction). Performance Standards – List specific performance standards for multimodal transportation, including, but not limited to transit, pedestrian, bicycle, and automobile users, ADA and Universal Design, environmental, utilities, land use, right of way, historic preservation, maintenance of services plan, and any other pertinent design component in relation to current conditions, during implementation/construction, and upon project completion. Measurable Outcomes – Identify measurable outcomes the project is seeking to attain (e.g. safety, congestion and/or access management, level-of-service, capacity expansion, utility services, etc.) Project Timeline – Identify anticipated timelines for consultant selection, public participation, design, right-of-way acquisition, construction period, and completion date. Key Milestones – identify key milestones (approvals, permits, agreements, design status, etc.) Project Cost – Identify any anticipated cost limitations, additional funding sources, project timing, and other important cost considerations not included in the table above. Public Participation Process – Describe the public participation process (types of outreach, number and type of meetings, etc.), and the benchmark goals for the project (participation rates, levels of outreach, levels of accountability and corresponding response methods to input received, etc.). Stakeholder List – Identify the key parties/agencies/stakeholders/interest groups anticipated to be engaged during project development and their respect		Reason for exemption:	
seeking consulting services (detailed project description, vehicular elements, non-vehicular elements, new construction/reconstruction). 2) Performance Standards – List specific performance standards for multimodal transportation, including, but not limited to transit, pedestrian, bicycle, and automobile users, ADA and Universal Design, environmental, utilities, land use, right of way, historic preservation, maintenance of services plan, and any other pertinent design component in relation to current conditions, during implementation/construction, and upon project completion. 3) Measurable Outcomes – Identify measurable outcomes the project is seeking to attain (e.g. safety, congestion and/or access management, level-of-service, capacity expansion, utility services, etc.) 4) Project Timeline – Identify anticipated timelines for consultant selection, public participation, design, right-of-way acquisition, construction period, and completion date. 5) Key Milestones – identify key milestones (approvals, permits, agreements, design status, etc.) 6) Project Cost – Identify any anticipated cost limitations, additional funding sources, project timing, and other important cost considerations not included in the table above. 7) Public Participation Process – Describe the public participation process (types of outreach, number and type of meetings, etc.), and the benchmark goals for the project (participation rates, levels of outreach, levels of accountability and corresponding response methods to input received, etc.). 8) Stakeholder List – Identify the key parties/agencies/stakeholders/interest groups anticipated to be engaged during project development and their respective purpose and roll for being on the list. 5. Verification I hereby certify that the information submitted as part of this form is accurate. Furthermore, if applicable, I certify the project follows the Complete Streets Policy.	Streets	ets Policy. If any fields are unknown at the time of application, the	
but not limited to transit, pedestrian, bicycle, and automobile users, ADA and Universal Design, environmental, utilities, land use, right of way, historic preservation, maintenance of services plan, and any other pertinent design component in relation to current conditions, during implementation/construction, and upon project completion. 3) Measurable Outcomes – Identify measurable outcomes the project is seeking to attain (e.g. safety, congestion and/or access management, level-of-service, capacity expansion, utility services, etc.) 4) Project Timeline – Identify anticipated timelines for consultant selection, public participation, design, right-of-way acquisition, construction period, and completion date. 5) Key Milestones – identify key milestones (approvals, permits, agreements, design status, etc.) 6) Project Cost – Identify any anticipated cost limitations, additional funding sources, project timing, and other important cost considerations not included in the table above. 7) Public Participation Process – Describe the public participation process (types of outreach, number and type of meetings, etc.), and the benchmark goals for the project (participation rates, levels of outreach, levels of accountability and corresponding response methods to input received, etc.). 8) Stakeholder List – Identify the key parties/agencies/stakeholders/interest groups anticipated to be engaged during project development and their respective purpose and roll for being on the list. 5. Verification I hereby certify that the information submitted as part of this form is accurate. Furthermore, if applicable, I certify the project follows the Complete Streets Policy. Robin Bolte 8. Robin Bolte 8. Robin Bolte	1)	seeking consulting services (detailed project description, vehicle	1 5
congestion and/or access management, level-of-service, capacity expansion, utility services, etc.) 4) Project Timeline – Identify anticipated timelines for consultant selection, public participation, design, right-of-way acquisition, construction period, and completion date. 5) Key Milestones – identify key milestones (approvals, permits, agreements, design status, etc.) 6) Project Cost – Identify any anticipated cost limitations, additional funding sources, project timing, and other important cost considerations not included in the table above. 7) Public Participation Process – Describe the public participation process (types of outreach, number and type of meetings, etc.), and the benchmark goals for the project (participation rates, levels of outreach, levels of accountability and corresponding response methods to input received, etc.). 8) Stakeholder List – Identify the key parties/agencies/stakeholders/interest groups anticipated to be engaged during project development and their respective purpose and roll for being on the list. 5. Verification I hereby certify that the information submitted as part of this form is accurate. Furthermore, if applicable, I certify the project follows the Complete Streets Policy. Robin Bolte 08/28/19	2)	but not limited to transit, pedestrian, bicycle, and automobile environmental, utilities, land use, right of way, historic preser other pertinent design component in relation to current conditions.	users, ADA and Universal Design, vation, maintenance of services plan, and any
right-of-way acquisition, construction period, and completion date. 5) Key Milestones – identify key milestones (approvals, permits, agreements, design status, etc.) 6) Project Cost – Identify any anticipated cost limitations, additional funding sources, project timing, and other important cost considerations not included in the table above. 7) Public Participation Process – Describe the public participation process (types of outreach, number and type of meetings, etc.), and the benchmark goals for the project (participation rates, levels of outreach, levels of accountability and corresponding response methods to input received, etc.). 8) Stakeholder List – Identify the key parties/agencies/stakeholders/interest groups anticipated to be engaged during project development and their respective purpose and roll for being on the list. 5. Verification I hereby certify that the information submitted as part of this form is accurate. Furthermore, if applicable, I certify the project follows the Complete Streets Policy. Robin Bolte 08/28/19	3)		
 6) Project Cost – Identify any anticipated cost limitations, additional funding sources, project timing, and other important cost considerations not included in the table above. 7) Public Participation Process – Describe the public participation process (types of outreach, number and type of meetings, etc.), and the benchmark goals for the project (participation rates, levels of outreach, levels of accountability and corresponding response methods to input received, etc.). 8) Stakeholder List – Identify the key parties/agencies/stakeholders/interest groups anticipated to be engaged during project development and their respective purpose and roll for being on the list. 5. Verification I hereby certify that the information submitted as part of this form is accurate. Furthermore, if applicable, I certify the project follows the Complete Streets Policy. Robin Bolte 08/28/19 	4)		
other important cost considerations not included in the table above. 7) Public Participation Process – Describe the public participation process (types of outreach, number and type of meetings, etc.), and the benchmark goals for the project (participation rates, levels of outreach, levels of accountability and corresponding response methods to input received, etc.). 8) Stakeholder List – Identify the key parties/agencies/stakeholders/interest groups anticipated to be engaged during project development and their respective purpose and roll for being on the list. 5. Verification I hereby certify that the information submitted as part of this form is accurate. Furthermore, if applicable, I certify the project follows the Complete Streets Policy.	5)	6) Key Milestones – identify key milestones (approvals, permits	s, agreements, design status, etc.)
type of meetings, etc.), and the benchmark goals for the project (participation rates, levels of outreach, levels of accountability and corresponding response methods to input received, etc.). 8) Stakeholder List – Identify the key parties/agencies/stakeholders/interest groups anticipated to be engaged during project development and their respective purpose and roll for being on the list. 5. Verification I hereby certify that the information submitted as part of this form is accurate. Furthermore, if applicable, I certify the project follows the Complete Streets Policy. Robin Bolte	6)		
I hereby certify that the information submitted as part of this form is accurate. Furthermore, if applicable, I certify the project follows the Complete Streets Policy. Robin Bolte	,	type of meetings, etc.), and the benchmark goals for the project levels of accountability and corresponding response methods (3) Stakeholder List – Identify the key parties/agencies/stakeholder	ct (participation rates, levels of outreach, to input received, etc.). ers/interest groups anticipated to be
the project follows the Complete Streets Policy. Robin Bolte	5. Ver	erification	
			ccurate. Furthermore, if applicable, I certify
	Signati	Robin Bolte	

STIP AMENDMENT and/or MODIFICATION REQUEST

Amendm

Date: 28-Aug 2019

Requestor: Robin Bolte

INDOT 1801087 SR 446 HMA Overlay, Preventive Maintenance 7.83 miles N of SR 58 (Chapel Hill Rd) to 0.98 miles S of SR 46 (E. Moores Pike).	Sp	oonsor	DES	Route	Work Type	Location	County	District	Miles	Federal Category	Asset Program - (State Projects Only)	Phase	Federal	Match	2018	2019	2020	2021	2022	Remarks	Letting Date	MPO
	ND	ОТ	1801087	SR 446		(Chapel Hill Rd) to 0.98 miles S of SR 46 (E.	Monroe	Seymour		STP	Roadway	CN	3,377,601	844,400			4,222,001			Amend CN to current TIP/STIP in 2020. Will be in contract with DES#1801090, another HMA Overlay from the limits of this DES to US 50 on SR 446.	03/04/20	ВМСМРО

1

8/28/2019

IU Health Bloomington

Metropolitan Planning Organization Policy Committee

September 13, 2019



Project Overview & Emergency Medical Support

Brian Shockney, President
IU Health South Central Region



IU Health Bloomington





About the Project

- Facility will include IU's Schools of Nursing, Social Work, Medical Science and Speech and Hearing
- Administrative and EMS Support, which supports 6 locations, will be moving off campus to our North Park site. This will disperse traffic which normally travels to the existing hospital
- The IU Health Bloomington facility is 80,000 square feet larger than the existing hospital
- Facility will include over 80 tons of Indiana Limestone
- \$503M IU Health Project Budget. \$54M IU Budget. Total Budget is \$557M
- Education building completion Oct. 2020 for 1st student January 2021. Hospital completion July 2021 for 1st patient Q4 of 2021



Emergency Medicine Services

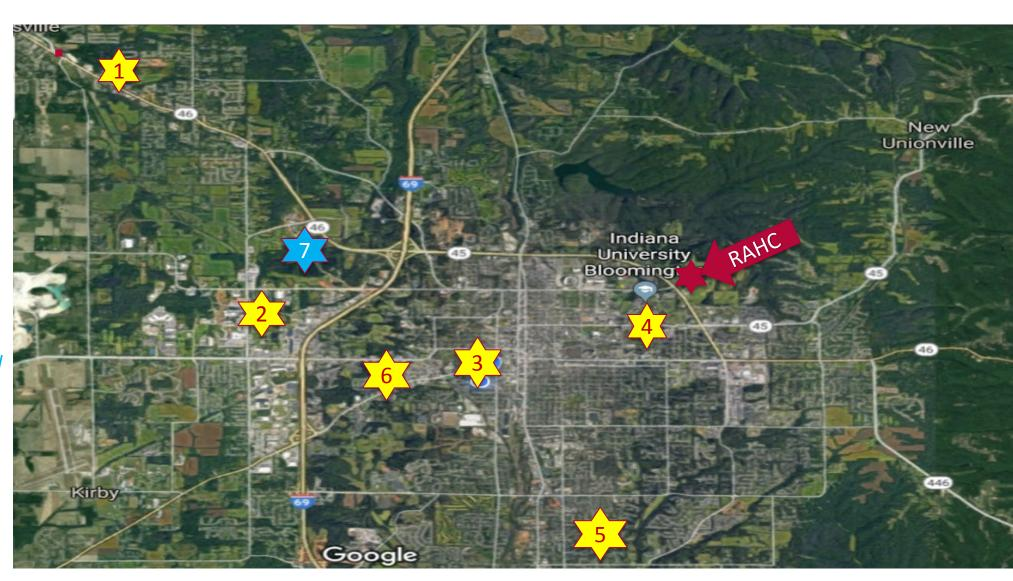


- Dispatch of EMS will take place in the community, closer to actual calls
- 78% of EMS calls are 911 calls
- Ambulances are strategically located throughout Bloomington and Monroe County to optimize response times
- 65% of emergency responses are in Bloomington zip codes

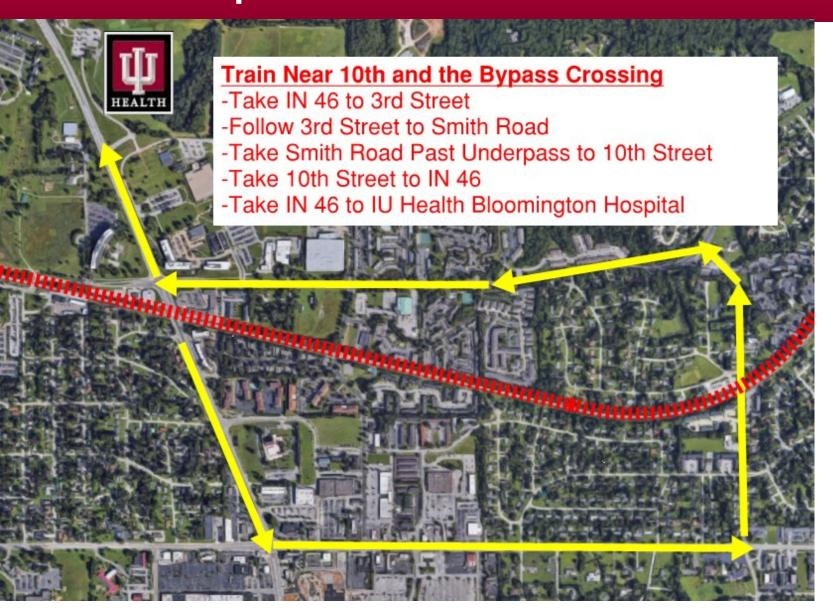


Current/Future EMS Locations

- 1) W. State Road 46
- 2) N. Curry Pike
- 3) W. First Street (Current Hospital Station and Administrative Site)
- 4) E. 7th Street
- 5) S. Kennedy Drive
- 6) S. Patterson Drive (will close on 8/31/20)
- 7) New Admin, Response and Maintenance: Stone Carver Drive – NW Bloomington

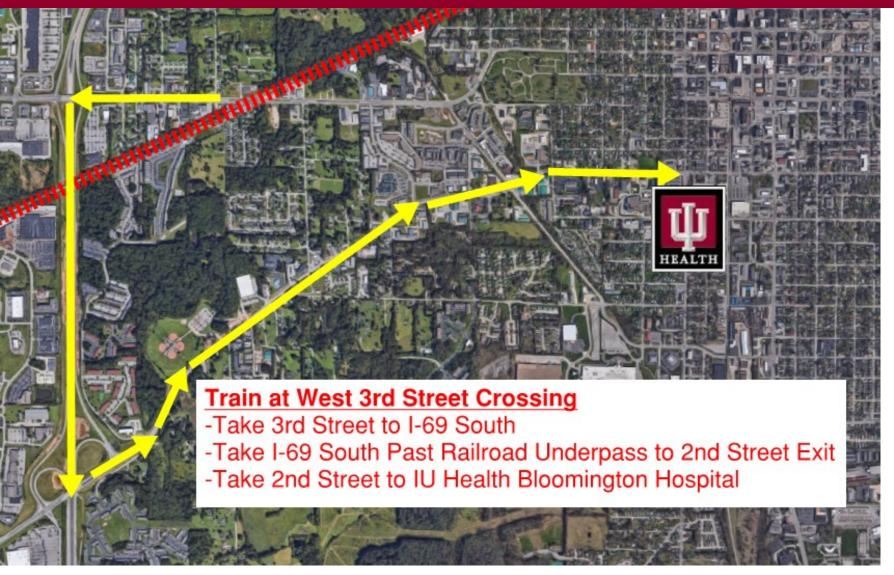


Train Response Plan #1





Train Response Plan #2





Road Enhancements

Hardik Shah, PE, PTOE

American Structurepoint, Inc.



Traffic Study Highlights

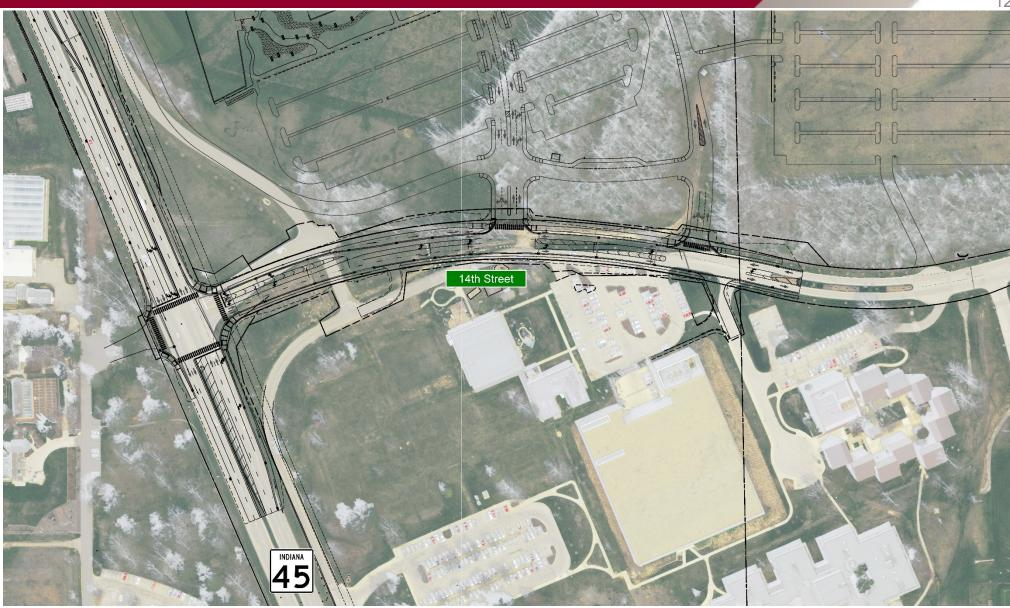
- Purpose of the traffic study was to determine operational impacts of the proposed IU Health Regional Academic Health Center and provide necessary recommendations for roadway improvements
- Traffic forecasted to understand the impacts during two scenarios:
 - Opening year (2021)
 - Horizon year (2031)
- Signal warrant analysis confirmed the need for a traffic signal at the SR 46 & 14th
 Street intersection access to the new hospital campus with the following changes
 to the intersection lane configurations:
 - Additional SB left turn lane and receiving lane on east leg
 - Exclusive left and right turn lanes for the WB approach
- Optimized signal timings for better traffic progression along the SR 46 by pass



Road Enhancement Responsibilities

Туре	Example	Responsibility		RIGHT-OF-WAY LEGE
State Owned	45/46 Bypass 10 th Street/State Rd. 45 (east of Bypass)	INDOT		INDOT RIGHT OF WAY EXISTING IN PROPERTY / PROPOSED EXTENSION (TO BE CITY RIGHT OF A COMPLETON) CITY RIGHT OF WAY EXISTING IN RIGHT—OF—WAY TO BE C THE CITY AFTER RECONSTRUCTION PROPOSED AN HEALTH BLOOMINGTON ROOMS ACADEMIC HEALTH COMPUT ROMS SPRINGS)
City Owned	14 th Street/Range Road	Bloomington		NOTE: CONCEPTUAL LAYOUT (NOT A DESIGN
IU Health Roads	Entry points and site perimeter	IU Health		
City Owned	10 th Street (West side of Bypass)	Bloomington		
		Apartin and the Course of the		
			THE PARTY OF THE P	

Proposed Intersection Improvements SR 45 / SR 46 and 14th Street / Range Road



12

Game Day and Event Traffic Management

Jill Lees, Police Chief Indiana University



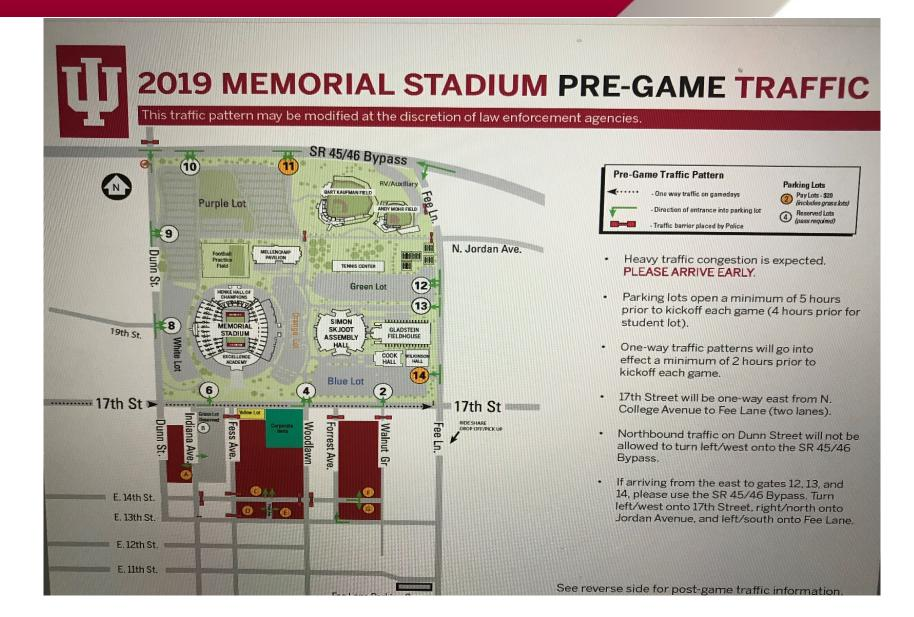
Game Day and Event Traffic

- 150 police officers/cadets per football game
- Command Consists of Police, Fire, EMS, Emergency Management, Security, Event Services, etc.
- Command and Tower work together on traffic issues, EMS/Fire runs, etc.
 (Information relayed through Command)
- Indiana State Police handles the north end of the traffic pattern (Bypass to 3rd and College Mall)
- Other local agencies handle the south end of the traffic pattern (17th St. Fee Lane to Kinser Pike and 10th St. Jordan Ave. to Woodlawn.





Pre-Game Traffic Pattern





Post-Game Traffic Pattern





Traffic Management

- IU plans to ensure all routes (especially along the bypass) remain open near the facility during games and special events.
- IU will ensure emergency vehicles are never impeded getting to the facility.
- Supplemented by the efforts between various stakeholders / agencies and with the proposed installation of traffic signal at SR 46 & 14th Street, the Game Day Volumes scenario shows a substantial improvement.



In Summary

- There has been ongoing planning around the new campus since 2015
- IU and IU Health, in partnership with INDOT and the City of Bloomington are making infrastructure enhancements that are necessary based on traffic studies projecting the impact of the new education facility and hospital
- Scenarios are in place for trains, game day and heavy traffic to ensure access to the hospital
- All entities responsible for roadway improvements around the new hospital are encouraged to align the timing of projects to achieve completion as close to the opening as possible.



Questions