

TECHNICAL ADVISORY COMMITTEE

November 18, 2020 10:00 - 11:30 am Virtual Location via Zoom

https://bloomington.zoom.us/j/93592984493?pwd=ZWliK3VBWkc0WEx2MXNocVcvUCt4Zz09

Clicking on the link will take you to the meeting. You will automatically receive a dial-in number if you want to use your phone for audio and not your computer microphone.

- I. Call to Order and Introductions
- II. Approval of the Meeting Agenda*
- III. Approval of Minutes*
 - a. October 28, 2020
- IV. Communications from the Chair and Vice-Chair
- V. Reports from Officers and/or Committees
 - a. LPA Project Updates
- VI. Reports from the MPO Staff None.
- VII. Old Business None
- VIII. New Business
 - (1) BMCMPO Complete Streets Policy Annual Review*
- IX. Communications from Committee Members (non-agenda items)
 - a. Topic Suggestions for Future Agendas
- X. Upcoming Meetings
 - a. Policy Committee January 8, 2021 at 1:30 p.m. (Virtual)
 - b. Technical Advisory Committee January 27, 2021 at 10:00 a.m. (Virtual)
 - c. Citizens Advisory Committee January 27, 2021 at 6:30 p.m. (Virtual)

Adjournment

*Action Requested / Public comment prior to vote (limited to five minutes per speaker).

Auxiliary aids for people with disabilities are available upon request with adequate notice. Please call 812-349-3429 or e-mail human.rights@bloomington.in.gov.



TECHNICAL ADVISORY COMMITTEE

October 28, 2020 - Minutes 10:00 - 11:30 am Virtual Location via Zoom

https://bloomington.zoom.us/j/97370088740?pwd=YUIWd0NaVWVCZUJoT0wrUGdaMUdUQT09

Clicking on the link will take you to the meeting. You will automatically receive a dial-in number if you want to use your phone for audio and not your computer microphone.

Members Present: Lew May, Brian Noojin, Scott Robinson, Steve Cotter, Neil Kopper, Stephanie Carter (proxy), Paul Satterly, Matt Rhoads, Lisa Salyers, Jackie Nester Jelen

Staff Present: Ryan Clemens, Pat Martin

- I. Call to Order and Introductions
- II. Approval of the Meeting Agenda*
 - a. Kopper moved to approve the agenda. Robinson seconded. Motion carried unanimously by voice vote (9-0)
- III. Approval of Minutes*
 - a. September 23, 2020
 - (1) Kopper moved to approve the minutes. Satterly seconded. Motion carried by 8-0-1 vote.
- IV. Communications from the Chair and Vice-Chair
 - a. None
- V. Reports from Officers and/or Committees
 - a. LPA Project Updates
 - (1) Monroe County
 - (a) Satterly reported on the status of Monroe County Projects. The Woodyard/Curry/Smith project is currently in the stage 3 planning process. The Fullerton Pike Phase 3 project is in the stage 2 planning process with plans being submitted and under review.
 - (b) Kopper reported on the status of City of Bloomington projects. The Winslow/Henderson/Rogers project is wrapping up. The Sare Multiuse Path is still underway with a signal replacement as well as some intersection work. The 17th Street project is still continuing to see delays, but paving will continue soon and the retention wall is completed.
- VI. Reports from the MPO Staff
 - a. 2045 Metropolitan Transportation Plan Submission
 - (1) The Policy Committee unanimously passed the 2045 Metropolitan Transportation Plan and it is currently pending approval from INDOT. Once it is approved, it will immediately go into affect.

VII. Old Business - None

VIII. New Business

- (1) INDOT Statewide Target Performance Measures*
 - (a) Safety Target Performance Measures
 - (b) Pavement Condition Performance Measures
 - (c) Bridge Condition Performance Measures
 - (d) Truck Travel Time Reliability (TTTR) Index Performance Measures

Martin gave the report on the Statewide Target Performance Measures. Discussion ensued.

Robinson moved to recommend approval of the Statewide Target Performance Measures to the Policy Committee. Cotter seconded. Motion carried unanimously by voice vote (10-0)

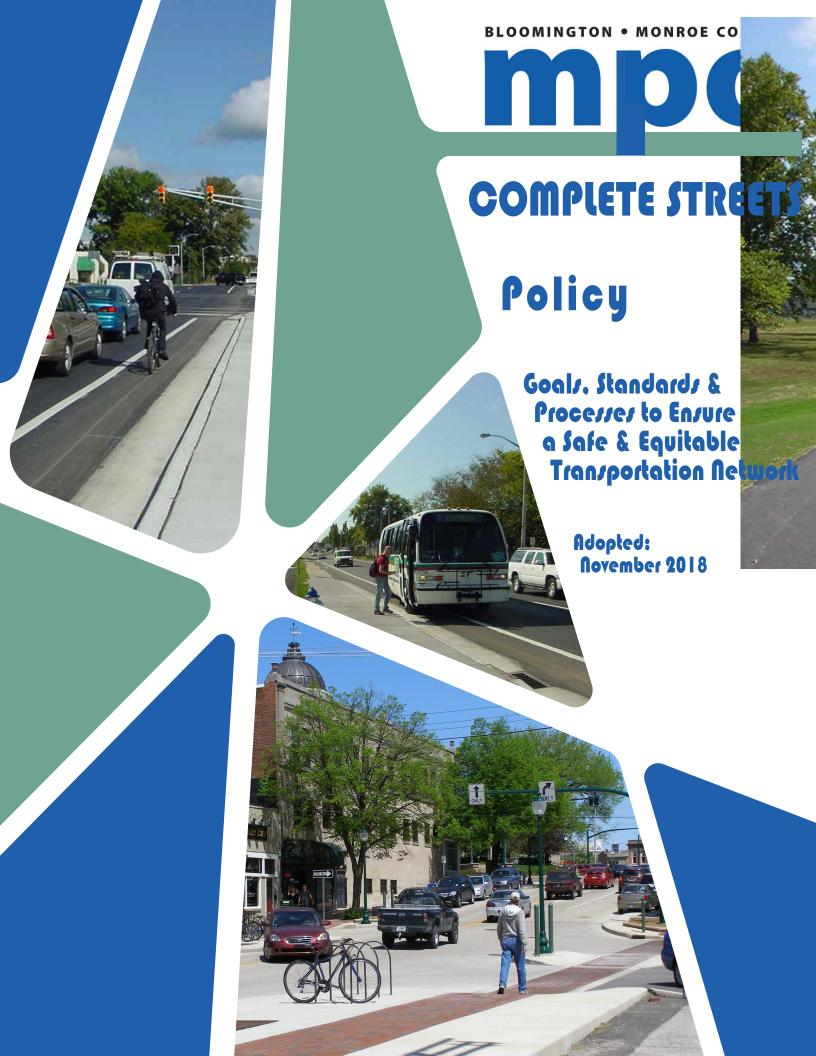
- IX. Communications from Committee Members (non-agenda items)
 - a. Topic Suggestions for Future Agendas
- X. Upcoming Meetings
 - a. Policy Committee November 13, 2020 at 1:30 p.m. (Virtual)
 - b. Technical Advisory Committee November 18, 2020 at 10:00 a.m. (Virtual)
 - c. Citizens Advisory Committee November 18, 2020 at 6:30 p.m. (Virtual)


Adjournment

May moved to adjourn the meeting.

Auxiliary aids for people with disabilities are available upon request with adequate notice. Please call <u>812-349-3429</u> or e-mail <u>human.rights@bloomington.in.gov.</u>

^{*}Action Requested / Public comment prior to vote (limited to five minutes per speaker).





The preparation of this report has been financed in part through grant(s) from the Federal Highway Administration and the Federal Transit Administration, U.S. Department of Transportation, under the Metropolitan Planning Program, Section 104(f) of Title 23, U.S. Code. The contents of this report do not necessarily reflect the official views or policy of the U.S. Department of Transportation.

Bloomington-Monroe County Metropolitan Planning Organization Complete Streets Policy

(BMCMPO Policy Committee Adoption - November 2018)

Table of Contents

I.	DEFINITION	2
II.	APPLICABILITY	2
III.	VISION AND PURPOSE	2
IV.	POLICY	3
V.	PROCESS Transportation Improvement Program (TIP) Development Project Selection Process and Criteria Post-Transportation Improvement Program (TIP) Adoption Community Engagement Complete Streets Design Guidance	5
VI.	EXCEPTIONS Approval Process Appeals Process	7
VII.	EVALUATION Complete Streets Policy Post-Construction Evaluation of Projects	9
VIII.	PERFORMANCE MEASURES Recommended Place Measures and Metrics	9
IX.	PROJECT PRIORITIZATION CRITERIA BMCMPO Transportation Improvement Program – Project Prioritization Criteria	11
X.	GLOSSARY DEFINITIONS	13
Ed	STEPS odate MPO Plans and Documents ucation and Training egrate Transportation and Land Use	13

I. DEFINITION

Complete Streets are roadways designed to accommodate all users, including, but not limited to, pedestrians, bicyclists, users of public transit, and individual mobility devices, people with disabilities, the elderly, motorists, freight providers, emergency responders, and adjacent land users. Through Complete streets, the safety and mobility for vulnerable road users is as much of a priority as all other modes.

II. APPLICABILITY

This policy shall apply to each of the following:

- All new construction and reconstruction/retrofit of local roadways
 that will use federal funds through the Bloomington-Monroe County
 Metropolitan Planning Organization (BMCMPO) for any phase of
 project implementation including planning, design, right-of-way
 acquisition, construction, or construction engineering. This includes all
 maintenance and ongoing operations projects such as resurfacing,
 repaving, restriping, rehabilitation, or other types of changes to the
 transportation system; or
- 2. Local roadway projects that are included in the Transportation Improvement program (TIP) and are not past the Preliminary Field Check Phase or more than thirty percent (30%) complete with design at the time this policy is adopted; or
- 3. Local roadway projects where the BMCMPO has the programming authority to allocate federal funding; or
- 4. Projects which are beyond thirty percent (30%) complete with design are still bound to comply with the 2009 Complete Streets Policy.

III. VISION AND PURPOSE

This Complete Streets Policy is written to empower and direct residents, elected officials, government agencies, planners, engineers, and architects to use an interdisciplinary approach to incorporate the needs of all users into the design and construction of roadway projects funded through the Bloomington-Monroe County Metropolitan Planning Organization (BMCMPO).

The Complete Streets concept is an initiative to design and build roads that adequately accommodate all users of a corridor, including pedestrians, bicyclists, users of mass transit, people with disabilities, the elderly, motorists, freight providers, emergency responders, and adjacent land users. This concept dictates that appropriate accommodations be made so that all modes of transportation can function safely, comfortably and independently in current and future conditions. A Complete Streets policy can be adapted to fit local

community needs and used to direct future transportation planning. Such a policy should incorporate community values and qualities including environment, scenic, aesthetic, historic and natural resources, as well as safety and mobility. This approach demands careful multimodal evaluation for all transportation corridors integrated with best management strategies for land use and transportation.

The desired outcome of this Complete Streets Policy is to create an equitable, balanced and effective transportation system for all types of users that is integrated with adjacent land uses where every roadway user can safely and comfortably travel throughout the community.

The goals of this Complete Streets Policy are:

- To ensure that the safety and mobility of all users of the transportation system are accommodated, including pedestrians, bicyclists, users of mass transit, people with disabilities, the elderly, motorists, freight providers, emergency responders, and adjacent land users;
- 2. To incorporate the principles in this policy into all aspects of the transportation project development process, including project identification, scoping procedures and design approvals, as well as design manuals and performance measures;
- 3. To create a comprehensive, integrated and connected transportation network that supports compact, sustainable development;
- 4. To ensure the use of the latest and best design standards, policies and guidelines;
- 5. To recognize the need for flexibility to accommodate different types of streets and users;
- 6. To ensure that the Complete Streets design solutions fit within the context(s) of the community; and
- 7. To ensure equity for all people who use the transportation network, regardless of race, socioeconomic status or physical ability.

IV. POLICY

1. Roadway projects shall appropriately accommodate the safety and comfort of all users of the transportation system, including pedestrians, bicyclists, users of mass transit, people with disabilities,

the elderly, motorists, freight providers, emergency responders, and adjacent land users. It is important to remember that vulnerable road users have less crash protection than people contained inside vehicles and therefore have a higher risk of being injured or killed in the event of a collision due to the lack of external crash protection provided by larger motor vehicles.

- 2. The BMCMPO will promote the Complete Streets concept throughout the region and, therefore, encourages and recommends that all local MPO partner agencies adopt their own comprehensive Complete Streets policy that applies to projects not funded through the MPO.
- 3. Complete Streets solutions shall be developed to fit within the context(s) of the community and those solutions shall be flexible so that the vision and goals of the BMCMPO Metropolitan Transportation Plan (MTP) can be met.
- 4. The Local Public Agency (LPA) shall identify anticipated phases and key milestones of project development.
- 5. The LPA shall create a project specific community engagement plan.
- 6. The LPA shall maintain open lines of communication with key party/agency/interest groups and shall identify and maintain a key stakeholder list.
- 7. Every project shall ensure that the provision of accommodations for one (1) mode does not prevent safe and comfortable use by another mode.
- 8. Every project shall provide and maintain accommodations for all modes of transportation to continue to use the roadway safely and efficiently during any construction or repair work that encroaches on the right-of-way, sidewalk and multiuse path. For instances where the full closure of a roadway is necessary to complete construction work, detour routes for all modes shall be established and signed using appropriate traffic control signage.
- 9. All projects shall make use of the latest and best design standards, policies and guidelines.
- 10. Projects sponsored by the Indiana Department of Transportation (INDOT) that are located within the BMCMPO urbanizing area are

strongly encouraged to comply with INDOT's self-adopted Complete Streets policy.

V. PROCESS

Transportation Improvement Program (TIP) Development

In response to a BMCMPO issued Call for Projects for any roadway project that seeks to use federal funding and be programmed in the TIP, the Local Public Agency (LPA) shall submit a completed TIP application form. The LPA shall submit the following information to the BMCMPO staff:

- a. A detailed project location map and project description (e.g. project scope, reconstruction/new construction, specify facilities for each mode);
- b. A detailed purpose and need;
- c. A clear relationship to the purpose of a project to the MTP and any other existing plans and policies (e.g. MPO Crash Report);
- d. The intent for the project to be Complete Streets Compliant or to seek a Complete Streets exception;
- e. The amount of federal funding requested by phase (e.g. preliminary engineering, rights-of-way, construction, construction inspection);
- f. The anticipated dates for project design initiation and construction contract letting;
- g. The project stakeholder list or key party/agency/interest group identification list including any underrepresented groups or communities;
- h. The public participation process with goals to attain, such as public meeting dates and what will be accomplished (It is best not to come to the public to simply present pre-established goals but rather to encourage participation and dialogue that leads to useful information. LPA's should be prepared to discuss constructively what the public cares about and ask for ideas.); and
- i. Contact information for the project manager.

Project Selection Process and Criteria

BMCMPO staff shall evaluate project applications based on the Project Prioritization Criteria found in Section X. Project Prioritization Criteria.

The BMCMPO staff will forward the prioritized list and corresponding score sheets for each project to the committees of the MPO as a recommendation for final decision. This list of prioritized projects is not intended to serve as a definitive decision-making tool but rather as guidance for programming projects into the TIP.

Community engagement for project programming shall occur in accordance with the BMCMPO Public Participation Plan.

Post-Transportation Improvement Program (TIP) Adoption 1. Community Engagement

Maintaining a direct line of communication between residents and decision makers can improve outreach efforts and, ultimately, the projects themselves.

- a. The LPA shall update the purpose and need of the project, if necessary, following initial public outreach as established in the original TIP application.
- b. The LPA shall utilize a participatory design approach and engage the community and the MPO Citizens Advisory Committee (CAC) early in the project design process.
- c. At least one (1) public meeting is required, with the expectation that more may be necessary depending on factors such as project cost, size or scope.
- d. The LPA shall engage underrepresented communities and stakeholders identified in the original TIP application.
- e. Outreach strategies should occur at convenient times for the general public and at locations making use of easy and natural gathering spaces such as neighborhood association meetings, community centers, public libraries, or farmers' markets.

2. Complete Streets Design Guidance

Final design plans for all projects will be context-sensitive with the adjacent land use while incorporating Americans with Disabilities Act (ADA) compliant design standards. Each project must be considered both separately and as part of a connected network to determine the level and type of project necessary for the street to be complete. LPA's are strongly encouraged to utilize a participatory design approach to project development.

LPA's shall use the latest and best design standards available with the understanding that some design standards are required such as those

set by the Indiana Department of Transportation (INDOT). Other design guides include, but are not limited to:

- a. U.S. Access Board Public Right-of-Way Accessibility Guidelines (PROWAG);
- b. National Association of City Transportation Officials (NACTO) Urban Street Design Guide;
- c. NACTO Urban Bikeway Design Guide;
- d. Institute of Transportation Engineers (ITE) Designing Walkable Urban Thoroughfares: A Context Sensitive Approach;
- e. American Association of State Highway Transportation Officials (AASHTO) Guide for the Planning, Designing, and Operation of Pedestrian Facilities;
- f. AASHTO Guide for the Development of Bicycle Facilities;
- g. AASHTO Green Book; and
- h. Manual on Uniform Traffic Control Devices (MUTCD) Federal and Indiana Supplement.

VI. EXCEPTIONS

1. Approval Process

- a. LPA's requesting a Complete Streets policy exception shall submit clear and supportive documentation for justifying the exception.
- b. A fourteen (14) day public comment period shall precede any final decisions made by the Policy Committee. The public shall be notified via legal notices in the newspaper, on the MPO website, and via the MPO contact list.
- c. Exceptions to this policy shall be approved by resolution of the MPO Policy Committee with guidance from the Technical and Citizens Advisory Committees and the public at large.
- d. The BMCMPO Policy Committee shall make a decision to certify or not certify an exception under certain circumstances, including the following:
 - i. The project involves a roadway that bicyclists and pedestrians are prohibited by law from using. In such case, efforts should

be made to accommodate bicyclists and pedestrians elsewhere;

- ii. There are extreme topographic or natural resource constraints;
- iii. The Metropolitan Transportation Plan's twenty (20) year or greater Average Daily Traffic (ADT) projection is less than 1000 vehicles per day;
- iv. When other available means or factors indicate an absence of need presently and in the twenty (20) year or greater forecast horizon:
- v. A reasonable and equivalent alternative already exists for certain users or is programmed in the TIP as a separate project; and
- vi. The project is not a roadway improvement project and/or the BMCMPO has no programming authority (e.g. State, Bloomington Transit, Rural Transit, and other projects).
- e. No project shall be granted an exception to any criteria that opposes any item in Section II. Applicability.

2. Appeals Process

Project sponsors may request a re-review of their projects by the Technical Advisory Committee (TAC) subject to the following:

- a. All appeals will be heard and decided upon by a quorum of the TAC on an as needed basis:
- b. The project sponsor shall submit adequate information to explain and substantiate the need for an exception;
- BMCMPO staff will review the request initially and provide a report with recommendations to the TAC in advance of the regular meeting;
- d. Members with conflicts of interest on a particular project must recuse themselves from deliberation on that project; and
- e. A sponsor may appeal only once to the TAC per special case before the decision rests, and a sponsor may not appeal to any other committee of the MPO thereafter.

VII. EVALUATION

1. Complete Streets Policy

The BMCMPO shall, at a minimum, evaluate this policy prior to the adoption of every new TIP. This evaluation shall include recommendations for amendments to the Complete Streets Policy and subsequently be considered by the BMCMPO Citizens Advisory Committee, Technical Advisory Committee and Policy Committee. Recommendations for amendments shall be distributed to the Local Public Agencies for review prior to consideration by the BMCMPO Committees.

2. Post-Construction Evaluation of Projects

The BMCMPO may evaluate projects using the performance measures in Section IX to understand the outputs and outcomes of transportation design, scope, and, ultimately, programming decisions.

VIII. PERFORMANCE MEASURES

The intent of this policy is the creation of a transportation system that accommodates all users and modes. The performance of Complete Streets planning and this Complete Streets Policy will be measured via the metrics below and made available publicly. Data will be presented using trend patterns with the intent to inform the public and decision makers about transportation project funding and design. The adage "what gets measured gets done" is important to remember when measuring the outputs and outcomes of transportation project decisions.

<u>Table 1</u>. Recommended Place Measures and Metrics, is inspired, adapted by, and adopted from <u>Evaluating Complete Streets Projects: A guide for practitioners</u>, a resource created by American Association of Retired Persons (AARP) and Smart Growth America (SGA) for measuring the results of alternative transportation projects. Place Measures fall under the macro-level headings of "Place", "Crash Risk", and "Equity." Application scales consider project and network levels. Detailed applicable project and network "metrics" represent the foundation of each Place Measure and relevant application scale.

Table 1. Recommended Place Measures and Metrics*

PLACE MEASURE	APPLICATION SCALE	METRIC	
	s. Place-based focused	ting and plane land use and buildings can result in streets measurements ensure a product that is compatible and	
Quality of bicycling environment	Project	 Width of bicycle facilities Pavement condition of bicycling facility Bicyclist level of comfort. Comfort is in accord with separation of traffic, volume and speed of cars Right turn on red restrictions 	
Quality of pedestrian environment	Project	 Crossing distance and time Presence of enhanced crosswalks Wait time at intersection Width of walking facility Right turn on red restrictions Planting of new or maintaining existing trees 	
Quality of transit environment	Project	 Transit Level of Service/Multimodal Level of Service (MMLOS) at segment and/or intersection Quality of accommodations for passengers at stops Presence of wayfinding and system information Real-time arrival information Off-board payment option 	
Resident participation	Project	Number of responses gatheredNumber of people at meetings	
Quality of automobile trips	Project	Travel lane pavement condition	
CRASH RISK Safe travel is a fundament injurious crashes and those		afety measures should watch for elements associated with otions of safety.	
Compliance with posted speed limit	Project	 Percentage of drivers exceeding the posted speed limit Match between target speed, design speed, and 85th percentile 	
Crashes	Project	 Number of crashes by mode on project (before and after) Crash severity by mode and location 	
Crashes	Network	Total Number Rate and location by mode	
Fatalities	Project	Number of fatalities by mode on project (before and after)	
Fatalities	Network	Number of fatalities suffered by all modes	

Table 1. Recommended Place Measures and Metrics (continued)

PLACE MEASURE	APPLICATION SCALE	METRIC			
EQUITY Transportation services impact some populations and neighborhoods more than others. In project selection and evaluation, the distribution of impacts and benefits should be looked at for traditional disadvantaged populations.					
Auto trips	Project	Driving trips as portion of total trips along project			
Auto trips	Network	 Driving trips to primary and secondary schools Vehicle Miles Traveled (VMT) per capita Driving commutes to work as portion of total commutes to work 			
Bicycle trips	Project	Bicycling trips as portion of total trips along project			
Bicycle trips	Network	 Bicycling trips as portion of total trips Bicycling commutes to work as portion of total commutes to work 			
Transit trips	Network	 Transit trips as portion of total trips Transit commutes to work as portion of total commutes to work 			
Walk trips	Project	Walk trips as portion of total trips along project			
Walk trips	Network	 Walk trips as portion of total trips in community Walk commutes to work as portion of total commutes to work 			

Source: BMCMPO, November 2018.

IX. Project Prioritization Criteria

The following Project Prioritization Criteria (Table 2) serves the BMCMPO Citizens Advisory Committee, the Technical Advisory Committee, and the Policy Committee as a guiding prioritization framework for the placement of projects into the Transportation Improvement Program (TIP). The BMCMPO is not bound by any outcomes of this process.

Table 2. BMCMPO Transportation Improvement Program – Project Prioritization Criteria

BMCMPO TIP - Project Prioritization Criteria		
when December and Maintenance	Weighting	Yes = 1, No =
rstem Preservation and Maintenance Project improves upon existing infrastructure or serves to retrofit missing infrastructure (e.g., filling in sidewalk gaps)		
Project addresses a maintenance need (e.g. repaving, bridge repair)	15%	
roject is located within existing right of way		
, , , , , , , , , , , , , , , , , , , ,	Total	0
fety		•
oject addresses a known high crash risk location		
roject location is identified in the most recent MPO Crash Report's top 50 crash locations		
roject location is identified in the most recent MPO Crash Report's top 15 bicycle and pedestrian crash locations		
oject incorporates strategies that reduce crash risk		
Geometrical improvement for motorized safety	20%	
Geometrical Improvement for non-motorized safety		
ignalization I mprovement		
ignage/Wayfinding		
roject improves safe travel to nearby schools (within 1 mile)		
Other improvements with rationale as to how the project reduces crash risk		
	Total	0
ulti-Modal Options		
oject incorporates Multi-Modal solutions		
roject located along existing transit service		
roject located along existing pedestrian/bicycle facility roject reduces modal conflict (e.g., traffic signals, grade separation, dedicated lanes)		
troject includes transit accommodations (e.g. pullouts, shelters, dedicated lanes, signal priority) troject includes sidewalk improvements	20%	
troject includes bicycle facility improvements		
troject includes bicycle racinity improvements reject contains high comfort bicycle infrastructure appropriate to facility function (e.g., protected bike lane, multi-use path)		
roject contains high comfort pedestrian infrastructure appropriate to facility function (e.g., protected bits uniter, indirects point) roject contains high comfort pedestrian infrastructure appropriate to facility function (e.g., curb extension, refuge island, crosswalk enhancement	F)	
roject makes a connection to an existing active mode facility	·/	
roject makes a commemon to an oxisming active mode racimy	Total	0
ongestion Management	1 .0.0.	
oject incorporates congestion management strategies		I
Grade separation or dedicated travel space for individual modes		
mprovements to access management		
ignalization improvement		
mproves parallel facility or contributes to alternative routing	10%	
Provides capacity for non-motorized modes		
Adds transit capacity		
Other strategies		
	Total	0
ealth and Equity		
Project provides increased accessibility for people with a low income & minorities		
Project corrects ADA non-compliance		
roject promotes physical activity	10%	
roject reduces vehicle emissions		
Project will not have a negative impact for a natural resource		
roject will not have a negative impact for a socio-cultural resources		_
	Total	0
onsistency with Adopted Plans		ı
roject located along planned transit service		
roject located along planned pedestrian/bicycle facility		
ocal Master Thoroughfare Plan Priority		
ransit Plan Priority Sicycle/Pedestrian Plan Priority	10%	
icycle/Pedestrian Plan Priority Troject supports goals and principles of MPO Metropolitan Transportation Plan	—	-
roject supports goals and principles of MPO Metropolitan transportation Plan roject supports goals and principles of local land use plans		
orgect supports goals and principles of local land use plans Other applicable planning documents		
ины аррисово риний у честота	Total	0
ontext Sensitivity and Land Use	loidi	
oject contributes to the sense of place and matches the surrounding land use		
roject balances the need to move people with other desirable outcomes		
roject involves minimal disruption to the community (e.g., limited land acquisition, limited change in traffic circulation)		
Project is seen as adding lasting value to the community		
oject supports high quality growth and land use principles	15%	
roject improves accessibility and/or connectivity to existing land use development		
roject location supports infill/redevelopment		
roject contributes to transportation network grid development/roadway network connectivity		
Project contributes to transportation network grid development/roadway network connectivity	Total	0

Source: BMCMPO, November 2018.

X. GLOSSARY DEFINITIONS

Participatory Design – an approach to project design that actively involves all stakeholders to ensure the final design meets their needs and is usable.

Underrepresented Area – a geographic area that largely consists of marginalized or minority residents.

Vulnerable Road User or Vulnerable User – a person utilizing the right-of-way for transportation purposes whereby the individual is disadvantaged or limited by either the amount of protection in traffic (e.g. pedestrians and cyclists) or by the amount of task capability to smoothly integrate with other types of traffic (e.g. older or younger individuals). Vulnerable Users do not typically have a protective shell and/or move at slower speeds and are thus more susceptible to physical harm in the event of a collision, especially with vehicles with a larger mass.


NEXT STEPS

1. **Update MPO Plans and Documents.** The MPO should update the *Public Participation Plan* to coincide with this Complete Streets Policy within nine (9) months of the adoption of this policy.

The MPO should update the Metropolitan Transportation Plan (MTP) to coincide with this policy and reevaluate the MTP projects utilizing the project selection process and criteria in this policy. The recommended update should occur within one (1) year of the adoption of this policy.

2. Education and Training. Education about Complete streets roadway design best practices for community members and decision makers is essential. The BMCMPO encourages professional development and training on Complete Streets and active transportation issues for any MPO representative and staff including but not limited to LPA project managers, members of the Policy Committee, the Technical Advisory Committee, the Citizens Advisory Committee, and MPO staff. These individuals are encouraged to attend at least one (1) of the following opportunities per year: the annual Indiana MPO Conference, the Indiana Walk & Bike Summit, the annual Purdue Road School as well as any other Complete Streets related conferences, webinars, workshops and seminars that are sponsored by America Walks, Smart Growth America, the Institute of Transportation Engineers, the American Planning Association, and the Congress for the New Urbanism.

3. **Integrate Transportation and Land Use.** The BMCMPO along with the LPA's should create place-based street typologies to ensure sound transportation project decisions are made in conjunction with sound land use decisions. Place-based street typologies should be adopted/updated along with every MTP.











ADOPTION RESOLUTION FY 2019-04

RESOLUTION ADOPTING THE COMPLETE STREETS POLICY as presented to the Policy Committee of the Bloomington/Monroe County Metropolitan Planning Organization (BMCMPO) on November 9, 2018.

- WHEREAS, the BMCMPO is the organization designated by the Governor of Indiana as the Metropolitan Planning Organization responsible for carrying out, with the State of Indiana, the provisions of 23 U.S.C. 134, and capable of meeting the requirements thereof for the Bloomington, Indiana urbanized area; and
- WHEREAS, it is the intent of the BMCMPO to institutionalize a Complete Streets Policy so that all roads will be designed and built to accommodate all users of a corridor including but not limited to pedestrians, bicyclists, users of public transit, and individual mobility devices, people with disabilities, the elderly, motorists, freight providers, emergency responders, and adjacent land users; and
- WHEREAS, the BMCMPO has prioritized development of a multi-modal system in the stated goals of the Metropolitan Transportation Plan; and
- WHEREAS, the civic guidance of the Citizens Advisory Committee and the technical expertise of the Technical Advisory Committee can ensure that investment in transportation infrastructure addresses the needs of all users of a corridor.

NOW, THEREFORE, BE IT RESOLVED:

- (1) That the Bloomington/Monroe County Metropolitan Planning Organization hereby adopts the Complete Streets Policy herein attached; and
- (2) That the adopted policy shall be forwarded to all relevant public officials and government agencies and shall be available for public inspection online at www.bloomington.in.gov/mpo and during regular business hours at the City of Bloomington Planning & Transportation Department, located in the Showers Center City Hall at 401 North Morton Street, Bloomington, Indiana.

PASSED AND ADOPTED by the Policy Committee

By a vote of, upon this 9	th day of November 2018
Jusa Ridge	Patrick Martin

Chair, Policy Committee, BMCMPO

. .

Senior Transportation Planner, BMCMPO Staff

The Bloomington-Monroe County Metropolitan Planning Organization Complete Streets Policy was officially adopted by the BMCMPO Policy Committee on November 9, 2018.

BLOOMINGTON • MONROE COUNTY



City of Bloomington Planning and Transportation Department 401 N Morton Street • Bloomington, Indiana 47404 812-349-3423 • https://bloomington.in.gov/mpo