# **Council Sidewalk Committee 2020 Report**

# **Table of Contents**

- Signature Sheet
- Narrative
- Committee Recommendation Sheet
- Maps for Recommended Projects
- Program Criteria
- Evaluation Sheet (with funded projects identified)
- List of Possible Traffic-Calming Locations
- History of Funding

Note: The Report can be found <u>online</u> once approved by the Committee

# Signatures for 2020 Sidewalk Report (January 24, 2020)

Note: Your signature below indicates approval of the Report pursuant to BMC 2.04.230 Standing committees-Reports (a), which requires that reports be in writing and be signed by a majority of the membership.

Jim Sims, At-Large (Chair

Dave Rollo, District 4

# Report of the 2020 Common Council Sidewalk Committee (January 24, 2020)

#### **Committee Members and Staff**

The members of the 2020 Committee were appointed by the President of the Council and included:

- Jim Sims, At-Large (Chair)
- Chris Sturbaum, District 1
- Dorothy Granger, District 2
- Dave Rollo, District 4

The committee members were assisted by the following persons and departments:

#### **Council Office**

Dan Sherman, Council Administrator/Attorney Stephen Lucas, Deputy Administrator/Deputy Attorney (Facilitator) Quintin Thompson, Assistant Administrator/Legal Research Specialist

#### Office of the City Clerk

Nicole Bolden, City Clerk Sofia McDowell, Chief Deputy Clerk

#### **Planning and Transportation**

Terri Porter, Director, Planning and Transportation Neil Kopper, Interim Engineer Beth Rosenbarger, Planning Services Manager Roy Aten, Senior Project Manager

#### **Utilities**

Jane Fleig, Utilities Engineer

#### **Housing and Neighborhood Development**

Bob Woolford, Program Manager

#### **Parks and Recreation**

Steve Cotter, Natural Resources Manager

#### **Highlight of Recommendations**

The Committee made recommendations to the entire Council on the use of \$324,000 of Alternative Transportation Fund (ATF) monies budgeted for 2020 for sidewalk and traffic-calming/pedestrian improvements projects. It met three times at the end of last year to review the ongoing projects and allocations, discuss program criteria, consider new projects, and make recommendations regarding the allocation of these funds. As in the past, additional funds from various other sources – e.g. P & T (through ATF and other funds), HAND (through CDBG funding), and CBU (City of Bloomington Utilities - for storm water) were necessary for some projects to move forward or be completed.

In brief, the Committee learned about or recommended funding for the following sidewalk and traffic-calming projects:

#### **Sidewalk Projects**

#### • Projects Completed in 2019:

#### Construction

- Sidewalk South Walnut Street from Winston Thomas Treatment Plant to National Guard Armory (West Side);
- o Sidewalk Mitchell Street from Maxwell Lane to Circle Drive (East Side);
- o Sidewalk Moores Pike from S. Sare Road to South Woodruff Lane
- o Pedestrian Crossing Moores Pike and Clarizz Boulevard;
- o Crosswalk Maxwell Street at Mitchell Street

#### • Projects to be Completed in 2020 or later:

#### Construction

- West 14<sup>th</sup> Street from Madison St. to Woodburn Ave. (North Side) (with the Sidewalk Committee contributing at least \$50,000 toward construction with the hope that CDBG funding will be awarded to the project for the remaining construction expenses)
- o Maxwell Street from Miller drive to north of Short Street (West Side)
- Traffic calming West Allen Street from Adams Street to Patterson Drive

#### • New Projects to Begin with 2020 Funds:

#### Sidewalk Design

- o Sidewalk S. Walnut Street from Winslow Road to Ridgeview Drive (East Side)
- o Sidewalk Adams Street from Kirkwood Ave. to Fountain Drive (West Side)

#### Traffic-Calming Projects - 2020:

- o Traffic calming Graham Drive/Broadview Neighborhood (installation of permanent traffic calming devices)
- o Crosswalk/intersection improvements E. Moores Pike/S. Smith Road intersection

#### **Schedule**

The Committee met in the Council Library on:

- Tuesday, November 12, 2019 at noon;
- Monday, November 18, 2019 at noon;
- Tuesday, December 10, 2019 at noon;

#### **Deliberation Materials and Minutes Available Online**

The following outline provides an overview of what the Committee did at those meetings. *Please note that some additional documents regarding those meetings are available in the Council Office and online at https://bloomington.in.gov/boards/sidewalks under Meetings and Documents. These documents include an Initial Council Sidewalk Committee Packet for the Committee's first meeting and Memoranda and Minutes for these meetings.*<sup>1</sup>

<sup>&</sup>lt;sup>1</sup> Short Memoranda are typically posted until replaced by the Minutes. The Minutes are either already posted or will be posted once reviewed by the Committee and approved by the Chair.

#### **Preliminary Matters**

Early on, the Committee:

- Agreed that Cm. Sims should serve as the Chair;
- Acknowledged and thanked the staff in the Office of City Clerk for serving as Secretary for the proceedings; and
- Acknowledged disclosures of conflicts of interest for two staff members (Dan Sherman and Quintin Thompson) who own or reside in homes along sidewalk projects on the Evaluation Sheet.

#### Purpose of Committee and History of Funding

Each year, the Committee makes recommendations on use of a portion of the Alternative Transportation Fund (ATF) monies appropriated for this purpose and, in the course of doing so, works in concert with City staff to identify funding priorities for sidewalk and traffic calming projects in the City. The ATF was established in 1992 with surplus revenues from the Neighborhood Parking Program and was dedicated to "reducing the community's dependence upon the automobile." BMC 15.37.160. Over the years, the ATF has also received annual infusions from other City sources. This year, \$324,000 has been appropriated for use by the Committee, which is an increase of \$6,000 over last year.

The following table provides a rough historical view of funding for Committee projects which is divided into annual Council Sidewalk Budgets, contributions from CBU, and contributions from other sources. Please know that the maintenance of sidewalks is the responsibility of the property owner and that the construction of new sidewalks in the City is mostly done by the owner when property is developed or redeveloped.

#### **Council Sidewalk Committee Projects – Funding Sources**

Year(s)		Sidewalk dget <sup>2</sup>	Estimate of Other Contributions			
	Per Year	Total	Other <sup>3</sup>	CBU <sup>4</sup>		
2007	\$185,000	\$185,000	\$0	~ \$46,174		
2008-2012	\$225,000	\$1,125,000	~\$1,425,000	~\$538,742		
2013	\$275,000	\$275,000	$\sim$ \$1,200,000 <sup>5</sup>	\$0		

<sup>&</sup>lt;sup>2</sup> The amounts in these columns are amounts budgeted at the beginning of the year. They include amounts dedicated for traffic calming (which, up until 2017, were typically under \$25,000 per year), but do not account for reappropriation of unspent reverted funds in subsequent years.

<sup>&</sup>lt;sup>3</sup> The amounts in this column were amounts estimated at the time the Committee Reports were filed and do not account for changes after the actual amount was known. Funding sources include, but are not limited to: Greenways Funds (within the ATF); HAND Community Development Block Grant (CDBG) funds (targeting low-income neighborhoods); Cumulative Capital Development (CCD) fund; bond funds; General Fund appropriations to various departments; Metropolitan Planning Organization (MPO); and INDOT funds (like the former Safe Route to Schools program).

<sup>&</sup>lt;sup>4</sup> Because sidewalk projects, and more particularly curbs, channel water, they are part of the City's stormwater infrastructure. The Committee has, over the years, recognized that the stormwater component of a sidewalk project frequently comprises a significant and sometimes a majority of the project cost. The amounts in this column are either fiscal or in-kind contributions from CBU. They are derived from a detailed accounting provided by Jane Fleig, Utilities Engineer covering the years 2007 to 2015, and from Committee Reports thereafter.

<sup>&</sup>lt;sup>5</sup> The Committee recommended funding the design for a portion of Rockport Road sidewalk project that was part of a much larger road project.

2014-2016	\$300,000	\$900,000	~\$43,000	~\$136,697
2017	\$306,000	\$306,000	~\$239,000	\$0
2018	\$312,000	\$312,000	~\$14,000	\$0
2019	\$318,000	\$318,000	~\$173,500	\$45,000
2020	\$324,000	\$324,000	~\$106,000	\$0
Total		\$3,745,000	~\$3,200,200	~\$766,613

#### **Review of Previous Allocations**

Below is the list of previously-funded projects or phases of projects that were completed in 2019, will be completed in 2020, or will not move forward by the end of 2020.

Recent Previously-Funded Council Sidewalk Projects – Design or Construction 2019/2020										
Project	Total Committee Allocation	Other Funds	Current Phase							
	Completed in 2019									
Walnut Street – Winston	\$76,000	\$68,193.47	Completed							
Thomas Treatment Plant to										
National Guard Armory -										
Sidewalk										
Mitchel Street – Maxwell Lane to	\$204,550.17	\$68,435.90	Completed							
Circle Drive – Sidewalk										
Moores Pike – Sare Road to	\$248,771.08	\$115,430.92	Competed							
Woodruff Lane – Sidewalk										
Moores Pike /Clarizz Blvd. –	\$76,000	\$48,443.47	Completed							
Pedestrian Crossing										
Maxwell Street/Mitchell Street -	\$1,451.52	\$0	Completed							
Crosswalk										
	To be Completed	d in 2020								
W. 14 <sup>th</sup> Street – Madison St to	See 2020 Rec	commendations	Construction							
Woodburn Ave										
Maxwell Street – Miller Dr to	See 2020 Rec	commendations	Construction							
north of Short Street										
West Allen Street – Adams St to	\$17,500	Remaining	Design							
Patterson Dr – Traffic calming		expenses from								
		P&T <sup>6</sup>								

Please note that the Status Report also includes a summary of Complementary Initiatives which includes "projects from the Council Sidewalk Committee's 2020 project prioritization list [that] have a range of design aspects that are currently either being planned, designed, or constructed outside of the Council Sidewalk Committee initiatives" and may offer opportunities for coordination of funding in the future.

Please also note that other sidewalk and pedestrian projects are pursued by the HAND and Parks and Recreation departments.

<sup>&</sup>lt;sup>6</sup> P&T indicated that initial public outreach for this project occurred in June 2019. Staff expected to bid and award the project before the end of 2019 with construction expected in spring 2020. P&T expected to fund design and remainder of construction costs above the Committee's allocation of \$17,500.

#### **Program Criteria for Sidewalk Projects**

For more than 20 years, the Committee has used six core criteria to decide upon the funding of sidewalks. These criteria have been refined over time, but have continued to prioritize the construction (not maintenance) of sidewalks that fill in gaps in the City's sidewalk network that will be used by, and improve the safety of, pedestrians. This year, with the help of Beth Rosenbarger, Planning Services Manager, P & T department, the Committee reviewed its criteria. Here are the criteria and corresponding information in an Evaluation Matrix:

Criteria	Analytics and Information			
1) Safety Considerations	Pedestrian L	evel of Service (PLOS) - gauges		
2) Roadway Classification	the pedestria	an experience based upon traffic		
	volume and	speed, lane width, presence and		
	width of side	ewalk, and presence, type, and		
	width of the	buffer.		
3) Pedestrian Usage	Residential	Walkscore – an online score that		
	Density	gauges pedestrian demand based		
4) Proximity to Destinations	Transit	upon proximity to a mix of		
	routes and	destinations. Score: 0 (car		
	stops	dependent) – 100 (walker's		
	_	paradise)		
5) Linkages	Proximity to existing sidewalks as shown on			
	Sidewalk Inventory (updated intermittently).			
6) Cost and Feasibility	Estimates pr	rovided by Engineering Dept.		

The P & T department prepares an Evaluation Sheet which scores projects based upon objective measures associated with some, but not all, of the criteria. In that regard:

- The Walkscore (which uses an online analytic tool to provide an objective measure for Criteria 3 [Pedestrian Usage] and Criteria 4 [Proximity to Destinations]) was updated for all projects and led to some change in rankings;
- o The Evaluation Sheet does not incorporate objective measures for Criteria 5 (Linkages or, in other words, "connectivity") and Criteria 6 (Feasibility), and therefore, the satisfaction and weighing of that criteria was left to the judgment of Committee members.

The Committee discussed but did not recommend any changes to the criteria this year. Moving forward, P & T staff should consider what additional or different metrics are available and best suited to objectively measure the criteria the Committee values in new projects. Any suggested changes to the analytics should be communicated to the Committee and Council staff.

5

<sup>&</sup>lt;sup>7</sup> The P&T staff have developed the analytics and other objective measures that are seen in the right-hand column of the table following this paragraph.

#### Setting Priorities after Accounting for Shortfalls and Reviewing the Evaluation Sheet

Along with reviewing and addressing funding for ongoing projects, the Committee consulted the Evaluation Sheet (attached) to examine and confirm its existing priorities and identify new ones. The Evaluation Sheet contains ~61 proposed projects<sup>8</sup> including 11 new requests and two ongoing projects (along with a number of projects that will be removed from the list moving forward). During review of the Evaluation Sheet, the Committee amended it to remove two projects from active consideration (*See below*) After receiving guidance from the Committee, P&T provided or confirmed estimates on four sidewalk segments (two new segments) and four traffic calming projects.<sup>9</sup> At the end of its deliberations, the Committee recommended allocations for: completion of two previously funded sidewalk projects; design of two new sidewalk projects; and, installation of two traffic calming projects (one new project and one previously discussed by the Committee).

#### **Changes to the Evaluation Sheet – Removal of Projects**

The Committee made the following changes to the Evaluation Sheet:

- Remove the Brian Park Neighborhood project from the Committee's Prioritization List At its last meeting, the Committee decided to remove the Brian Park neighborhood from the project list. This followed staff's recommendation to remove the project due to the difficult in ranking such a general request and comparing it to other projects. Staff recommended that individuals requesting new segments of sidewalks be specific with locations so that staff and the Committee could better assess and compare requests.
- Remove the E. 3<sup>rd</sup> Street project from the Committee's Prioritization List. At its last meeting, the Committee also decided to remove the E. 3<sup>rd</sup> Street project from the project list. This again followed staff's recommendation to remove the project. Staff noted that the density ranking for the site was high due to zoning, but not due to actual use of the property. Staff also pointed out that new sidewalk would be required with any new development at the site.
- Completed projects 6 other projects (noted in the Initial Packet) were also removed from the prioritization list because they were either built or fully funded. Additionally, during the course of the committee's discussion, staff pointed out that the S. Walnut Street Pike project (a new request for 2020) had already been constructed. It will be removed from the list moving forward.

<sup>8</sup> The Evaluation Sheet lists a total of 54 rankings, but left two projects unscored: one (Bryan Park Neighborhood areas) because of uncertainty on the nature and extent of that request; and the other Short Street because it was added last year after the initial evaluation and not evaluated when the list was reviewed in late 2018.

6

<sup>&</sup>lt;sup>9</sup> The new sidewalk segments included: Walnut Street (from Winslow to Ridgeview) and Adams Street (from Kirkwood to Fountain) (both of which were recommended for funding - see Recommendations further in this Report). The traffic calming projects included: Moores Pike/Smith Road intersection (which is recommended for funding - See Recommendations below), Graham Drive/Broadview Neighborhood (which is recommended for funding - See Recommendations below), Arden Place/High Street intersection (with a conceptual estimate of \$140,000), and 8<sup>th</sup> Street and Rogers intersection (with a conceptual estimate of \$115,000).

#### 11 New Projects Requested

• Eleven new projects were requested by either the public or committee members and added to the prioritization in 2020. One new request (S. Walnut Street Pike) had already been constructed before the Committee first met in November, and will therefore be removed from the prioritization list. The other ten new projects were discussed by the committee during the November 12 and November 18 meetings. (Please see the Council Sidewalk Committee Packet for a description of the requests and the Minutes from the two meetings in November for discussions of the requests.)

#### **Funding Recommendations for 2020**

#### **Previously-Funded Sidewalk Projects**

 Sidewalk Construction – S. Maxwell Street – E. Miller Drive to north of Short Street – West Side – Rank #54

This project was previously suggested to the Committee by Cm. Rollo and addressed a Planned Unit Development for a Co-Housing project at the corner of Short Street and South Maxwell Street. He heard concerns from residents about the additional vehicular traffic that they anticipated with the additional units and the proposed connection of Short Street to Highland Avenue. The Committee had previously allocated \$13,000 toward design of the project. This year the Committee recommends funding the estimated right-of-way and construction costs of \$123,000.

• Sidewalk Construction – 14<sup>th</sup> Street – Madison to Woodburn – North Side - Rank #4

The Committee has previously discussed this highly-ranked (#4) one-block sidewalk project on West 14<sup>th</sup> Street just east of Madison. It would provide a missing link in sidewalks that currently connect with South College to the east and Madison to the west. In 2019, Staff indicated that the project might be a good fit for Community Development Block Grant (CDBG) funding and the Committee had previously allocated \$30,000 to fund design of the project. At the end of 2019, staff submitted a CDBG application for the cost of construction, though CDBG funding decisions will not be known until February 2020. The Committee is recommending an allocation of \$50,000 toward the construction costs of the project in the hope that the remaining construction costs will be paid for with CDBG funding. Total construction costs were estimated at \$156,000. Please see the note below about the Committee's prioritization of projects.

#### New Sidewalk Projects

• Sidewalk Design - S. Walnut Street – Winslow to Ridgeview – East Side - Rank #12 This project was a new request for 2020, submitted by a member of the public. The request pointed out that recent increases in traffic on South Walnut have made it harder for pedestrians to cross the street to the sidewalk that now runs along the west side of the street south of Country Club. The Committee discussed crossing locations for pedestrians along Walnut. Staff also identified this project as worthy of consideration, given the high density. At the suggestion of staff, the Committee agreed to recommend \$32,000 to fund design in 2020. The estimated cost of construction is \$207,000.

<sup>&</sup>lt;sup>10</sup> Over the last decade or more, filling in gaps in the sidewalk on the west side of Walnut was a priority of the Committee.

• Sidewalk Design – Adams Street – Kirkwood to Fountain – West Side – Rank #35

This project was a new request for 2020, and came out of a public meeting held by the Planning and Transportation Department about the Adams Street sidewalk connection between 3<sup>rd</sup> Street and Kirkwood Ave. Staff noted there is no sidewalk on the west side of the street for the section from Kirkwood to 11th Street, with some small portions existing. Given the complexity of constructing a sidewalk near the railroad truck, the Committee limited the scope of the project to the stretch of Adams Street between Kirkwood and Fountain. At the suggestion of staff, the Committee agreed to recommend \$31,000 to fund design in 2020 (with total design costs estimated at \$45,000). The estimated cost of the project is \$49,000 for right-of-way and \$146,000 for construction.

#### **Traffic Calming Projects (New)**

In the last few years, the Committee has been rethinking its approach towards traffic calming projects. This change occurred primarily as the result of seeing allocations for traffic calming projects significantly reduce funding for sidewalk projects. But it was also aided by the experience of staff who are experimenting with the use and installation of traffic calming devices outside of the Neighborhood Traffic Safety Program. In 2017, the Committee developed a list of traffic calming and pedestrian improvement projects to help guide discussion and indicate priorities. After discussing funding for sidewalk projects, the Committee recommended funding for the following traffic calming projects.

- W. Graham Drive/Broadview Neighborhood Traffic calming devices
  This traffic calming project follows from temporary traffic calming devices that were
  funded in 2018 by the Committee. Those temporary devices were deployed to help with
  traffic calming along Graham Drive needed to handle cut-through traffic generated from
  intersection work at Tapp Road and Country Club Drive. This funding would allow the
  temporary devices to be replaced with permanent devices along Graham Drive and other
  locations in the Broadview Neighborhood as needed. After hearing from P&T staff, the
  Committee agreed to allocate \$60,000 toward the purchase and installation of these
  permanent traffic calming devices.
- E. Moores Pike / S. Smith Road Crosswalk/intersection improvements

  This request came forward from Cm. Rollo, who noted that the sidewalk on Moores Pike west of Smith Rd (north side) does not align with the sidewalk east of Smith Rd. (south side). He suggested that a crosswalk with signage, or perhaps a table, would permit safe crossing for pedestrians at that intersection by aligning with the existing sidewalks. After discussing the project with staff, the Committee agreed to allocate \$28,000 (\$8,000 for design, \$20,000 for construction) toward a project to help improve the intersection for pedestrians.

#### **Order of Priorities for Project Funding**

Given the uncertainty in how much, if any, CDBG funding the 14<sup>th</sup> Street project might receive, the Committee also ranked the 6 recommended projects in order of priority (1 being the highest priority project, 6 being the lowest priority project). Within the parameters of the Committee's established Overage Policy, this ranking provides guidance to staff on which projects should be fully funded first. As a reminder, the Committee's Overage Policy allows staff to shift as much as 20% of the estimated project costs from one project to another upon approval of the Chair (after consultation with the Committee). Shifts of more than \$45,000 over the project estimate must be approved by the Committee.

#### **Summary of Actions**

In summary, during the course of its 2020 deliberations, the Committee:

- Agreed that Cm. Sims would serve as Chairperson;
- Acknowledged two disclosures of conflicts of interest from two staff members who own and reside in homes along sidewalk projects on the Committee's Evaluation Sheet;
- Heard a progress report regarding on-going projects;
- Learned of efforts of P & T staff to address traffic calming issues around the community and revised its list of possible traffic-calming locations;
- Reviewed the Evaluation Sheet, removed 7 completed projects, and removed two unfunded projects from active consideration;
- Recommended the allocation of \$324,000 in ATF monies for the completion of two ongoing sidewalk projects, the design of two new sidewalk projects, and the installation of two traffic calming projects (including one crosswalk) *See Funding Recommendations (attached)*.
- Approved minutes for the remaining meetings of the 2019 Committee and authorized the Chair to correct and approve the minutes for the 2020 meetings after Committee and staff had a week to review and comment on them;
- Authorized submittal of a Committee Report to the Council (after signatures have been obtained by a majority of Committee members).

# COUNCIL SIDEWALK COMMITTEE (COMMITTEE) RECOMMENDATIONS FOR 2020 - FUNDS AVAILABLE: \$324,000

- o **Alternative Transportation Fund (ATF)** Use the \$324,000 of Alternative Transportation Funds appropriated in 2020 for sidewalk and traffic-calming initiatives recommended by the Committee.
- Note: The Committee prioritized funding for the projects in order to provide guidance to staff in the event funding shortages prevented completion of all recommendations. See Priority column and attached Narrative for details.
- CBU Assistance with Storm Water Component of Council Sidewalk Committee Projects
   CBU evaluates the stormwater component of projects and, when able, offers some in-kind contributions when these projects align with CBU stormwater priorities.
- Note: Occasionally, in past years, allocations from the previous year remained unspent and the Committee made recommendations about its use should an additional appropriation be proposed. No funds were identified for additional appropriation and, therefore, the shaded column remains empty. Additionally, no CBU in-kind contributions were identified for sidewalk construction projects recommended by the Committee for 2020.

Project	ATF	ATF (Additional Amounts – Should They be Appropriated)	<u>CBU</u>	OTHER FUNDS	<u>Priority</u>
Sidewalk Projects					
Construction of sidewalk: S. Maxwell Street – from E. Miller Dr. to north of E. Short St. (West Side) Estimated Costs Right-of-Way: \$8,000 Construction: \$115,000 Previous expenditures for project Planning and Engineering: \$20,920 (spent since 2018)	\$123,000		\$0	\$0	1
Construction of sidewalk: 14 <sup>th</sup> Street – from Madison St. to Woodburn Ave. (North Side)  Estimated Costs  Right-of-Way: \$0  Construction: \$156,000  Previous expenditures for project	\$50,000		\$0	\$106,000 <sup>1</sup>	2
Planning and Engineering: \$15,110 (spent since 2019)					
Design of sidewalk: S. Walnut Street – from E. Winslow Rd. to E. Ridgeview Dr. (East Side) Estimated Costs Design: \$32,000 Right-of-Way: \$0 Construction: \$207,000	\$32,000		\$0	\$0	5
Design of sidewalk: Adams Street – from W. Kirkwood Ave to Fountain Dr. (West Side) Estimated Costs Design: \$45,000 Right-of-Way: \$49,000 Construction: \$146,000	\$31,000 <sup>2</sup>		\$0	\$0	6
Traffic Calming					
W. Graham Drive/Boardview neighborhood Various permanent Traffic-Calming Devices Estimated Costs: \$60,000	\$60,000		\$0	\$0	3
E. Moores Pike/S. Smith Road intersection Pedestrian crosswalk/intersection improvements Estimated Costs Design: \$8,000 Construction: \$20,000	\$28,000		\$0	\$0	4
2020 ALLOCATION	\$324,000	\$0	\$0	\$106,000	

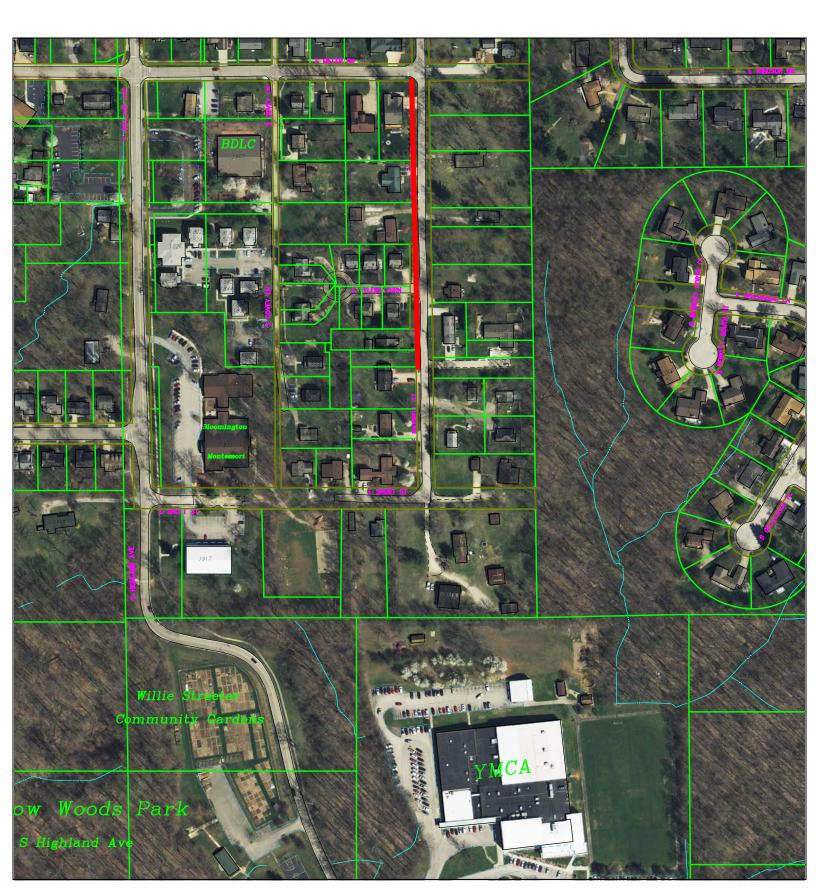
Note: The Committee recognizes that the allocations for each project are estimates and may change. The allocations are intended to establish priorities and keep expenditures within appropriations. According to a motion adopted in 2018, the Committee amended its Overage Policy to give staff latitude to shift as much as 20% of the estimated project costs from one project to another upon approval of the Chair (after consultation with the Committee). Shifts of more than \$45,000 over the project estimate must be approved by the Committee.

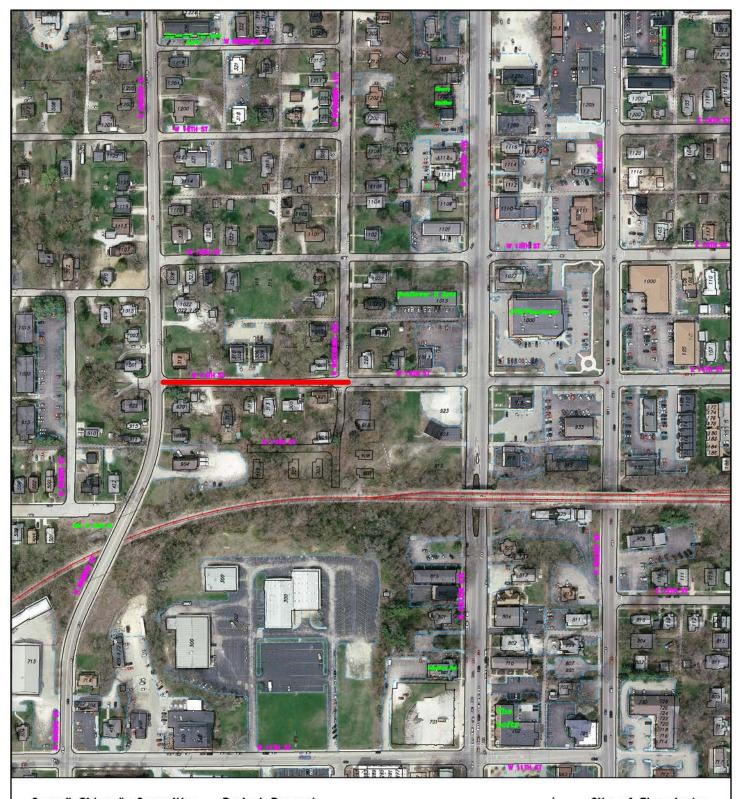
<sup>&</sup>lt;sup>1</sup> HAND staff recognized this project as eligible for CDBG funds and an application for CDBG funding was submitted in 2019 for funding in 2020. The Committee has recommended an allocation of \$50,000 toward the project with the hope that the project will receive at least funding for the remaining \$106,000 in expenses through the CDBG process in 2020. In the event the project does not receive enough CDBG funding to complete the project with the amounts allocated by the Committee and through CDBG, the Committee has authorized staff, consistent with the Committee's Overage Policy, to make up any shortfalls with funding recommended for lower priority projects.

<sup>&</sup>lt;sup>2</sup> Staff indicated that partial funding for design of this project was sufficient to begin design work that would provide value for the project moving forward.

### Council Sidewalk Committee - 2020

S. Maxwell Street from E. Miller Drive to north of E. Short Street (West Side)





Council Sidewalk Committee — Project Request 14th Street from Madison to Woodlawn

For reference only; map information NOT warranted.



Scale: 1" = 250'

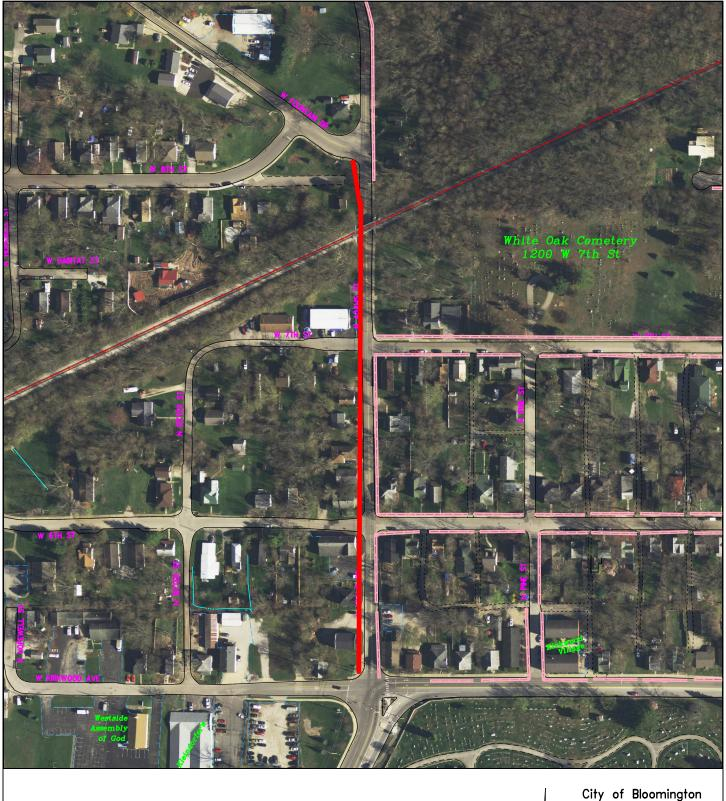


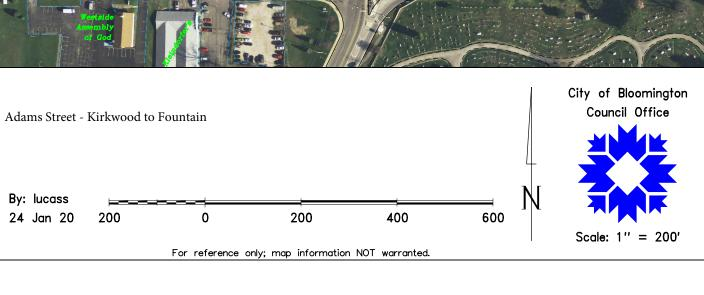
Council Sidewalk Committee Request -- 2020 Sidewalk East Side of South Walnut from E Winslow Rd to E Ridgeview Drive

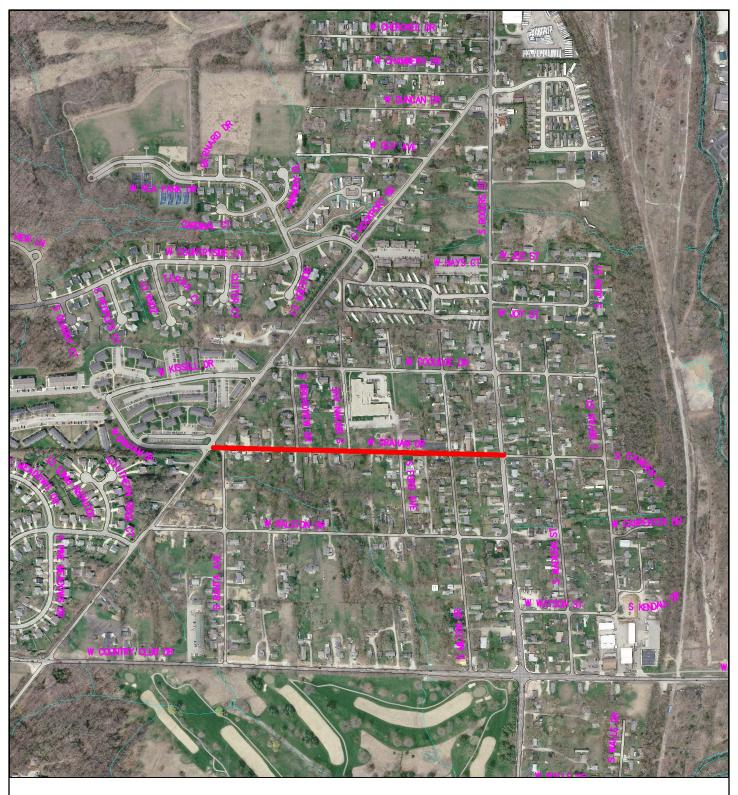
Scale: 1'' = 250'

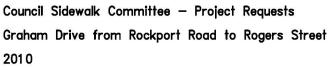
Council Office

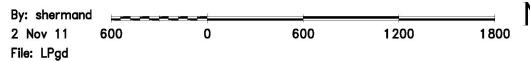
For reference only; map information NOT warranted.










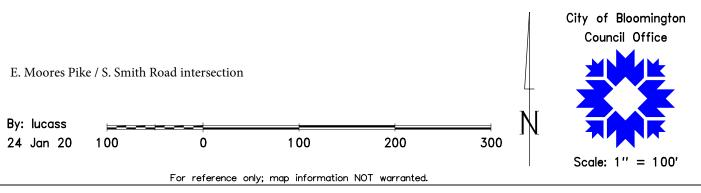


For reference only; map information NOT warranted.



Scale: 1'' = 600'





#### **Council Sidewalk Committee Policies**

### **Criteria for Selecting Sidewalk Projects**

- <u>Safety Considerations</u> -- A particular corridor could be made significantly safer by the addition of a sidewalk.
- Roadway Classification -- The amount of vehicular traffic will increase the likelihood of pedestrian/automobile conflicts, which a sidewalk could prevent. Therefore, arterial and collector streets should be a priority for linkages over residential/subdivision streets.
- <u>Pedestrian Usage</u> -- Cost-effectiveness should be based on existing and projected usage.
- <u>Proximity to Destination Points</u> -- Prioritization of linkages should be based on proximity to destinations such as elementary schools, Indiana University, employment centers, shopping opportunities, parks/playgrounds, etc.
- <u>Linkages</u> -- Projects should entail the construction of new sidewalks that connect with existing pedestrian facilities.
- <u>Costs/Feasibility</u> -- Availability of right-of-way and other construction costs must be evaluated to determine whether linkages are financially feasible.

## **History of Revisions**

These criteria first appeared in a memo entitled the 1995 Linkages Plan – Criteria for Project Selection/Prioritization and have been affirmed and revised over the years.

- On October 16, 2006, the Committee added "Indiana University" as another "destination point" under the fourth criteria (Proximity to Destination Points). At that time, it decided not to explicitly recognize "synergy" as another criteria, because it was already being considered as a factor under the fifth criteria (Costs/Feasibility).
- On January 4, 2008, the Committee added the fifth criteria defining "Linkages."
- On November 12, 2009, the Committee revised "Proximity to Destination Points" to clarify that the list was illustrative and included "employment centers" among other destinations.

## **Other Policies**

Overage Policy

Each year the Committee Report uses estimates submitted by City Engineering to allocate funds between projects. Even with a 10% contingency, these estimates are sometimes far-off the bid for, or actual cost of, the project. The 2018 Committee revised the "overage policy" whereby allocations in excess of 25% of the project estimate must be approved by the current chair in consultation with the Committee and any additional allocation in excess of \$45,000 over the project estimate must be approved by the Committee.

**Council Sidewalk Criteria – Application of Emerging Objective Factors** 

Criteria	Elaboration	Plan Department's Effort to					
1. Safety	A particular corridor could be made significantly safer by the addition of a sidewalk	Pedestrian Level of Se (PLOS)	Pedestrian Level of Service (PLOS)				
2. Roadway Classification	The amount of vehicular traffic will increase the likelihood of pedestrian/automobile conflicts, which a sidewalk could prevent. Therefore, arterial and collector streets should be a priority for linkages over residential/subdivision streets.	This score gauges the pedestrian experience based up width, presence and width of sidewalk, and presence,  1 (High /A) – 5 (Low (where C is "pretty comformation")  Note: Because the absence of a sidewalk is a large fath of these scores fall in the very close range of 3.26 – 4 with off-street facilities.	Walk Score Rank  + Pedestrian Level of Service (PLOS) Rank  + Transit Route Score Rank  + Density Rank  =				
3. Pedestrian Usage	Cost-effectiveness should be based on existing and projected usage.	Density $(0-1,863)$ This score was derived from the maximum densities allowed in the zoning districts located within $1/8^{th}$ mile of the center-point of the sidewalk project (assuming 2 persons per unit [based upon census data] and 1 person per bedroom).	Walk Score  0 (Car-Dependent) – 100 (Walkers' Paradise)  This score gauges pedestrian demand based upon proximity to a	Score  (Lowest Score = Highest Rank)  ***  Note: All the above were weighed equally.			
4. Proximity to Destination Points	Prioritization of linkages should be based on proximity to destinations such as elementary schools, Indiana University, employment centers, shopping opportunities, parks/playgrounds, etc.	Transit $(0-247)$ This score was derived from passenger per hour per route data from Bloomington Transit and averaging techniques to "smooth the data"; then $1/8$ and $1/4$ mile zones were created along the routes with the $1/8$ mile zone weighted at twice the value of the $1/4$ mile zone.	mix of commercial destinations, but doesn't account for demographic factors.				
5. Linkages	Projects should entail the construction of new sidewalks that connect with existing pedestrian facilities.	Sidewalk Inventor					
6. Costs/ Feasibility	Availability of right-of-way and other construction costs must be evaluated to determine whether linkages are financially feasible.	Project Costs were based upon \$25/lineal foot for a monolithic side separated sidewalk (and not based upon more refined terrain, stormwater, right-of-way, and other factors).					

	Street	Year added	2020 Council Sidewalk C  Description	Project Length (approx.)	Walk Score (potential ped usage)	ws Rank	PLOS Score	PLOS Rank	Transit Route Score	Transit Route Rank	Density Score	Density Rank	Rank Sum	Overall Project Rank (2019)*	Overall Project Rank (2020)
	Pete Ellis Dr. (2016) E. 3rd St. (2015)		3rd St. to 10th St. (changed to Range Road project - 2019) 2 vacant Lots E of Park Ridge (removed 2020)	2,750 340	68	7	3.57 4.16	25	270 268	3	1,587 1,552	3	<u>36</u>	3	1
	Indiana Ave. (2016)		NW Corner 3rd St. & Indiana Ave.	268	26 89	43	2.95	2 46	633	1	1,193	5	51 53	4	3
	14th St.		Madison St. to Woodburn Ave.	450	72	4	3.58	24	220	9	769	20	57	4	4
	Union St.		4th St. to 7th St. (removed 2020)	954	65	10	3.84	10	103	30	1,035	8	58	2	5
	19th St. (2011)		Walnut St. to Dunn St.	1,120	65	10	3.48	32	178	13	1,229	4	59	6	6
CS-56	E. 10th St. (2015) S. Walnut Street Pike –		Grandview Dr. to Russell Rd.  E. Winslow Road to entrance of Echo Park Bloomington (built 2019)	2,390 188	38 59	31 17	4.01 3.50	29	268 186	3 12	571 942	24 14	62 72	12 n/a	7
CS-09	Gourley Pk. (2017)		Kinser Pike to Monroe St.	2,900	40	28	3.62	21	126	20	1,083	7	76	9	9
CS-13	Gourley Pk. (2016)		College/Old SR37 to Kinser Pike	1,084	69	6	2.93	47	194	11	930	15	79	13	10
	E Grimes Ln		S. Lincoln Street to alley west of S. Dunn Street (south side)	742	60	16	3.66	18	132	17	412	28	79	n/a	10
	Smith Rd. (2011) S Walnut St		Grandview Dr. to 10th St.(west)  E. Winslow Road to E. Ridgeview Drive (east side)	1,352	31	38	3.63	20	260	6	771	19	83	8	12
	S Overhill Dr		E. 3rd Street to E. 5th Street	1,403 590	57 77	3	3.72 2.26	14 52	111 243	28 7	729 504	21 26	83 88	n/a n/a	12 14
	Jefferson St.		3rd St. to 7th St.	1,375	62	13	3.66	16	97	31	393	29	89	11	15
	Range Road	2019	North/South portion of Range Road north of 10th Street	,											
0 0 . 0	S. Rogers St.		south of Hillside Dr. (removed 2020)	480	35	34	3.97	6	90	34	825	17	91	10	16
	N. Indiana (2015) Miller Dr.		15th St. to 17th St. Huntington Dr. to Olive St.	409 423	64 34	12 35	3.61 3.66	23 16	76 82	40 36	881 1,191	16 6	91 93	16 14	16 18
	Clark St.		3rd St. to 7th St.	1,390	66	8	3.00	39	131	18	360	30	95 95	21	19
CS-15			Union St. to Hillsdale Dr.	1,671	61	14	3.52	28	131	19	298	36	97	15	20
	Moores Pk.		Valley Forge Rd. to High St.	1,060	43	26	4.17	1	107	29	240	43	99	18	21
	8th St. (2017)		Jefferson St. to Hillsdale Dr.	938	61	14	3.16	40	230	8	284	38	100	23	22
	Walnut St. Wylie St. (2013)		Hoosier St. to Force Fitness driveway Lincoln St. to Henderson St.	369 1,150	38 79	31 2	3.74 2.33	13 51	34 121	52 22	986 301	12 35	108 110	17 27	23 24
	Palmer St. (2013)		Wylie St. to 1st St.	529	79	5	1.50	60	146	15	328	32	112	25	25
	W. Allen St. (2018)		Strong Dr. to Adams St.	1,320	27	42	3.89	9	73	41	662	22	114	30	26
	Bryan Ave. (2013)		3rd St. to 7th St.	1,400	58	19	3.34	37	90	35	539	25	116	26	27
	Palmer St. (2019)		Grimes Lane to 1st Street	2,150	66	8	2.99	45	113	26	285	37	116	29	27
	High St. W. 3rd St. (2018)		Covenanter Dr. to 2nd St. Walker St. to ~240 ft. west	2,622 240	36 47	33 22	4.01 3.12	5 41	93 79	33 38	156 597	51 23	122 124	20 32	29 30
	S Fess Ave		Bryan Park to E. Hillside Drive	815	54	21	2.07	57	134	16	350	31	125	n/a	31
	17th St. (2012)		Crescent Street to College Ave.	5,500	2	57	2.46	49	216	10	996	10	126	18	32
	Mitchell St. (2016)		Maxwell Ln. to Atwater Ave.	1,890	34	35	2.91	48	265	5	282	39	127	28	33
	Curry Pike (2017)	_	SR 45 to Beasley Dr.	2,638	39	30	3.92	8	68	43	207	48	129	33	34
	Cory Ln. (2015) Adams St		2nd St. to 3rd. St. W Kirkwood to 11th Street (west side)	2,332 2,338	15 41	50 27	3.61 3.67	22 15	48 63	49 44	987 222	11 46	132 132	34 n/a	35 35
	Allen St. (2015)		Henderson St. to Lincoln St.	1,184	59	17	1.99	58	113	26	302	34	135	31	37
	Fee Ln. (2015)		SR 45/46 to Lot 12 Entrance	1,353	14	52	3.44	34	48	49	5,400	1	136	36	38
	S Stull Ave		Bryan Park to E. Hillside Drive	985	44	25	1.96	59	125	21	314	33	138	n/a	39
	Franklin Dr. (2017)		3rd St. to Fairfield Dr.	148	40	28	2.38	50	49	48	943	13	139	40	40
	Arlington Rd. (2018) Smith Rd. (2011)		Monroe St. to Prow Rd. Hagan St. to Brighton Ave. (west)	5,150 1,817	19 31	48 38	3.49 3.56	30 27	28 118	53 23	1,029 122	9 54	140 142	37 39	41 42
	Walnut St. (2013)		SR 45/46 to 500 ft N of Fritz Dr	2,300	26	43	3.65	19	18	55	481	27	144	35	43
CS-58	S Park Ave		Bryan Park to E. Hillside Drive	1,287	46	24	2.08	56	116	25	281	40	145	n/a	44
	Nancy St.		Hillside Dr. to Mark St.	878	28	40	3.48	31	94	32	235	44	147	37	45
	E. Morningside Drive		N. Smith Road to E. 3rd Street	2,690	47	22	2.11	55	118	23	218	47	147	n/a	45
	Winslow Rd. (2017) Oakdale Dr. (2018)		High Street to Xavier Ct.  Oakdale Sq. to Bloomfield Rd.	1,524 1,350	15 7	50 56	3.95 3.04	7 42	69 80	42 37	152 792	52 18	151 153	43 45	47 48
	E Sheffield Dr		N. Plymouth Road to N. Park Ridge Road	693	22	46	2.22	53	162	14	134	53	166	n/a	49
CS-47	Dunn St.	2001	SR 45/46 to Tamarack Tr.	2,044	19	48	3.83	11	7	56	74	57	172	47	50
	Woodlawn Avenue (2017)		Weatherstone Ln. to Maxwell Ln.	1,328	33	37	3.56	26	21	54	86	55	172	48	50
	Rhorer Rd.		Walnut St. to Sare Rd.	4,775	11	55 45	4.06	3	0	57	69	58	173	40	52
	S. Highland (2015) E. Wimbleton Ln. (2018)		Winslow Park Parking to Sidewalk High St. to Montclair Ave.	755 1,040	23 22	45 46	3.45 3.03	33 43	55 79	47 38	158 164	50 49	175 176	48 50	53 54
	S. Maxwell St		E. Miller Dr to E. Short Street	1,040	28	40	3.03	43	45	51	246	49	176	n/a	54
CS-44	Graham Dr. (2011)		Rockport Rd. to Rogers St.	1,815	14	52	3.34	36	58	46	234	45	179	44	56
	Kinser Pk.		north of Acuff Rd.	1,595	1	59	3.83	11	0	57	40	60	187	51	57
	E Elliston Dr		S. Bainbridge Drive to Sherwood Oaks Park	1,695	14	52	2.14	54	63	44	248	41	191	n/a	58
	N. Dunn St. (2015) Ramble Rd.		Tamarack Trail to Lakewood Dr. Ramble Rd. to Dunn St.	3,602 875	2	57 59	3.41 3.26	35 38	0	57 57	64 86	59 55	208 209	54 52	59 60
	Bryan Park NBHD (2018)		any street w/o sidewalks (removed 2020)	n/a	'	0.5	n/a	n/a	n/a	J1	n/a	JJ	203	JZ	00

Tan rows indicate new proposals in 2020. Green rows indicate on-going funded projects. Red rows were seen the Index (which follows this sheet in the materials) for a list of recently completed projects as well as recently removed proposals.

# List of Traffic-Calming and Pedestrian Facility Concerns and Locations

(Updated January 24, 2020)

## Funded in 2019

- Maxwell Lane / S. Mitchel Street (pedestrian crossing)<sup>1</sup>
- W. Allen Street from Patterson Drive to Adams Street (various traffic-calming devices)<sup>2</sup>

# Ongoing List of Proposed Traffic Calming and Pedestrian Facility Projects (*Initiated April 2017*)

New proposed projects (Updated October 2019)

- Arden Drive and High Street (identified by Rollo October 2019)
- Smith Road and Moores Pike (*identified by Rollo October 2019*) (recommended for funding)

## **Street Crossings**

- Kinser and Gourley Pike (bus stop)
- Kinser and Colonial Crest Apartments (bus stop)
- The Stands Drive and Rogers Road
- S. College Mall Road / Covenanter Drive (added May 2018)

<sup>&</sup>lt;sup>1</sup> The Committee allocated \$2,300 for this crosswalk in 2019

<sup>&</sup>lt;sup>2</sup> The Committee allocated \$17,500 and P&T contributed another \$17,500 for 2019.

## Other Traffic-Calming

- E. Allendale Lane (identified by P&T staff December 2018)
- N. Cascade Drive (identified by P&T staff December 2018)
- Countryside Lane Adams Hill Circle intersections and perhaps points east
- First Street Lincoln to Henderson
- Graham Drive from Rogers to Rockport Road/Broadview Neighborhood (discussed by the Committee in May 2018, and Nov/Dec 2019) (recommended for funding)
- S. Madison Street (identified by P&T staff December 2018)
- S. Maxwell Street (identified by P&T staff December 2018)
- Park Lane
- S. Olcott Boulevard (identified by P&T staff December 2018)
- Sheridan/Southdowns S. Woodlawn to Jordan
- Twelfth Street and Lincoln Street

A HISTORY OF COUNCIL SIDEWALK COMMITTEE FUNDS, 2002-2020									
2020									
Site	Estimate	Recommendation	Possible Additional Appropriation	Comments					
Sidewalk - S. Maxwell Street - from E. Miller Dr. to north of Short Street (West Side)	\$123,000.00	\$123,000.00		This project received \$13,000 in design funding in 2018. At that time, a Planned Unit Development for a co-housing project in the area raised concerns about increased vehicular traffic. The Committee believed a sidewalk on the west side of Maxwell Street might help mitigate any adverse impacts. The cost estimate for the sidewalk totaled \$123,000 (\$8,000 for right of way services and acquisition and \$115,000 for construction).					
Sidewalk - 14th Street - from Madison to Woodburn (North Side)	\$156,000.00	\$50,000.00	\$106,000.00	This one-block sidewalk project is ranked #4 on the Committee's Evaluation Sheet. It would provide a missing link in sidewalks which currently connect with South College to the east and North Madison on the west. HAND staff indicated that the project might be a good fit for Community Development Block Grant (CDBG) funding, and an application for funding was submitted in 2019. Awarded funding from CDBG will not be known until Feb 2020. It was the Committee's hope that the project would received at least partial funding from CDBG that would allow the project to move forward with an allocation of \$50,000 from the Sidewalk Committee (with a total estimated construction cost of \$156,000).					
Sidewalk - Walnut Street - from Winslow to Ridgeview (East Side)	\$239,000.00	\$32,000.00		This sidewalk request was new to the Committee in 2020. A resident submitted a request for a sidewalk along the east side of the street, given the difficulty in crossing a busy road to get to the sidewalk on the west side of the street. Staff also identified this project as worthy of consideration for funding. The project was estimated to cost approximately \$239,000 (Design: \$32,000, Right-of-way: \$0; Construction: \$207,000).					
Sidewalk - Adams Street - from Kirkwood to Fountain (West Side)	\$240,000.00	\$31,000.00		This sidewalk request was also new to the Committee in 2020. Staff identified this project as one they would prioritize, though staff also cautioned the committee against expanding the scope of the project farther north, which could complicate the project given the nearby railroad crossing. The project was estimated to cost approximately \$240,000 (Design: \$45,000; Right-of-way: \$49,000; and Construction: \$146,000). The Committee's recommendation of \$31,000 was meant to provide staff with enough funding to begin design work on the project.					
Traffic Calming -Graham Drive/Broadview Neighborhood	\$60,000.00	\$60,000.00		This allocation follows from previous committee allocations for temporary traffic-calming devices used in the Broadview Neighborhood. Assuming nearby residents support installation of permanent traffic calming devices, this allocation provides funding to install such devices.					
Traffic Calming/Pedestrian Crosswalk improvements - Intersection of E. Moores Pike/Smith Road	\$28,000.00	\$28,000.00		This intersection was brought to the Committee's attention by Committee member Rollo, who pointed out that the sidewalk on Moores Pike west of Smith Rd (north side) does not align with the sidewalk east of Smith Rd. (south side). He suggested a crosswalk with signage or other improvements to permit safe crossing for pedestrians to cross at that intersection to continue on the existing sidewalks. This allocation is intended to accomplish this purpose. Staff estimated that design for the project would cost \$8,000 and construction would cost \$20,000.					
Total	\$846,000.00	\$324,000.00		The Committee should learn the CDBG funding allocations in February 2020. The Committee also indicated its order of priorities for the 2020 projects to provide guidance to staff in the event CDBG funding comes back lower than needed to complete the 14th Street project.					

			2019	
Site	Estimate	Recommendation	Possible Additional Appropriation	Comments
Sidewalk - 14th Street - from Madison to Woodburn (North Side)	\$186,000.00	\$30,000.00	\$156,000.00	This one-block sidewalk project is ranked #4 on the Committee's Evaluation Sheet. It would provide a missing link in sidewalks which currently connect with South College to the east and North Madison on the west. Staff noted that there would be stormwater issues on the north and an impact on parking and properties on the south. HAND staff indicated that the project might be a good fit for Community Development Block Grant (CDBG) funding. At suggestion of staff, the Committee agreed to recommend \$30,000 to fund design this year, with the prospect of CDBG funding construction in 2020. The estimated cost of construction is \$156,000.
Sidewalk - Moores Pike - from College Mall Road to Woodruff (South Side)	\$136,880.00	\$195,000.00	\$0.00	Moores Pike east of College Mall Road is a busy road with neighborhoods to the south without a sidewalk to the intersection with College Mall Road. In 2009, the Committee funded a sidewalk from Andrews Circle to an existing sidewalk to the east, but was stymied by the estimated cost for widening the roadway at its approach to the intersection. In 2017, the Committee requested new estimates which, with use of the existing roadway, brought down the costs. After allocating \$41,880 for design in 2016, the Committee allocated \$195,000 in 2019 for construction.
Sidewalk - Mitchell Street – from Maxwell Lane to Circle Drive (East Side)	\$285,503.00	\$73,200.00	\$45,000.00	The bids for construction of this project were higher than expected (see 2018) and the Committee recommended allocation of an additional \$73,200 (over the \$136,808 previously allocated for this project) toward this project in 2019, with P & T funding the shortfalls in the other projects. It is anticipated that construction will be completed in 2019. Note that CBU has agreed to contribute \$45,000 toward the stormwater component of this project. Based upon work done so far, the phases/components of the project, have or will cost as follows: Design (\$35,828), Right-of-Way (\$0), Sidewalk Construction (\$249,675), and stormwater improvements (\$45,000 – via CBU).
Traffic Calming - W. Allen Street - from Patterson Drive to Adams Street	\$35,000.00	\$17,500.00	\$17,500.00	This segment of W. Allen came forward as a request for a sidewalk in 2018. P&T staff studied the area and observed high speeds, poor visibility in certain areas, and transit stops. The traffic calming should make crossing the street safer for transit users and would likely take the form of speed humps. Staff assured the Committee that public outreach would be part of this project. After hearing from P&T staff, the Committee agreed to allocate \$17,500 to join the \$17,500 to be contributed by P & T.
Crosswalk - Intersection of S. Mitchell Street and E. Maxwell Lane	\$2,300.00	\$2,300.00	\$0.00	In the past, and in conjunction with its discussion of pedestrian facilities on S. Mitchell Street south of E. Maxwell Lane, the Committee has explored the installation of a crosswalk at this intersection. The rise of the hill and intersection with Jordan Avenue and Maxwell Lane to the west create potential vehicular/pedestrian conflicts at this intersection. For this reason, the Committee allocated \$2,300 for a crosswalk at this location.
Total	\$931,186.00	\$318,000.00	\$173,500.00	

			2018	
Site	Estimate	Recommendation	Possible Additional Appropriation	Comments
Moores Pike and Clarizz Boulevard - Pedestrian Crossing	\$95,000.00	\$81,000.00		In 2016, when discussing the request for sidewalk on the south side of Moores Pike at the intersection of College Mall Road, the Committee also looked further east to Clarizz Boulevard and beyond, where there are sidewalks on the north but none on the south. The Committee thought a pedestrian crossing at Clarizz Boulevard would provide some connectivity, but the costs would only be known after an evaluation of what might be done at that intersection. That evaluation was completed in 2017 and proposed the removal of a left-turn lane for eastbound traffic and a possible rectangular rapid flashing beacon, if needed, after experience with usage of the crossing. Costs for the project are expected to include: Evaluation (\$10,710), Engineering (\$20,000), Possible Temporary Right-of-Way (\$ unknown), and Construction (\$75,000). After learning that P & T would contribute up to \$14,000 toward the project, the Committee recommended funding \$81,000 of the \$95,000 needed to complete the project this year.
Walnut Street - Winston/Thomas to National Guard Armory - Sidewalk (West Side)	\$63,000.00	\$63,000.00		In 2003, the Committee began funding missing sidewalks on the west side of South Walnut between Country Club and Rhorer roads, where commercial centers with grocery stores are located at each intersection. It started on the north end, progressed as far as Pinewood, and the Committee has continued to discuss filling in the gaps to the south. In 2016, the Committee reviewed those gaps in sidewalks and sought an estimate for this segment. Total cost of the project would be about \$95,750 – Design (\$32,750), Right-of-Way (\$0) and, Construction (\$63,000). The Committee recommended funding construction this year (\$63,000).
Mitchell Street - Maxwell Lane to Circle Drive - Sidewalk (East Side)	\$198,000.00	\$153,000.00		This sidewalk would serve pedestrians who, due to previous Committee recommendations, have sidewalks on the south at Circle Drive and sidewalks on the north along Maxwell Lane. In 2012, with a modest investment of ~\$1,100, the Committee was able to fund lane-markings for that block (after the Council restricted parking on the east side of the street). In 2016, the Committee recommended funding the design for this project which will be completed in 2018. Based upon work done so far, the phases/components of the project, have or will cost as follows: Design (\$27,250), Right-of-Way (\$0), Sidewalk Construction (\$153,000), and Storm Water Improvements (\$45,000). After learning that CBU would be willing to pay for the storm water improvements, the Committee recommended funding \$153,000 for construction of the sidewalk.

Maxwell Street- Miller Drive to Short Street (West Side)	To be Determined	\$13,000.00		This project was suggested to the Committee by Cm. Rollo after the other new requests had been compiled and ordered on the Evaluation Sheet. It addressed a Planned Unit Development for a Co-Housing project at the corner of Short Street and South Maxwell Street. He heard concerns from residents about the additional vehicular traffic that they anticipate with the additional units and the proposed connection of Short Street to Highland Avenue. A sidewalk along the west side of South Maxwell from Miller Drive would help mitigate the problem. The Committee discussed whether splitting the project into a northern portion to be paid by the City and a southern portion to be paid by the developer might bring about these changes quickly and at a lower cost to the City. To start the process, the Committee recommended allocating \$13,000 toward design of the northern portion of this sidewalk.
Traffic-Calming	\$50,000.00	\$2,000.00		Rather than fund a particular traffic-calming project, the Committee recommended funding \$2,000 toward the acquisition of temporary traffic-calming (speed slowing) devices.
Total	\$406,000.00	\$312,000.00		
			2017	
Site	Estimate	Recommendation	Possible Additional Appropriation	Comments
E. 10th from Smith Road to Deckard /Tamarron Drive (South Side) - Sidewalk, Pedestrian Crossing, and Other Safety Improvements	\$274,650.00	\$58,000.00		In 2016, after previous interest and investment in the proximate area, the Committee recommended allocating \$50,000 for the design of the sidewalk from Smith Road to the Deckard / Tamarron Drive intersection and a crossing of 10th at that intersection. The design, which cost \$24,460, entailed a meeting with residents and others, and led to a proposal that includes a 10' wide sidewalk from Deckard to Tamarron and a crossing at Tamarron. The crossing should include a median island, school zone, pedestrian hybrid beacon, pavement markings, and advance signage. In 2017, the Committee recommends funding \$58,000 and staff is proposing to add another \$177,000 from other City funds. In addition, staff is working with MCCSC for contributions toward a school zone beacon (~\$15,000) and with INDOT for contributions towards a pedestrian HAWK signal (\$131,000). The City should complete its portion of this project in the summer or fall of 2017 and INDOT should complete its HAWK signal in the summer of 2018.
Rockport Road from Graham Drive to south of West Pinehurst Drive (West Side) - Sidewalk	\$224,460.00	\$200,000.00		Last year, the Committee recommended allocating \$22,000 for the design of this sidewalk project along Rockport Road. Once this sidewalk and sidewalks associated with the intersection improvement at Rockport Road and Tapp Road are completed, the entire boundary of the triangular Broadview Neighborhood will have had pedestrian facilities installed since its phased annexation spanning the late 1990's and early 2000s. This year, the Committee recommends funding \$200,000 for the construction of the second-to-last leg of this long-term pedestrian plan.

Sare Road at Buttonwood Lane and at Spicewood Lane -Traffic calming / Pedestrian Crossing	\$95,000.00	\$48,000.00		This pair of crossings was proposed by Cm. Rollo and was supported by a representative of the Spicewood neighborhood, who addressed the Committee. The crossings would complement a multiuse path from the Renwick development to Buttonwood Drive that the City has proposed for Metropolitan Planning Organization (MPO) funding. Together, these projects would provide a bicycle and pedestrian connection to similar facilities both north and south of this section of Sare Road.  The Committee recommends allocation of \$48,000 for these crossings and P & T staff offered an additional \$47,000 needed to design and install these projects.  The high cost for this pair of crossings and the discussion of other possible traffic-calming projects led the Committee to adopt a motion to separate consideration of traffic-calming from sidewalk projects in the future.
Total	\$594,110.00	\$306,000.00		
			2016	
Site	Estimate	Recommendation	Possible Additional Appropriation	Comments
SR 45/46 Bypass and Tunnel to 7th Street (West Side) - Sidewalk	\$65,000.00	\$20,000.00		This project would connect the sidepath on the west side of the SR 45/46 Bypass and the bicycle/pedestrian tunnel at this site with 7th Street and, thereby, to the neighborhoods to the south and west. It would include installing a ramp from the Bypass to the tunnel and stairs to 7th Street. The cost has grown as the project moved from an in-house to a contracted one. Design was paid for previously. A contingent allocation last year was left unspent because other funds were not available. This year the P & T department has made \$35,000 available and the Sidewalk Committee recommends allocating the remaining \$20,000 to complete this project in 2016.
E. 10th from Smith Road to Tamarron Drive (South Side) - Sidewalk, Pedestrian Crossing, and Other Safety Improvements	\$249,000.00	\$50,000.00		In 2003 and 2004, the Committee funded a sidewalk east of Grandview to connect with existing sidewalks toward town. Over the years, various requests for pedestrian infrastructure from Grandview Drive to Russell Road have been made. The reasons for funding this project include the need to help children walk safety from neighborhoods south of East 10 <sup>th</sup> to University Elementary School and possibly help MCCSC reduce transportation costs associated with bussing the children to and from school. Staff has been in contact with Indiana Department of Transportation (INDOT), which has jurisdiction over this portion of the corridor, about use of the right-of-way and other cooperation with this project. The Committee recommends funding \$50,000 for design which would include a crossing of East 10 <sup>th</sup> . An additional \$12,000 would be needed for right-of-way and \$187,000 for construction to complete this project.

Morningside Drive from Sheffield Drive to Park Ridge Road - Sidewalk	\$110,000.00	\$110,000.00	This project would extend a Committee sidewalk project on Morningside Drive which ended at Sheffield to sidewalks and park on Park Ridge Road. The curve in Morningside raised safety issues for pedestrians who now walk in the road and may entail some storm water infrastructure. The Committee recommended funding design (\$15,000), right-of-way (\$4,000), and construction (\$110,000) this year (or bid this year for construction next year).
Moores Pike from College Mall Road to Woodruff Lane (South Side) - Sidewalk	\$135,000.00	\$24,000.00	Moores Pike east of College Mall Road is a busy road with neighborhoods to the south without a sidewalk to the intersection with College Mall Road. In 2009, the Committee funded a sidewalk from Andrews Circle to an existing sidewalk to the east, but was stymied by the estimated cost for widening the roadway for a sidewalk to the intersection with College Mall. This year, the Committee requested new estimates which, with use of the existing roadway, brought down the costs to \$135,000 - \$24,000 for design and \$111,000 for construction. The Committee recommended funding design this year.
Union Street from 4th to 7th Street (East Side) - Sidewalk	\$189,000.00	\$32,000.00	This project was first requested in 2008. Union can be busy street, at times. There is a sidewalk on the west side from 3rd to 10th and on the east side from 3rd to 4th and from about a half block north of 7th to 10th. Over the years, the Committee has heard that pedestrian walk in the street on the east side. Total cost of this project would be \$189,000 with \$32,000 for design, \$34,000 for acquisition of right-of-way (which may be reduced by owner(s) willing to dontate the land), and \$123,000 for construction. The Committee recommended allocation funds for design (\$32,000).
South Walnut Street from Winston Thomas to National Guard Armory (West Side) - Sidewalk	\$87,000.00	\$13,000.00	In 2003, the Committee began funding missing sidewalks on the west side of South Walnut between Country Club and Rhorer roads. It started on the north end and progressed as far as Pinewood, and the Committee has continued to discuss filling in the gaps to the south. This year, the Committee reviewed the missing sidewalk segments and sought an estimate for the Winston Thomas to National Guard Armory piece. Total cost of the project would be about \$123,000 – design (\$12,000), right-of-way (\$1,000) and construction (\$74,000). The Committee recommended funding design and right-of-way this year (\$13,000).
Mitchell Street from Maxwell Lane to Circle Drive (East Side) - Sidewalk	\$112,000.00	\$22,000.00	This sidewalk would serve pedestrians who, due to previous Committee recommendations, have sidewalks on the south at Circle Drive and sidewalks on the north along Maxwell Lane. In 2012, with a modest investment of \$1,100, the Committee was able to fund lane-markings for that block (after the Council restricted parking on the east side of the street). This year the Committee sought estimates for a sidewalk which totaled \$112,000 and recommended funding design (\$22,000). The remainder of the costs would be for construction (\$90,000) (with no funds needed for right-of-way).
Rockport Road from Graham Drive to south of West Pinehurst Drive (West Side) - Side Walk	\$137,000.00	\$22,000.00	For well over a decade, the City has invested in pedestrian infrastructure surrounding the triangular-shaped Broadview area. A ~\$1.2 million road & sidewalk project along Rockport Road near Countryside Lane was completed in 2015 (with a ~\$25,000 investment from the Committee for some preliminary costs). No sidewalks are in place on the west side of the street from Graham Drive to the intersection at Tapp Road. An intersection improvement at Tapp Road, primarily funded through the MPO (with federal money), will bring sidewalks to just south of West Pinehurst. The Committee sought an estimate for the missing segment north to Graham Drive and recommended funding for design. Total costs add up to \$137,000 and include \$22,000 for design, \$29,000 for right-of-way, and \$86,000 for construction.

T - (C	<b>Ι</b> ΦΕ 000 00	Inc. 000.00	I	TI - O ''
Traffic calming	\$5,000.00	\$5,000.00		The Committee recommend an allocation of \$5,000 for some possible as yet unidentified traffic-calming projects.
Moores Pike at Clarizz Boulevard (Pedestrian Crossing)	?	*( \$2000)	\$6,000.00	When discussing the south side of Moores Pike at the intersection of College Mall Road, the Committee also looked further east to Clarizz Boulevard and beyond, where there are sidewalks on the north but none on the south. The Committee thought a pedestrian crossing at Clarizz Boulevard would provide some connectivity, but the costs would only be known after an investment in design (\$8,000). Given other priorities this year, the Committee recommended funding this project if funds reverted in 2015 could be reappropriated. In that event, the allocation would include \$2,000 from 2016 and \$6,000 for 2015.
College Avenue from 10th to 17th - Road Repaving and Curb and Sidewalk Replacement Project	?		\$12,885.00	In the event of an additional appropriation of unspent funds reverted to the ATF at the end of 2015, the Committee responded to a request from Public Works to help with this road repaying and curb and sidewalk replacement project.
TOTAL	\$1,089,000.00	\$298,000 *	\$18,885.00	Note: Another \$2,000 would be added to the \$298,000 to bring the total to the full budged amount of \$300,000 if an additional appropriation of unspent funds in 2015 (see column to the left) was approved an allowed, in part, monies for the Moores Pike /Clarizz pedestrian crossing.

			2015	
Site	Estimate	Recommendation	Additional Appropriation	Comments
Kinser Pike - 17th Street north to Apartments (East Side)	\$198,821.00	\$143,851.00		This highest ranking project has been on the list for over a decade due, in large part, to the cost of the right-of-way (which was estimated, at times, at over half of the total project cost. After obtaining estimates for both sides of the street, the Committee chose the east side, which was less expensive and more likely to be used. This recommendation follows expenditures for design and appraisals in 2014 and commits funds necessary to complete this project in 2015.
West 17th Street Four Parcels West of Maple to	\$600,000.00	\$70,000.00		* Installation of sidewalks on West 17th Street has been a high priority for the City. Given
Sheffield - Morningside Drive to Providence (West Side)	\$83,000.00	\$75,000.00		This project would complete missing sidewalk segments along Sheffield that would connect with existing sidewalks along Plymouth on the north and recently-completed Council Sidewalk Committee projects on the south along Morningside Drive. Speed of cars descending the curve to Morningside, in part, made this a priority for the Committee. The design was done last year by contract at a cost of \$8,010. The allocation this year will pay for acquisition of temporary right-of-way (\$20,000) and construction (\$55,000) and, if all goes well, should complete the project this year.
Traffic-Calming (Crosswalk at Maxwell and Mitchell Street)	\$5,000.00	\$5,000.00		The Committee initially set aside \$15,000 for a few possible traffic calming projects this year. These included a component of an old project by Fairview School, a crosswalk at Maxwell Lane and Mitchell Street, and traffic calming along Morningside Drive. Given other higher priorities and the likelihood of expenditures in 2015, the Committee allocated \$5,000 toward the crosswalk at Maxwell Lane and Mitchell Street.
SR 45/46 Bypass and Tunnel to 7th Street (West Side)	\$65,000.00	\$6,149.00	\$43,001.00	This project would connect the side path on the west side of the SR 45/46 Bypass and the bicycle/pedestrian tunnel at this site with 7th Street and, thereby, to the neighborhoods to the south and west. It would include installing a ramp from the Bypass to the tunnel and stairs to 7th Street, and may include landscaping provided through CDBG funds. The cost has grown as the project moved from an in-house to a contracted one. Given other higher priorities, the allocations included about \$6,150 from the \$300,000 ATF Budget and an estimated \$43,000 in inspect 2014 funds that might be additionally appropriated for this purpose. In effort to complete this project, the Committee also requested the Administration explore use of other funds to complete this project. That could include paying for traffic calming and allowing that money to go towards this project.
Total	\$951,821.00	\$300,000.00	\$43,001.00	* An additional appropriation may come forward to make unspent 2014 funds available for use in 2015. The amount is an estimate and may change.

	2014					
Site	Estimate	Recommendation	Other Funds	Comments		
Kinser Pike - 17th Street north to Apartments (East Side)	\$228,412.80	\$38,068.80		This highest ranking project has been on the list for over a decade due, in large part, to the cost of the right-of-way (which amounts to over half of the total project cost of \$228,412). After obtaining estimates for both sides of the street, the Committee chose the east side, which was less expensive and more-likely-to-be-used. This recommendation commits \$38,068.80 toward the design of this project in 2014 with construction considered a high priority in 2015.		
West 17th Street Maple to Madison (South Side)	\$276,361.80	\$58,810.30	*	Installation of sidewalks on West 17th Street has been a high priority for the City and will see progress to the east and west of this project in the near future. This year, the Committee learned it would cost \$276,361.80 for this project, which would include about 650 feet of sidewalk (with some sidewalk already in place), some steps here and there, and some storm water component (estimated at about \$59,000) that might be covered by City Utilities. The recommendation this year is to allot \$46,060.30 toward the design and \$12,750 toward appraisal work for this project and make construction a high priority next year. *CBU will explore in-kind contributions toward the storm water component of this project.		
SR 45/46 Bypass and Tunnel to 7th Street (West Side)	\$20,000.00	\$20,000.00		This project would connect the side path on the west side of the SR 45/46 Bypass and the bicycle/pedestrian tunnel at this site with 7th Street and, thereby, to the neighborhoods to the south and west. It would include installing a ramp from the Bypass and stairs from the tunnel. The cost is estimated at \$20,000 and the stairs would have a "cheek wall" for bicyclists to use for their bikes after dismounting them. The Committee thought this may have the added benefit of encouraging more bicycle and pedestrian traffic between the neighborhoods to the east and the campus to the west.		
Leonard Springs 300 feet South of Walmart Entrance to Tapp Road	Unknown	\$15,000.00	Unknown	Last year the Committee recommended contributing as much as \$15,000 to this Monroe County project over two years if it was going forward. The logic for contributing is two-fold: first, the roadway is owned by the City (but the adjacent land is within the County) and second, there are some pockets within the City to the south with residents that would use the sidewalk. The project would be about 1,200 feet long and cross 10 parcels of land. It is conditioned on adequate assurances that the project will go forward and the contribution will be spend in 2014.		
Sheffield - Morningside Drive to Providence (West Side)	\$63,414.45	\$55,143.00		This project would complete missing sidewalk segments along Sheffield that would connect with existing sidewalks along Plymouth on the north and recently-completed Council Sidewalk Committee projects on the south along Morningside Drive. Speed of cars descending the curve to Morningside, in part, made this a priority for the Committee. The Engineering Department will design the project which reduced the outlay by \$8,271.45.		
Maxwell Lane Jordan Avenue to Sheridan (North Side)	\$96,279.38	\$96,279.38		This follows on the project in 2013 that brought a sidewalk to the north side of Maxwell from the bottom of the hill at Highland to mid-way up the hill at Jordan. It will continue the project over the crest of the hill to Sheridan. Once this block is done - with the help of previous Committee-recommended projects - there will be a continuous run of sidewalks all the way from High Street on the east to Henderson on the west. Funds for the design of this project were provided in 2006.		
Traffic-Calming (Unspecified)		\$15,000.00		The Committee set aside \$15,000 for unspecified traffic-calming projects in the event one is ready for installation this year.  Note: This history reflects Annual Committee Reports and not Interim Reports. An Interim		
Total	\$621,053.98	\$298,301.48	*	Report was approved for both 2013 and 2014 that reallocated these funds.		

	2013					
Site	Estimate	Recommendation	Other Funds	Comments		
West 17th Street Madison Street to College Avenue (South Side)	\$268,199.00	\$147,351.16		Following an investment in the design of this project in 2011 and an offer from City of Bloomington Utilities to cover the storm water costs associated with it, the Committee recommended funding construction of a sidewalk in 2013. The offer from CBU reduced the allocation for this project from \$268,111 to \$161,000, but with the understanding that some of the estimated \$8,500 in remaining funds for the year might be needed to cover any overage. Note that, on December 18, 2013, the Council amended the recommendations to reflect the lower than expected bid for this project.		
Maxwell Lane Highland Avenue to Jordan Avenue (North Side)	\$87,000.00	\$95,543.62		This is one block of a two-block project that would be constructed on the north side of the street from the bottom of a hill (at Highland) to the other side of the crest at Sheridan. Once these two blocks are complete - with the help of previous Committee-recommended projects - there will be a continuous run of sidewalks all the way from High Street on the east to Henderson on the west. Funds for the design of this project were provided in 2006. Note that, on December 18, 2013, the Council amended the recommendations to reflect an increase in cost of the project from \$87,000 to \$95,543.62, due to the removal of rock.		
Moores Pike and Olcott Boulevard Pedestrian Crossing	\$18,500.00	\$7,959.90		This is a pedestrian crossing with a raised island and lane markings to narrow the roadway. It follows a denial of a stop sign request at the Traffic Commission in January and <i>does not</i> include the installation of a stop sign. The crossing will provide residents in Hyde Park and points south access to a continuous sidewalk that runs along the north side of Moores Pike from Smith Road to Sare Road and further west. <i>Note that, on December 18, 2013, the Council amended its recommendations to reflect an altered project (now with no island, but with a solar-operated speed indicator) and a drop in cost from \$18,500 to \$7,959.90, largely due to the labor having been provided by the Public Works Department.</i>		
Rockport Road Countryside Lane south 2,000 feet to just past Graham Drive (West Side)	\$1,200,000 +	\$24,145.32		Note that, on December 18, 2013, the Council amended its recommendations to include this allotment toward a large multi-phased road-improvement/storm water project along Rockport Road. This contribution of \$24,145 can be committed in 2013 toward appraisal work necessary for the project and follows through on a recommendation in 2012 to use any remaining funds that year for this purpose.		
Leonard Springs 300 feet South of Walmart Entrance to Tapp Road	Unknown	\$0.00		This is a County project to be constructed on land in the county that lies along a city-owned roadway. The design and total cost of the project are unknown at this time. The County sees the need for the project (which is evident with the path worn by pedestrians) and is interested in a contribution from the City. After learning that City residents to the south would probably use the sidewalk, the Committee agreed to contribute any funds remaining this year once there were adequate assurances that the project will be completed in the short term. The Committee also declared intent to contribute as much as \$15,000 toward this project over two years. Note that, on December 18, 2013, the Council amended the recommendations to defer any contribution to this project until 2014 when the project moved forward to the point the money could be used.		
Total	\$373,699.00	\$275,000.00	\$1,307,199.00	, ,		

	2012						
Site	Estimate	Recomme		Comments			
		ATF	Other Funds				
Third Street Overhill Drive to Travel Lodge Driveway (North S	\$154,474.00	\$154,474.00		See the 2011 and 2010 descriptions below for the details of the larger project, which will result in he construction of sidewalks on the north side of East Third Street from Union to the SR 45/46 Bypass. Contributions from other sources include: \$100, 00 from Greenways; \$75,000 from HAND; and the installation of sidewalks by INDOT as part of the SR 45/46 Bypass project.			
Mitchell Street Maxwell Lane to Circle Drive	\$1,100.00	\$1,100.00		This project proposes the use of lane markings to designate a portion of the west side of the roadway of this one-block segment as a pedestrian corridor. It would provide a pedestrian facility that connects a City-created pedestrian corridor on the south, which runs from Bryan Park to sidewalks at Marilyn Drive and High Street, to City-installed sidewalks along Maxwell Lane. Note: This recommendation was conditioned upon approval of the associated removal of parking on that side of the street. Please also note that the lane was eventually approved for the east side.			
Morningside Drive Saratoga to Sheffield (West Side)	\$19,866.00	\$19,866.00		This recommendation continues upon the completed 2011 recommendation to install a sidewalk from Smith Road to Saratoga. Please see the 2011 description below for more information about this project			
Rockport Road Coolidge to 310 feet North of the Intersection (West Side)	\$80,440.00	\$34,560.00	*	This recommendation would partially fund the sidewalk project by contributing funds toward the cost of acquiring the right-of-way. It is intended to leverage other resources to fill-in one of three missing sidewalk links along Rockport Road from Tapp Road to Rogers Street in 2012. The other missing links include a long section north of Tapp Road which will be constructed as part of the roundabout at that intersection and a segment north of Ralston, which remains unfunded.  Note: This recommendation would allow any remaining funds to be applied towards the cost of right-of-way and is conditioned upon Committee acceptance of assurances that the sidewalk will be completed in 2012.  * CBU staff have inspected the site and offered suggestions on handling the storm water.			
Total	\$255,880.00	\$210,000.00	\$0.00				

			2011	
Site	Estimate	Recon	nmendation	Comments
		ATF	Other Funds	
Third Street Segments 1-4: Bryan to Hillsdale	\$387,405.00	\$129,811.00	\$175,000.00	See 2010 description below for project details. The 2010 Committee dedicated the bulk of its funds to the E. Third Street project. After applying 2010 funds to this project, \$129,811 was need for the completion of Segments 1-4. The other funds include \$100, 00 from Greenways & \$75,000 from HAND.
Third Street Segment 5: Hillsdale to Travel Lodge	\$300,893.00			Design for this project will be completed with 2010 funds.
Southdowns Jordan to Mitchell (with exploring the possibility of CBU making an in-kind contribution toward stormwater improvement)	\$53,153.00	\$50,622.00		With the completion of Marilyn Drive sidewalk in 2011, this segment would culimate a multi year effort to create a continousus pedestrian corridor running from Bryan Park to the sidewalks at High and Covenancter. he stormwater component of this project is \$16,000. The Committee requested that CBU make a good-faith effort to explore whether they would be able to make an in-kind contribution re: the stormwater component of this project.
Morningside Drive – Smith to Saratoga (side of road to be TBD)	\$13,929.00	\$13,929.00		This project is intended to provide a pedestrian route to compensate for the loss of a Bloomington Transit bus stop on Morningside Drive. The closest stop is now on Smith Road and many people walk down Morningside to get to the stop at Smith. The walk is precarious and uncomfortable. This is a neighborhood with many children and a neighborhood that sees many pedestrians. A sidewalk would really help pedestrians get safely to the Smith stop
West 17th ~ Woodburn to Madison (southside)	\$282,878.00	\$15,638.00		This is a highly rated, but expensive, project that has been under consideration by the Committee for many years. Funds remaining after the other projects are covered will be used the design of this project (\$25,000). The design should lower the cost of the project.
Total:	\$1,038,258.00	\$210,000.00	\$175,000.00	
			2010	
Site	Estimate	Recon	nmendation	Comments
		ATF	CBU Stormwater	
Marilyn Nancy to High (south side)	\$189,937.45	\$98,373.43	\$91,564.00	See 2009 description below for project details. As federal funds requested from the Mayor were not available for 2010, the Committee agreed to dedicate ATF funds to complete this project.
Third Street Bryan to Jefferson (north side)	\$95,408.78		\$22,638.00	Connection is needed from Roosevelt to the SR 46 Overpass to link up with the existing sidewalk. The 2009 Committee forwarded a recommendation to the 2010 Committee encouraging the latter to fund as much of
Third Street Jefferson to Roosevelt (north side)	\$63,507.68	\$31,912.23	\$4,366.00	This project as possible. The 2010 Committee agreed that, after funding the above previously-committed Marilyn project, it should devote all remaing funds to the Third Street project. The Committee voted to fully fund
Third Street Roosevelt to Clark (north side)	\$118,387.50	\$114,252.60	\$4,135.00	the first two stretches of this project (Bryan to Jefferson and Jefferson to Roosevelt) and to fund as much of the third segment of the East Third Street (Roosevelt to Clark) project as possible.
Southdowns - Jordan to Mitchell (w/Stormwater on Jordan and Sheridan) (south side)	\$124,405.05		\$54,562.20	This is part of larger area in need of stormwater improvement and has been on the Sidewalk Committee's list of requested projects since 2002. The Committee agreed to address the stormwater issue on Southdowns first and then the sidewalk later. The amount of stormwater dedicated to this project is not to exceed the orignal estimated cost \$54,562.20
Total:		244,538.26	\$177,265.20	

			2009	
Site	Estimate	Recom	mendation	Comments
		ATF	CBU Sidewalk	
Marilyn Nancy to High (south side)	\$189,937.45	\$0.00	\$91,564.00	This is one of the last segments of a route on the Bicycle and Pedestrian Transportation and Greenways System (Greenways) Plan that would connect Bryan Park with sidewalks at High and Covenanter. Prior ATF funds were used to install sidewalks on Mitchell, Circle, Ruby and Nancy Street. Last year the Committee requested and expected that the Greenways monies would be used to cover the sidewalk and the CBU Set Aside would cover the storm water component of this project. However, an amendment to the Greenways Plan and other projects left this one unfunded in 2008. As noted above, the Committee recommended that the Council respectfully request that the Mayor consider appropriating \$98,937.45 of federal reimbursement of matching funds to complete this project.
Henderson Moody to Thornton (east side)	\$99,319.17	\$71,877.77	\$27,441.40	This project was scheduled for funding in 2008. It was requested by the Planning Department, MCCSC, and a property owner and would complete the last segment of unfinished sidewalk on the east side of Henderson between Hillside and Miller Drive as well as much further north and south. The HAND department may help fund some of this project.
Kinser Pike Marathon Stn. to 45/46 (west side)	\$54,751.14	\$40,280.74	\$14,470.40	This is a heavily-travelled stretch. Many residents living in multi-family housing walk here to the grocery store and other amenities.
Moores Pike Segment A – Woodruff to existing walk (south side)	\$22,758.00	\$22,758.00	\$0.00	This stretch provides connectivity with an existing walk and was requested by area residents. This project will provide residents with a safer crossing of Moores Pike. Some residents indicated that they would be willing to make a contribution.
S. Madison 3 <sup>rd</sup> to Prospect (east side)	\$49,773.00	\$26,989.00	\$16,784.00	This project is in a highly-urban area and would link to the B-Line trail at the W. 3 <sup>rd</sup> Street overpass. Public Works will commit \$6,000 for concrete.
3 <sup>rd</sup> Street ~ Roosevelt to Clark & Clark to Hillsdale (north side)	\$231,564.07	\$50,000 *	\$0.00	Connection to link up to the existing sidewalk network. A worn pedestrian path demonstrates the heavy use of this area. The 2009 Committee agreed that if the funds remaining for the above projects are not needed to complete said projects, up to \$50,000 of the remaining 2009 ATF balance shall be dedicated to right-of-way acquisition for this project.
Total:		211,905.51	\$150,259.80	

			2008	
Site	Estimate	Recon	nmendation	Comments
		ATF	Stormwater	
5th Street Hillsdale to Deadend (south side)	\$535,088.97	\$70,485.63	\$0.00	This two-block long, multi-departmental project provides an east-west connection through the Greenacres Neighborhood and needed stormwater infrasture for the area. Total funding includes: \$112,934.36 (2007 ATF), \$10,453.98 (2007 CBU Sidewalk/Stormwater Setaside); \$216,215 (CBU Capital Project), and \$125,000 (HAND Neighborhood Improvement Grant). Note: This project was completed in 2008.
Henderson Allen to Hillside (west side)	\$669.090.00	* \$3,667.21	\$0.00	This improvement is aimed at alleviating pedestrian/vehicular conflict in this elementary school area. The Committee funded design in 2007 at the request of Public Works. Public Works received a \$250,000 Safe Routes to School grant for this project and wanted an additional sign of support from the Council in order to garner funds from other sources (including CDBG). * Note: The Committee recommended that any funds remaining in 2008 may be applied to this project.
Marilyn Nancy to High (south side)	*\$167,578.63	\$0.00	* \$62,480	This is one of the last segments of a route on the Alternative Transportation and Greenways Plan that would connect Bryan Park with sidewalks at High and Covenanter. Prior ATF funds were used to install sidewalks on Mitchell, Circle, Ruby and Nancy Street. The Committee requests that Alternative Transportation and Greenways monies fund the \$105,098.63 needed for the sidewalk portion of this project. *Note: The Committee also realized that the stormwater component will be more expensive than indicated and authorized that any remaining funds be used for this purpose.
E. 2nd Street Woodcrest to 300' east (north side)	\$34,300.00	\$32,319.00	\$1,981.00	This small project would fill-in the last missing stretch of sidewalk on both sides of East 2nd from College Mall Road to High Street, which sees high levels of vehicular and pedestrian traffic. Note: ATF funded design of this project in 2006. Note: This project was completed in 2008.
Henderson Thorton to Moody (east side)	\$71,735.90	\$49,405.90	\$22,330.00	This will complete a missing link on the east side of Henderson and provide uninterrupted sidewalks and crossings on that side of the street for at least a mile.
High Street - Across from Childs School (west side)	\$22,362.55	\$21,078.05	\$577.50	This project would create a continuous sidewalk on the west side of High Street across from Childs Schoo, which has the highest walk-in rates in the community. The sidewalk may also allow the City to eliminate one crossing guard. Note: This project was completed in 2008.
West 17th Street Lindberg to Arlington Park Drive (south side)	\$52.077.21	\$27,337.21	\$0.00	A new development at the corner of W. 17th and Crescent Road led to this request. The total project should cost about \$52,077.21, but the possible donation of right-of-way by abutting property owners and contribution of materials by the developer would lower the cost to the amount as listed here. Note: This project was completed in 2008.
				* Note: Any remaining ATF monies may be applied to the Henderson - Allen to Hillside project and any remaining CBU sidewalk/stormwater funds may be applied to Marilyn - Nancy to High Street. Also, using the estimates for CBU Sidewalk/Stormwater projects as presented in this chart and the carryover of \$22,834.79 from 2007, there would be approximately \$60,466.29 available for future CBU Sidewalk/Stormwater projects.
Total:		204,293.00	\$87,368.50	

			2007	
Site	Estimate	Recomme	endation	Comments
		ATF	USB Stormwater	
5th Street Overhill to Deadend (south side)	\$262,685.80	\$92,646.50	\$29,344.60	This provides an east-west connection through the Greenacres Neighborhood. * Note: The Committee committed to dedicate 2008 ATF monies to complete this project if the sum allotted is insufficient. This is part of a larger initiative to improve the strech on 5th Street from Hillsdale to the deadend. CBU has dedicated \$225,000 independent of the Sidewalk Committee for stormwater improvements in this area. Note: The 2-block egment from Hillsdale to the deadend was completed in 2008.
Henderson Allen to Hillside (west side)	unknown	\$45,000.00		Director of Public Works, Susie Johnson, requested that the Committee partner with Public Works by providing \$45,000 for the design cost of this project. This improvement is aimed at alleviating congestion and improving safety in this elementary school area.
Arden Windsor to High (south side)	\$100,452.00	\$47,353.50	\$53,098.00	The neighbors met with Councilmember Rollo and wanted a sidewalk to help their kids get to High Street and Southeast Park. Note: This project was completed in 2007.
Total:		185,000.00	\$82,442.60	
	1		2006	
Site	Estimate	Recommendation		Comments
Queens Way, Sussex to High (south side)	\$25,969.68	\$25,969.68		This is the missing link, connecting High to Renwick.
Roosevelt, Fourth to Fifth (east side)	\$127, 269.79 with curbs	\$127,269.79		This ties in with the recent improvements made by Doug McCoy which made Roosevelt a through-street.
Arden – From High to Windsor (south side)	\$59,486.72	\$5,000 (design only)		This project provides a safe walk way for the neighborhood's many children to travel to a near-by school & park.
E. 2nd Woodcrest to 300' east (north side)	\$31,574.66	\$5,000 (design only)		This project is the missing link on the north side of the street from College Mall to the west. Justin suggested that in future years, the Committee might provide material and ask CBU to install.
11th Street-Washington to Lincoln (north side)	\$60,151.41	\$10,000 (design only)		
Maxwell Highland to Jordan (north side)	\$65,658.98 with tree plot & piping	\$5,000 (design only)		This 2-block project completes the missing link on Maxwell between Henderson & High.
Maxwell Jordan to Sheridan (north side)	\$72,479.88 with tree plot & piping	\$5,000 (design only)		This 2-block project completes the missing link on Maxwell between Henderson & High.
Total:		\$183,239.47		

	2005						
Site	Estimate	Recommendation	Comments				
Maxwell Lane from Clifton Sidepath to High Street (north side)	\$65,175.00	\$65,175.00	Since 1999, the Committee has funded sidewalks on Maxwell Lane between Henderson and High Street. The first project was north of Bryan Park and ran from Henderson Street to Manor Road and connected to an existing sidewalk that runs to Jordan Avenue. The second project connected a sidewalk on Sheridan with the Clifton sidepath. This project would connect the latter sidewalk to High Street. The Committee recommended that a cross walk be placed on High (to connect with an existing sidewalk) and that sidewalk be placed to preserve trees, if that isn't possible, include a tree plot.  Note: The project was rebid and completed in 2007 and was funded, in part, with the reappropriation of \$34,000 in reverted funds.				
Queens Way from Chelsea to Sussex (south side)	\$35,729.00	\$35,729.00	The Renwick developer will install a sidewalk on the south side of Queens Way from the new development to Monclair Avenue. The Committee received estimates for installing sidewalks the rest of the way to High Street (\$83,700), funded the first leg between Montclair and Sussex in 2004.				
Marilyn from Nancy to High Street (south side)	\$155,216 (one block only)	\$11,497.54 (design only)	This project begins completion of the western end of what's known as the Southeast Neighborhood Initiative. This initiative will eventually connect the walking/biking lane on Southdowns / Jordan with sidewalks at Covenanter / High Street. The City has already completed a sidewalk from Mitchell / Southdowns to Ruby / Nancy Street, and Nancy Street from Ruby to Marilyn Drive. This allocation funds design costs and gives staff an opportunity to determine whether there are storm water costs that might be borne by CBU. One more leg on Southdowns from Jordan to Mitchell would complete this initiative. Note: This project was completed in 2007.				
Roosevelt from 4th to 5th (east side)	\$86,340.00	\$6,395.62 (design only)	This is a new project that would complement new private development on Roosevelt that will make it a through- street and include a sidepath on 4 <sup>th</sup> Street. The estimate for the project is \$86,340 and this recommendation funds the design costs.				
Total:	\$187,244.00						
		2004					
Site	Estimate	Recommendation	Comments				
Sidewalk Project - 10th Street for 350 feet West of Grandview (south side)		\$45,000.00	The Council funded this proejct in 2003 and approximately \$6,344 was spent that year on designing the sidewalk and acquiring right-of-way, but the remaining funds were not encumbered for its construction. The Committee recommends using unspent and unencumbered funds from previous years to fund this project.				
Sidewalk Project - Nancy Street from Ruby Lane to Marilyn Drive (west side)	\$45,628.00	\$45,628.00	The Committee recommended funding this segment of the larger South East Neighborhood Initiative. That initiative first received funding in 2002 (see below).				
Sidewalk Project - Jefferson Street between 7th and 8th (east side)	\$114,000.00	\$114,000.00	The Committee recommended funding this first segment of the larger Jefferson Street project, which has been designed as a result of previous funding in 2002 (see below). This segment, unlike the others, does not require a large complement of storm water funds.				
Sidewalk Project - Winfield Road from Fairoaks to existing sidewalk just south of Rechter (east side)	\$45,096.00	\$27, 000 (+\$18,096 from Wininger/Stolberg)	The Committee recommended funding this project in concert with the developer of the Renwick PUD (Wininger / Stolberg) who has offered to pay for the cost of materials (approximately \$18,096).				
Sidewalk Project - Queens Way from Montclair Avenue to Chelsea Court (south side)	\$22,139.00	\$22,139.00	The Committee recommended funding this and the previous project in order to have sidewalks in place before the Renwick PUD gets well under way.				
Total:		\$253,767.00	This amount includes \$151,000 of funds appropriated for sidewalks this year and unspent monies from previous years. If there are not enough monies in the Alternative Transportation Fund in 2004, then the Committee will need to decide whether to recommend use of 2005 funds for these purposes.				

		2003	
Site	Estimate	Recommendation	Comments
Sidewalk Project - East 5th Street from 1 block east of Overhill (deadend) to Overhill.	\$255,596.00	\$52,597.00	On 6/18/03, the Council approved the Committee recommendation to allocate \$52,597 contingent upon the availability of storm water funds.
Sidewalk Project - 10th Street for 350 feet west of Grandview Drive (south side)	\$43,975.00	\$43,975.00	
Sidewalk Project - Walnut Street from Bank One (Country Club/Winslow) to Hoosier Street (west side)	\$104,354.00	\$63,427.00	On 6/2/03 the Committee recommended allocating the remaining funds (\$63,427) to this project and discussed ways to reduce its cost.
Total:		\$159,999.00	
		2002	
Site	Estimate	Recommendation	Comments
Sidewalk Project - Southdowns from Jordan and along the north side of Circle and Ruby lane to Nancy Street.	\$148,000.00	\$108,731 (+ \$39,000 from Greenways)	The original estimate was for a sidewalk on the north side of the street, but the Engineering staff and neighborhood preferred south side at estimated cost of \$129,000 (and an additional \$19,000 for the leg from Jordan to Mitchel). On 6/19/02 the Council allocated \$59,547 for this project and, as noted below, on 12/18/02, the Council voted to shift \$49,184 from the East 2nd Street project to this one as well. On May 8, 2003 the Greenways group agreed to fund the remaining \$39,000.
Design for sidewalk and storm water project - Jefferson Street from East 3rd to East 10th Street.	\$27,840.00	\$27,840.00	
Design for sidewalk and stormwater project - East 5th Street from 1 block east of Overhill to Union.	\$28,832.00	\$28,832.00	
Streetscape Plan - East 2nd from High Street to College Mall Road.		\$0.00	On 12/18/02 the Common Council voted to shift these funds (\$49,184) to the Ruby Lane project (above)
Sidewalk design - East Allen from Lincoln to Henderson Street	\$4,000 - \$8,000	\$7,400.00	
Total:	about \$160,000	\$172,803.00	