

PARK RIDGE DRAINAGE CORRECTIONS

ROUTE: PARK RIDGE ROAD FROM EAST 3RD STREET TO EAST SHEFFIELD DRIVE, SW CORNER OF SECTION 36, T-9-N, R-1-W, BLOOMINGTON TOWNSHIP, MONROE COUNTY, INDIANA

MILLING, HMA PAVEMENT, CURB, SIDEWALK, CURB RAMPS AND PAVEMENT MARKING REPLACEMENT.



CITY OF BLOOMINGTON MONROE COUNTY INDIANA

INDIANA DEPARTMENT OF TRANSPORTATION STANDARD SPECIFICATIONS DATED 2020 AND CURRENT SUPPLEMENTS THERETO, TO BE USED WITH THESE PLANS



ANIMAMAN ANIMAMANAN ANIMAMAN ANIMAMANAN ANIMAMAN ANIMAMAN ANIMAMAN ANIMAMAN ANIMAMAN ANIMAMAN ANIMAMANAN ANIMAMAN ANIMAMANAN ANIMAMAN ANIMAMAN ANIMAMAN ANIMAMAN ANIMAMAN ANIMAMAN ANIMAMANAN ANIMAMAN ANIMAMANAN ANIMAMAN ANIMAMANAN ANIMAMANANAN ANIMAMANANAN ANIMAMANANAN ANIMAMANANAN ANIMAMANANANANANAN ANIMAMANANANANANANANANANANANANANANANANAN	RECOMMENDED FOR APPROVAL
EER WINNER	DESIGNED: NHK
William.	CHECKED: PRD

DRAWN: NHK

CHECKED:_

PARK RIDGE DRAINAGE CORRECTIONS RESURFACING, CURB & GUTTER, CURB RAMPS

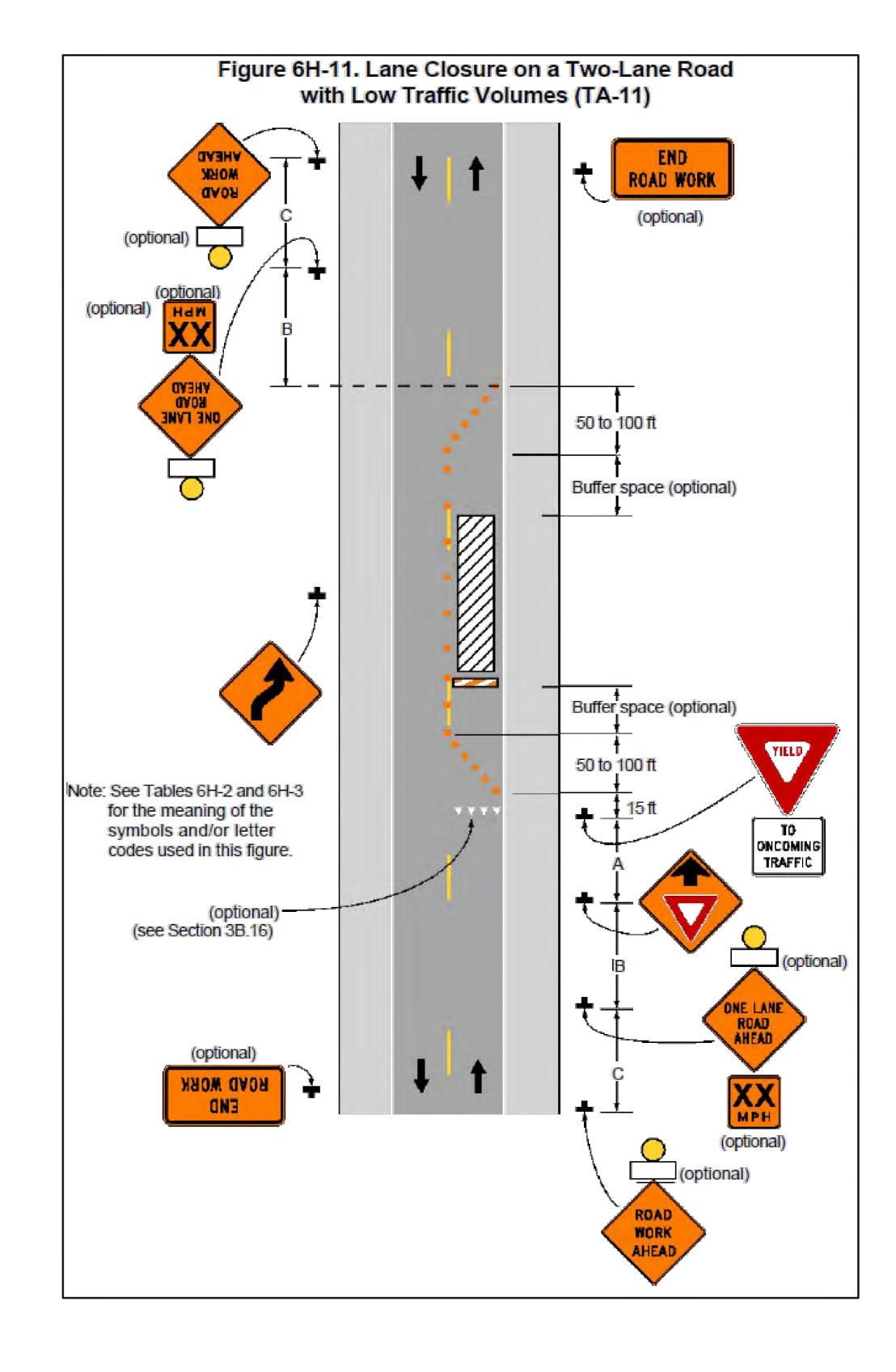
HORIZONTAL SCALE	BRIDGE FILE
VERTICLE SCALE	DESIGNATION
SURVEY BOOK	SHEETS
	01 of 07
CONTRACT	PROJECT

Item Labels:

- S4 Sidewalk Concrete, 4" on 4" compacted aggregate
- K1 Mill 1.5", Pave 165# HMA Surface Type B
- K3 Mill 3.0", Pave 165# HMA Surface Type B
- C2 2' Concrete Rolled Curb, see detail
- CR Concrete Curb Ramp, 6" on 4" compacted aggregate with detectable warnings
- PP Pavement Patch, see detail
- 24 24" White Thermoplastic, stop bar
- 06 6" White Thermoplastic, crosswalk line

Notes:

- Lengths and locations of C2 replacement shown on plan sheets are approximate. Precise locations to be coordinated onsite with City. C2 elevations shall generally match existing conditions with adjustments as necessary to result in positive stormwater drainage with no ponding. C2 shall be installed on 6" compacted aggregate if existing base is unsuitable.
- PP shall follow Asphalt Surface Street Cut Repair detail. Flowable fill is not required when there is no trench. Asphalt sealer at joints is not applicable if area is included within surface overlay. PP locations are not specified on plan sheets. It is assumed that 12" width of PP will be utilized adjacent to all new C2, S4, and CR. Contractor shall minimize disruption to adjacent landscaping. Any disturbed landscape areas shall receive mulched seeding.
- The intent of K3 is to reduce the pavement height in areas that were previously paved without milling. In all locations, final asphalt elevation shall not be below lip of gutter elevation.
- HMA Patching Type B is included in the item list as an undistributed quantity. Contractor shall coordinate with City to determine exact location, if required, during construction.
- Lengths and locations of S4 and CR replacement shown on plan sheets are approximate. Precise locations to be coordinated onsite with City. Sidewalks and Curb Ramps shall comply with PROWAG and INDOT standard details. Detectable Warning Surfaces shall comply with the City's approved material list.
- Indiana Department of Transportation Standard Specifications Current Edition and any supplements thereof are to be used with these plans.
- Contractor shall contact Indiana Underground Location Service prior to commencing excavation work.



H. KOPOMINING NO.
11600750
11600750 STATE OF STA
THE WALL

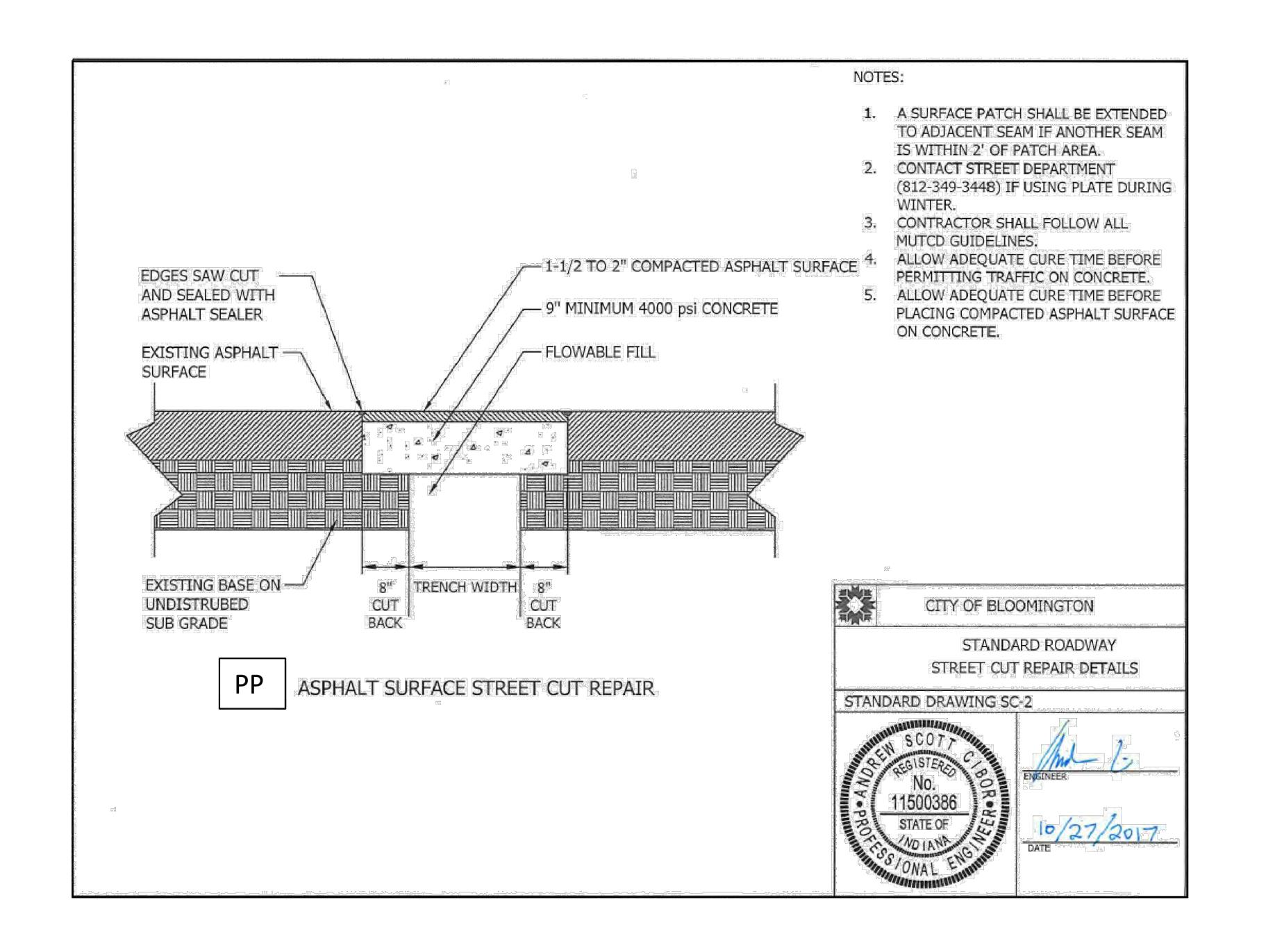
RECOMMENDED FOR APPROVAL	- 12/	2/22-	11/29
	CITY E	NGINEER	D <i>P</i>
DESIGNED: NHK		DRAWN: NHK	

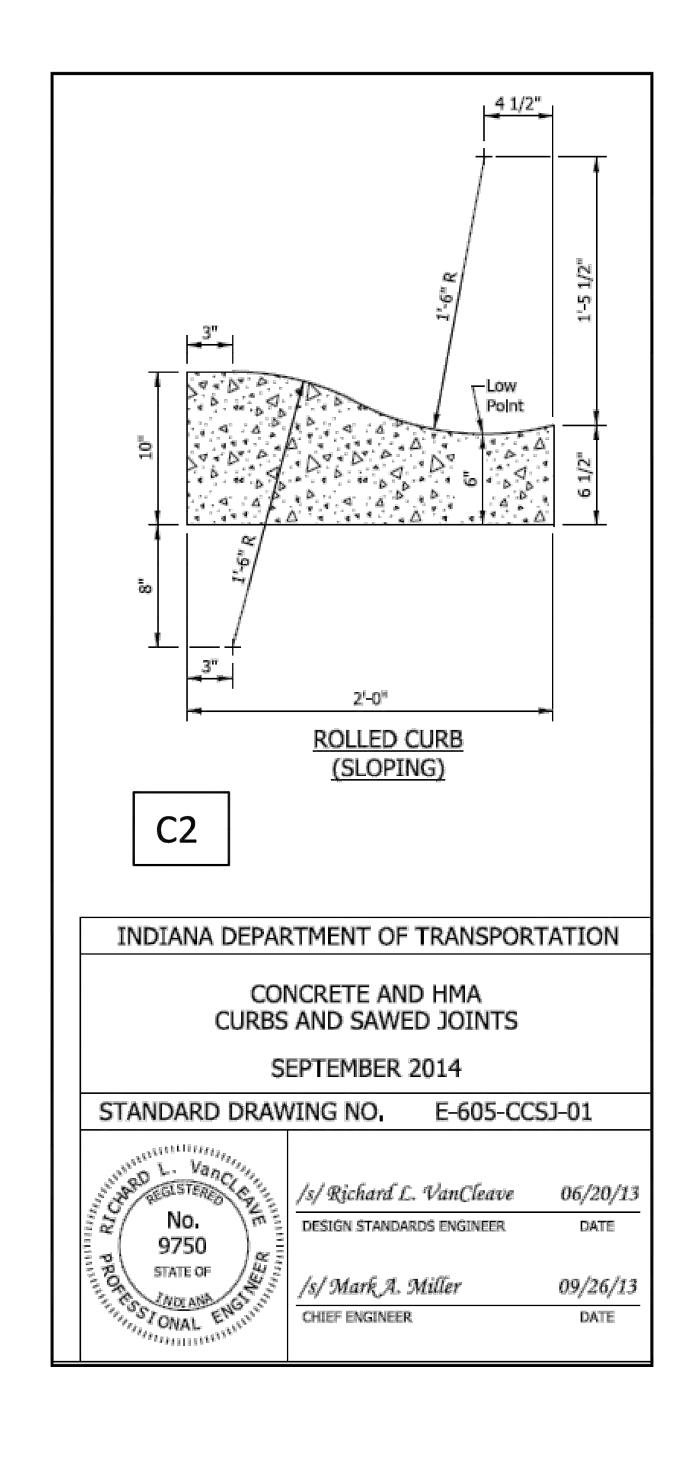
CHECKED: PRD

CHECKED:

CITY OF DIOOMINICTON	HORIZONTAL SCALE	BRIDGE FILE
CITY OF BLOOMINGTON	AS NOTED	N/A
ENGINEERING DEPARTMENT	VERTICLE SCALE	DESIGNATION
LINGINEERING DEI ARTITIERI	N/A	N/A
	SURVEY BOOK	SHEETS
PARK RIDGE DRAINAGE CORRECTIONS RESURFACING, CURB & GUTTER, CURB RAMPS	N/A	02 of 07
	CONTRACT	PROJECT
	N/A	PARK RIDGE CCMG

FILE: PARK_RIDGE_PLAN_SHEET_01.DWG





11600750 STATE OF NO. NO. STATE O	
VOIANA CHE	
VOIANA GINT	1000

RECOMMENDED FOR APPROVAL	1 11/	NGINEER
DESIGNED: NHK	_	DRAWN: NHK

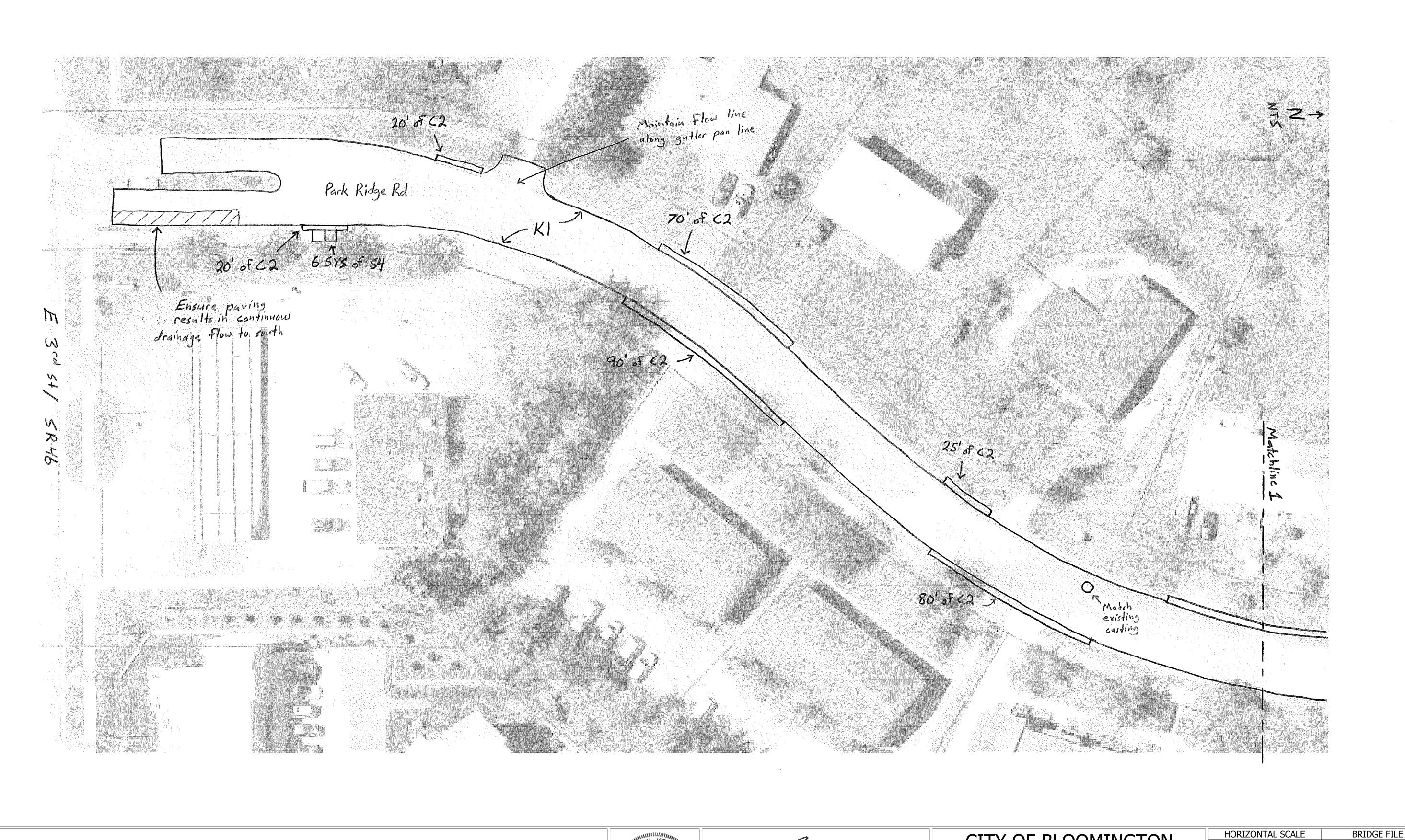
CHECKED: PRD

11/29/2021 DATE

CHECKED:

CITY OF BLOOMINGTON ENGINEERING DEPARTMENT		HORIZONTAL SCALE	BRIDGE FILE
		AS NOTED	N/A
		VERTICLE SCALE	DESIGNATION
	LINGINEERING DEI / IIX II IEIN I	N/A	N/A
		SURVEY BOOK	SHEETS
PARK RIDGE DRAINAGE CORRECTIONS		N/A	03 of 07
RESURFACING, CURB & GUTTER, CURB RAMPS	CONTRACT	PROJECT	
	N/A	PARK RIDGE CCMG	

FILE: PARK_RIDGE_PLAN_SHEET_02.DWG



11600750 STATE OF

RECOMMENDED FOR APPROVAL CITY ENGINEER

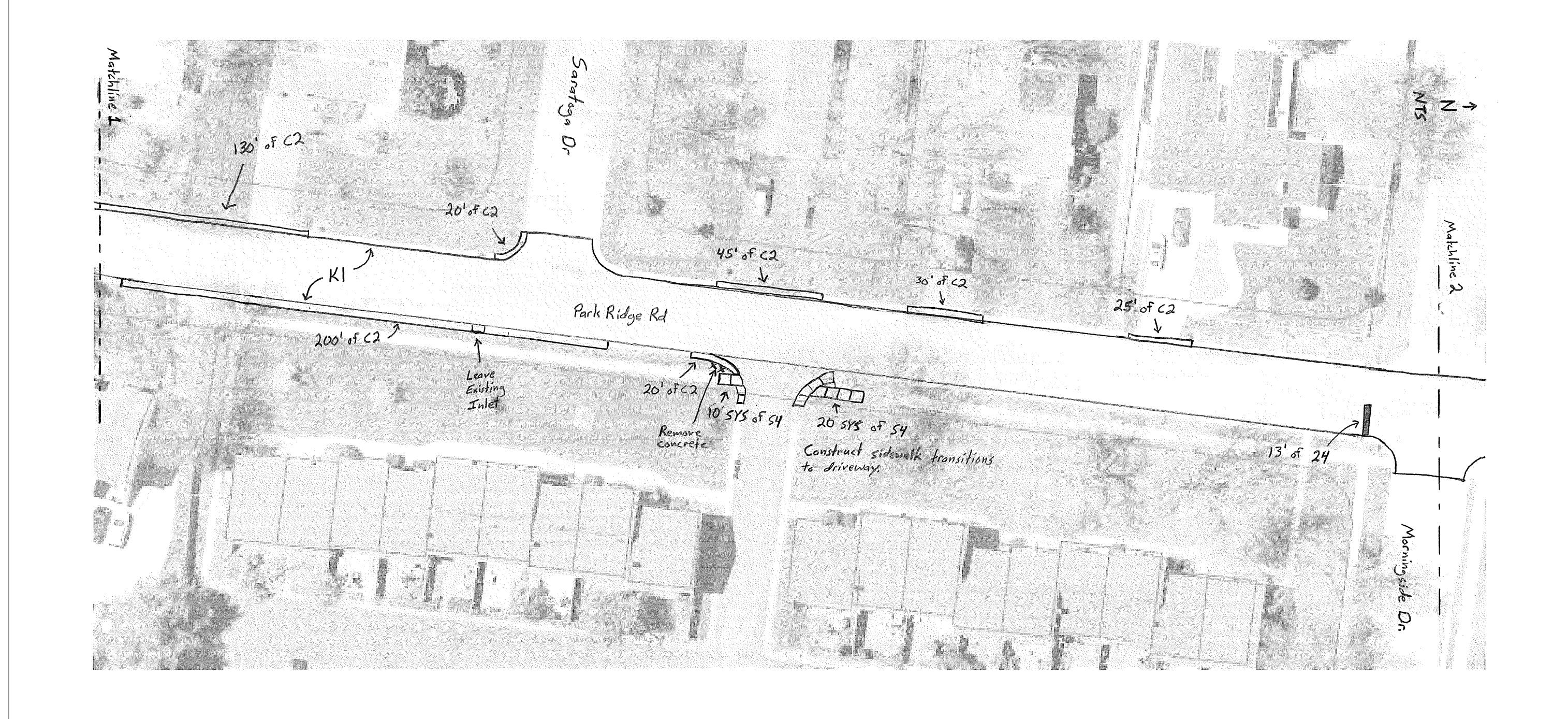
11/29/2021 DATE

CITY OF BLOOMINGTON ENGINEERING DEPARTMENT

	CITT OF DECOMINGTON	AS NOTED	N/A
	ENGINEERING DEPARTMENT	VERTICLE SCALE	DESIGNATION
	LINGINEERING DEI ARTITETT	N/A	N/A
		SURVEY BOOK	SHEETS
PARK RIDGE DRAINAGE CORRECTIONS		N/A	04 of 07
RESURFACING, CURB & GUTTER, CURB RAMPS	CONTRACT	PROJECT	
	N/A	PARK RIDGE CCMG	

DRAWN: NHK DESIGNED: NHK CHECKED: PRD CHECKED:

FILE: PARK_RIDGE_PLAN_SHEET_03.DWG



11600750 STATE OF NOTANA

RECOMMENDED FOR APPROVAL CITY ENGINEER

DESIGNED: NHK

CHECKED: PRD

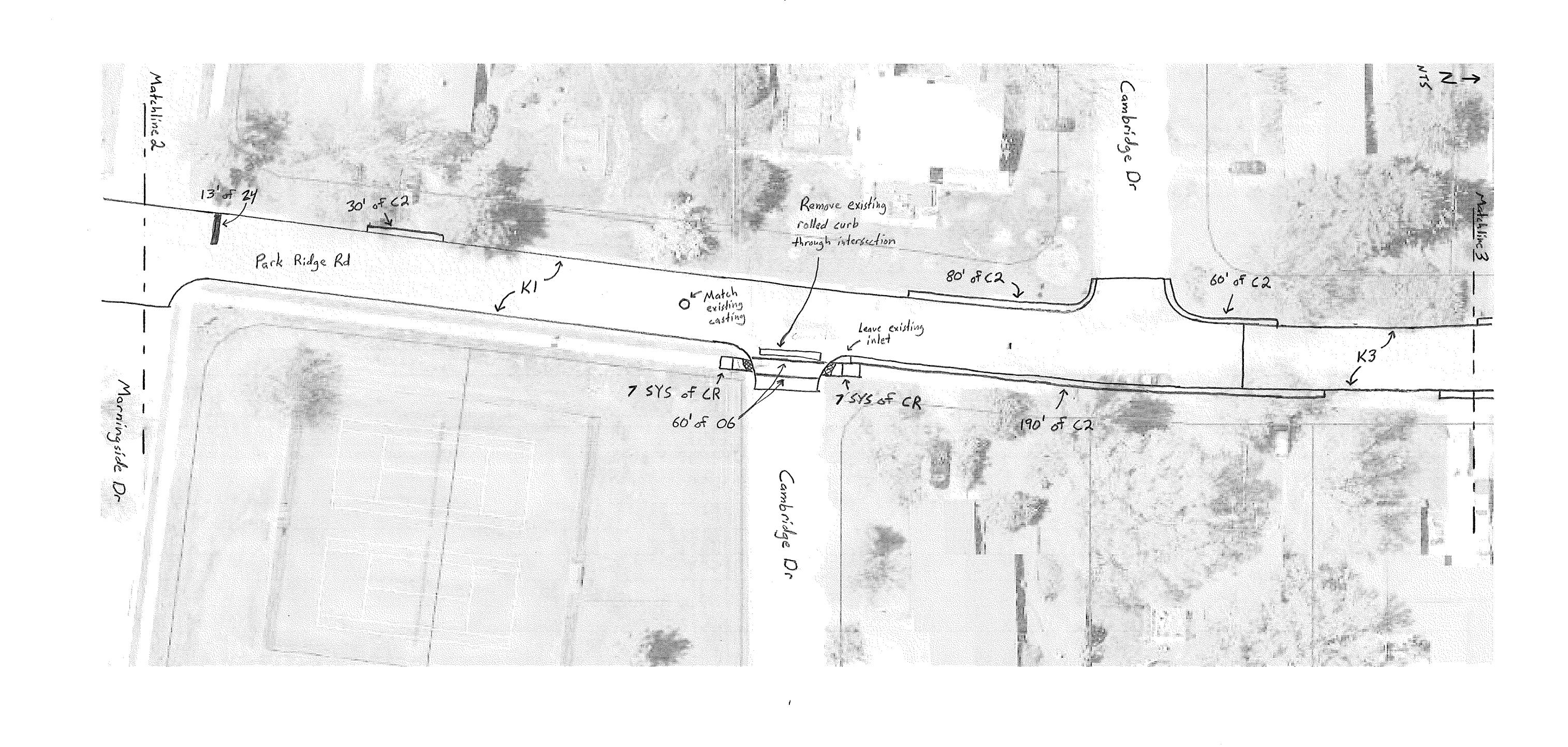
11/29/2021 DATE

DRAWN: NHK CHECKED:

CITY OF BLOOMINGTON ENGINEERING DEPARTMENT

HORIZONTAL SCALE
AS NOTED
VERTICLE SCALE
N/A BRIDGE FILE N/A DESIGNATION SHEETS 05 of 07 PROJECT SURVEY BOOK N/A
CONTRACT
N/A PARK RIDGE DRAINAGE CORRECTIONS RESURFACING, CURB & GUTTER, CURB RAMPS PARK RIDGE CCMG

FILE: PARK_RIDGE_PLAN_SHEET_04.DWG



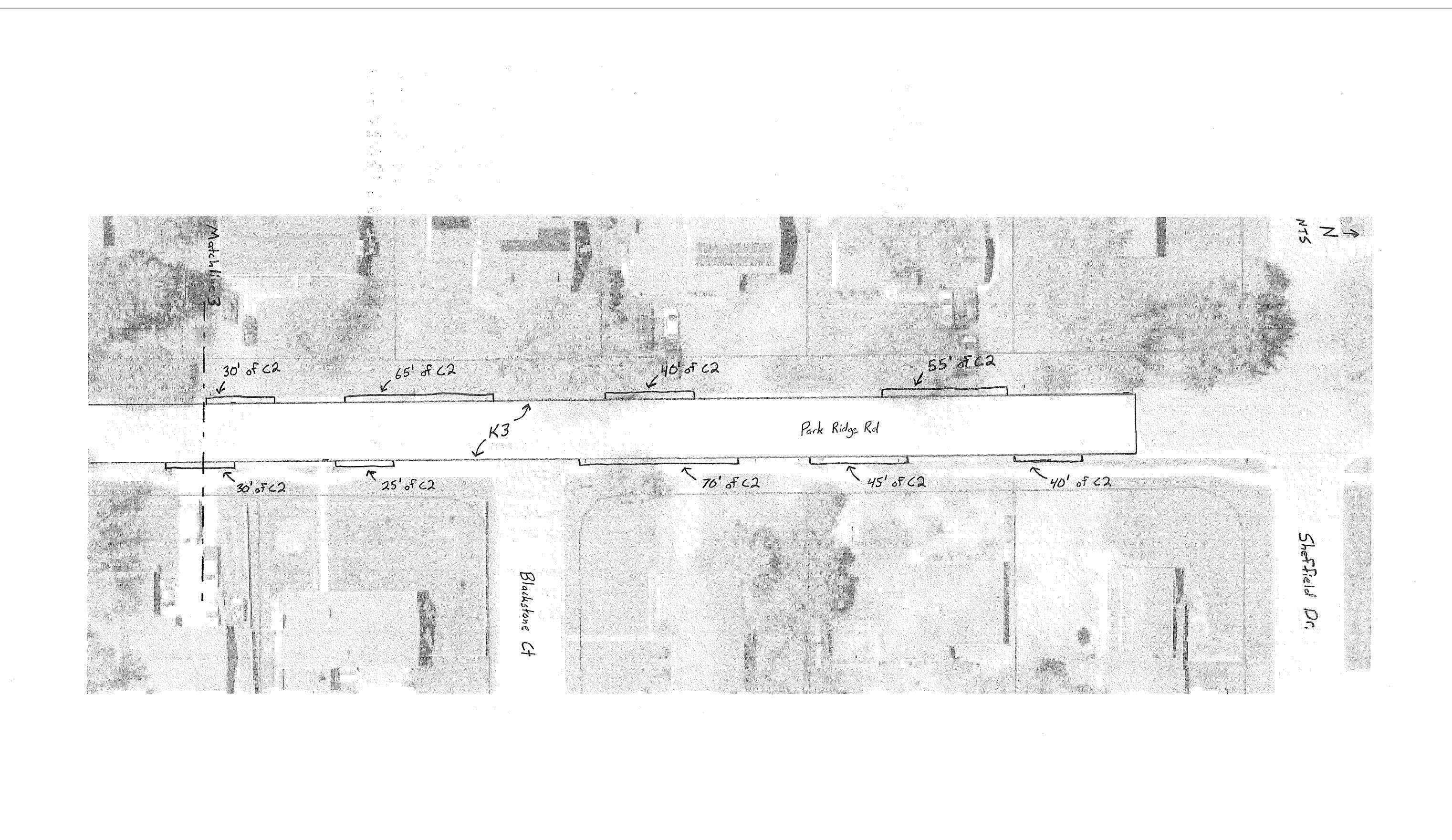
STATE OF

RECOMMENDED FOR APPROVAL CITY ENGINEER CITY OF BLOOMINGTON ENGINEERING DEPARTMENT

HORIZONTAL SCALE
AS NOTED
VERTICLE SCALE
N/A DESIGNATION SURVEY BOOK SHEETS N/A
CONTRACT
N/A 06 of 07 PROJECT PARK RIDGE CCMG

BRIDGE FILE

11/29/2021 DATE DRAWN: NHK DESIGNED: NHK PARK RIDGE DRAINAGE CORRECTIONS RESURFACING, CURB & GUTTER, CURB RAMPS CHECKED: PRD CHECKED:



STATE OF NOIANA

RECOMMENDED FOR APPROVAL CITY ENGINEER

CITY OF BLOOMINGTON ENGINEERING DEPARTMENT

HORIZONTAL SCALE
AS NOTED
VERTICLE SCALE
N/A DESIGNATION N/A SURVEY BOOK SHEETS N/A
CONTRACT
N/A 07 of 07 PROJECT CASCADES GUARDRAIL

BRIDGE FILE

11/29/2021 DATE DRAWN: NHK DESIGNED: NHK PARK RIDGE DRAINAGE CORRECTIONS RESURFACING, CURB & GUTTER, CURB RAMPS CHECKED: PRD CHECKED: