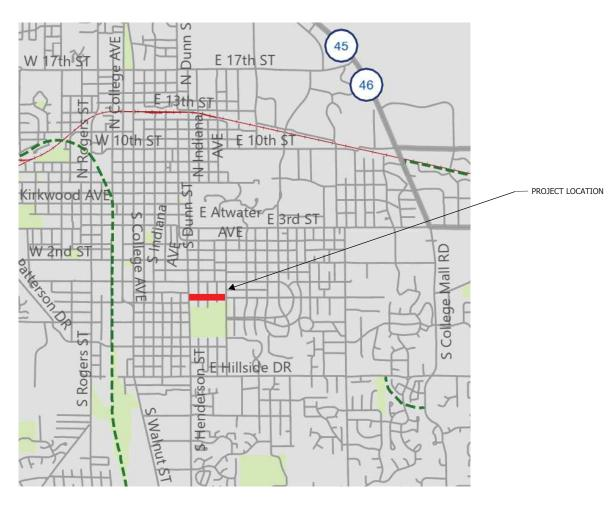


MAXWELL LANE TRAFFIC CALMING

EAST MAXWELL LANE FROM SOUTH HENDERSON STREET TO SOUTH WOODLAWN AVENUE

HMA SPEED HUMP, SIGNS, AND MARKINGS INSTALLATION



CITY OF BLOOMINGTON MONROE COUNTY INDIANA

INDIANA DEPARTMENT OF TRANSPORTATION STANDARD SPECIFICATIONS DATED 2020 AND CURRENT SUPPLEMENTS THERETO, TO BE USED WITH THESE PLANS

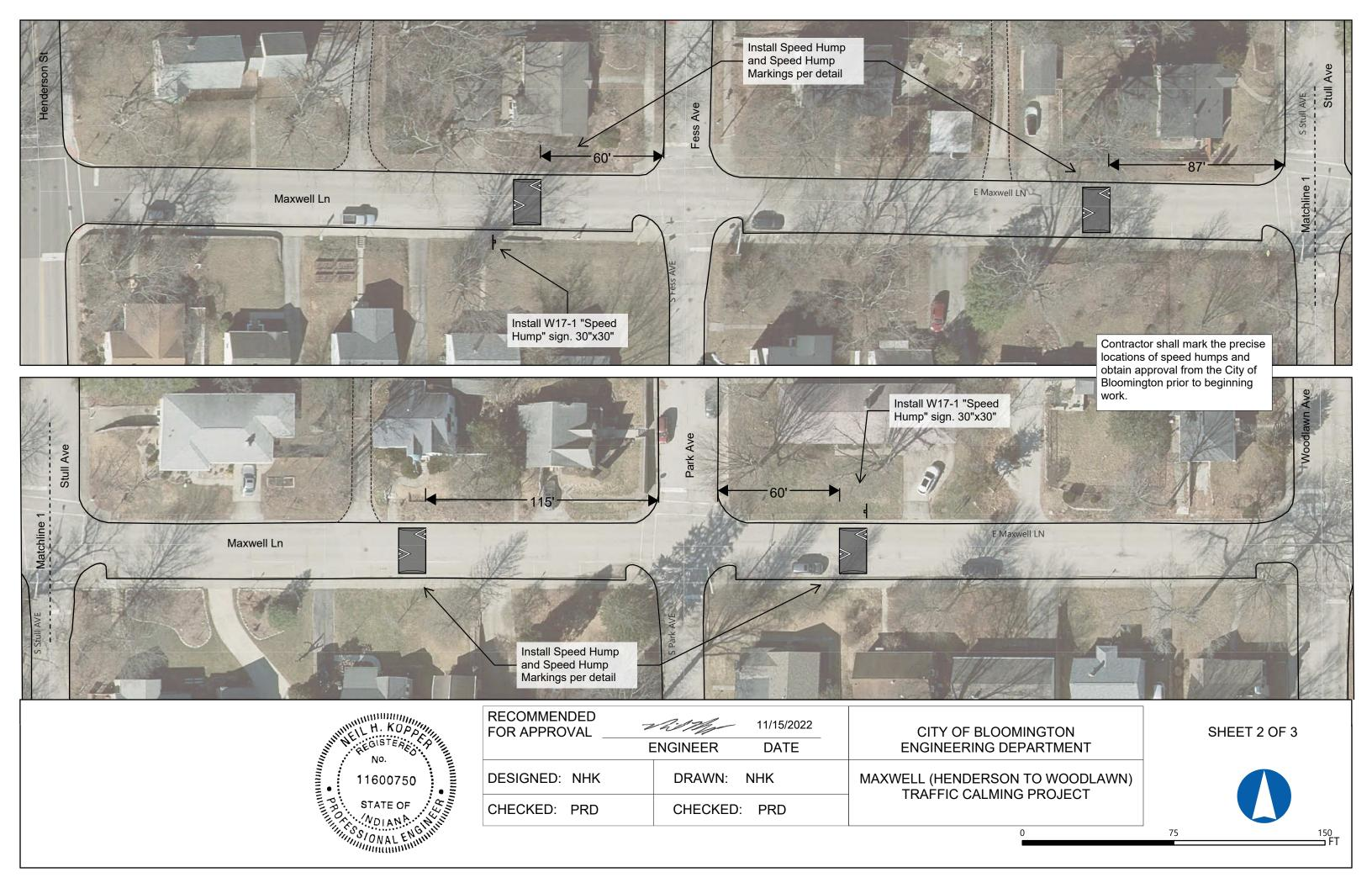


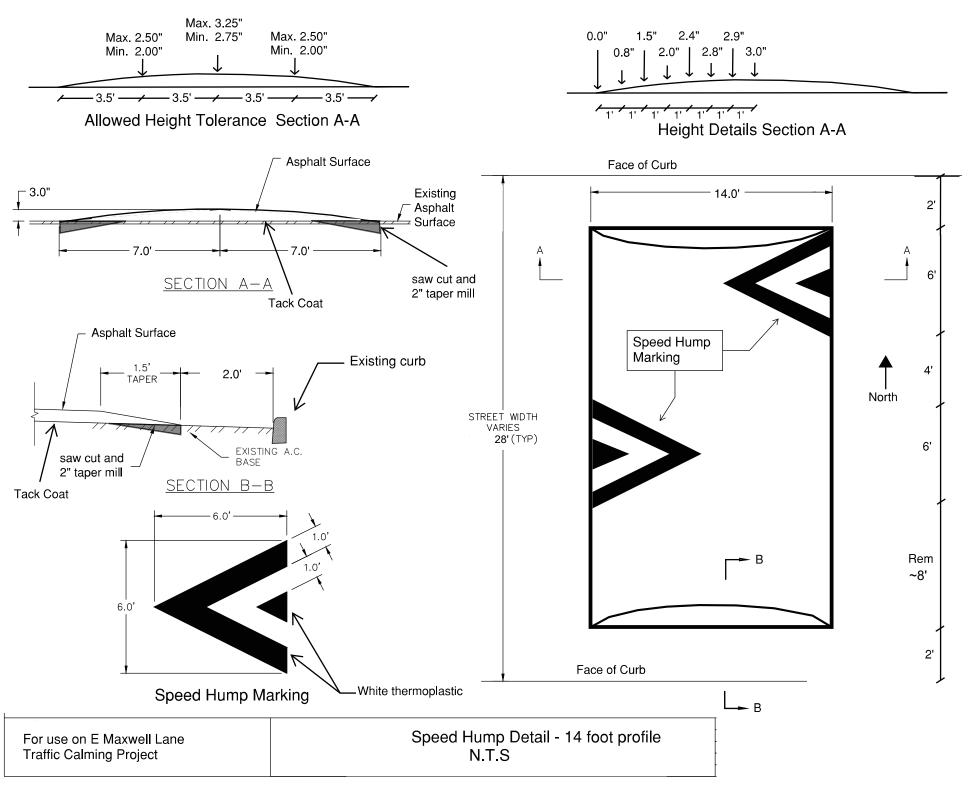
EECOMMENDED 11/15/2022		
E	NGINEER	DATE
DESIGNED: NHK	DRAWN:	NHK
CHECKED: PRD	CHECKED:_	PRD

CITY OF BLOOMINGTON
ENGINEERING DEPARTMENT

MAXWELL (HENDERSON	TO WOODLAWN)
TRAFFIC CALMING	PROJECT

HORIZONTAL SCALE	BRIDGE FILE
VERTICLE SCALE	DESIGNATION
	1
SURVEY BOOK	SHEETS
	01 of 03
CONTRACT	PROJECT







CHECKED: PRD

RECOMMENDED FOR APPROVAL	ENGINEER DATE	CITY OF BLOOMINGTON ENGINEERING DEPARTMENT
DESIGNED: NHK	DRAWN: NHK	MAXWELL (HENDERSON TO WOODLAWN) TRAFFIC CALMING PROJECT

CHECKED: PRD

SHEET 3 OF 3