

2022

City of Bloomington ADA Transition Plan









401 N. Morton Street
PO Box 100
Bloomington, IN 47402

Table of Contents

INTRODUCTION	4
CCA Vision and Objectives	4
CCA EVENTS/PROGRAMS	5
Breaking down the Barriers	5
Increasing Transportation and Mobility Accessibility Opportunities for All	5
ADA Anniversary Celebration	6
Gather 'round the Table: With Us, About Us	6
AccessAbility Decal Program	7
Annual Accessibility and Disability Awareness Months	7
MALL	7
CCA 2021 Goals in Review	8
CCA 2022 GOALS	9
CCA Services	10
Accessible Transportation and Mobility Principles	10
ADA STANDARDS AND GUIDELINES	11
SELF EVALUATION	12
Evaluation of Physical Facilities	12
Assessment of City-owned Parking Facilities	12
Assessment of City-owned Buildings	13
Assessment of City-owned Parks and Trails	15
Public Right of Way Data	19
Estimated Costs	20
Funding Sources	20
Modifications and New Construction	21
Yearly Schedule	22
Sidewalk/Path Improvement for BT Stops	22
Document Accessibility for City Website and Digital Distribution	23
PUBLIC INPUT	23
CONTACT	
Appendices:	24
APPENDIX A: AccessAbility Decal Survey	25

APPENDIX B: PROWAG Resolution	31
APPENDIX C: Parks and Trails Map/List	32
APPENDIX D: Web Accessibility Checklist	34
APPENDIX E: ADA Grievance Procedure	35
APPENDIX F: ADA Complaint Form	37
Appendix G: City Council Resolution	41

INTRODUCTION

The Americans with Disabilities Act (ADA) was enacted on July 26, 1990, and amended effective January 1, 2009. Title II of the ADA prohibits state and local governments from discriminating against people on the basis of their disability and from excluding people from participation in programs, services, or activities because of their disability.

Title II requires local governments to prepare Transition Plans. The City of Bloomington prepared its first ADA Transition Plan in 1990 and has updated it several times since then, the last time in 2014 (available online: https://bloomington.in.gov/accessible). Our goal is to ensure program accessibility for people with disabilities in our community by meeting or exceeding the requirements of the ADA. Periodic updates help us evaluate how well we are achieving that goal.

The City of Bloomington has designated the Bloomington Human Rights Director as the ADA Coordinator. The ADA Coordinator manages the City's efforts to comply with Title II of the ADA and to communicate with local

businesses their responsibilities to comply with Title III of the ADA. The ADA Coordinator is responsible for investigating any alleged violations of the ADA by the City.

We are making a conscious decision to begin this Transition Plan by focusing on people. We know that if you change minds and attitudes about accessibility, addressing barriers to accessibility and decisions that are made with people with disabilities access in mind will then happen more easily. With that, we will look at some of the efforts that the Council for Community Accessibility has been working on this past year.



Breaking down the Barriers has been a popular event that shows businesses that people with disabilities have buying power.

The City of Bloomington Council for Community Accessibility (CCA) is a volunteer group that advocates for the interests of people with disabilities. Formerly known as the Community Council on Handicap Concerns, the group was formed in 1990. The CCA promotes awareness of the challenges faced by people with disabilities and works to develop solutions to barriers to accessibility in the community. The CCA envisions an inclusive community where everyone is valued and empowered to access equitable opportunities.

While they come from diverse backgrounds, CCA members share a personal interest in accessibility issues and bring a range of leadership experiences to their work on the Council. Many members have disabilities themselves or are family members of those with disabilities.

CCA Vision and Objectives

The Council for Community Accessibility envisions an inclusive community where everyone is valued and empowered to access equitable opportunities.

- Assessment: To seek information about the needs and available services for persons with disabilities.
- Awareness: To educate all segments of the community.
- Accessibility: To promote access to places of public accommodation, housing, programs, and services.

- Advocacy: To promote the best interests of persons with disabilities by supporting specific, identified issues.
- Advice: To serve as a resource for the community.

CCA EVENTS/PROGRAMS

Here are some 2021 events and programs that made the community more aware of barriers that people with disabilities face and various accessibility challenges.

Breaking down the Barriers



A slide from Brian Richwine's presentation

For Breaking down the Barriers in April, the Council for Community Accessibility held a virtual event about virtual events, specifically how to make them more accessible to everyone. Speakers included Brian Richwine, an accessibility expert from IU University Information Technology Services, who talked about making virtual events accessible; Holly Elkins, Chair, Legislative Committee, at the Indiana Association of the Deaf, who spoke about how to make virtual events more accessible for the Deaf; and Ted Boardman, president of the Heartland Association of the American Council of the Blind, who informed attendees on how to make virtual events more accessible for people who have low vision or who are blind.

Increasing Transportation and Mobility Accessibility Opportunities for All

In June, the Council for Community Accessibility held a hybrid, in-person, and virtual, event that brought together engineers, planners, city officials, people with disabilities, and others to listen to a keynote speaker on common pedestrian access barriers and innovative ways to address them. Together, groups navigated and evaluated several routes around the city and witnessed directly many of the challenges people with disabilities face in our community.

Video: <u>People with disabilities navigate challenges on city</u> <u>streets</u>.



CCA Transportation and Mobility Committee Chair Barbara Salisbury walks with Liz Peterson from IU Health.

ADA Anniversary Celebration



A family visiting the Monroe County Public Library was pleased to be able to take their children through the Anniversary Celebration that was held outside the Library.

Partnering with organizations that serve people with disabilities, like Monroe County Public Library, Stone Belt, Indiana Institute on Disability and Community, Heartland Association of the American Council of the Blind, and the Youth Self Advocates of Monroe County, helped reach people in the community to celebrate the 31st anniversary of the ADA in July, 2021. This event takes place annually.

Gather 'round the Table: With Us, About Us

In September, a hybrid event provided an opportunity for both online and in-person attendance. Keynote speaker Rosemarie Garland-Thomson, co-editor of the book *About Us: Essays from the Ability Series of the New York Times*, joined the audience on Zoom, while several inspiring CCA volunteers presented plain language versions of their favorite essays from the book. These reflections led to thoughtful questions and discussions about the essays in *About Us*, and about members' steps in developing plain-language versions of its content for people with cognitive, intellectual, and developmental disabilities.

Video: Watch the event's impact on participants



(left to right, top to bottom) Our CCA volunteers who shared their favorite essays, Zoe Waters, Michelle Hahn, Tiba Walter, and Lesley Davis.

Beyond the signature events, CCA promotes several other efforts:

AccessAbility Decal Program

This program, run by the Accessibility Committee, recognizes accessible businesses and provides guidance to businesses to eliminate barriers to accessibility. In the past, they have worked on surveying polling locations, bus stops, schools, and medical offices. While the pandemic made it hard to do surveys, the Committee continues to focus on reviewing accessibility at restaurants, retail establishments, nonprofits, and more. The accessibility survey that is used is in Appendix A.



The AccessAbility decal that is found on doors of businesses and agencies around the city.

Annual Accessibility and Disability Awareness Months

CCA keeps track of numerous events sponsored by organizations concerned with disability and accessibility and informs members and the public. In the month of March the CCA celebrates Disability Awareness Month and in April Accessibility Awareness Month. *Document: Calendar of events*

MALL

A local group of women with physical disabilities (aka "the Wheelie Women") have started a Mobility Aids Lending Library" (MALL) to serve the greater Bloomington community. They realized that many in their network have unneeded canes, crutches, walkers, ankle-foot orthoses (AFOs), rollators, scooters, and wheelchairs taking up space and not being used. They would like to change this by making these mobility devices available to people free of charge to those who cannot afford them or who need them only for a short period of time. The City of Bloomington Council for Community Accessibility (CCA) and the Monroe County Public Library (MCPL) are partnering with them to make this new community service a reality.

To <u>Donate</u>...

For those in Need...

Videos: MALL 1, MALL 2, MALL 3, MALL 4



(I to r) Lesley Davis, Susan Seizer, and Susanne Even (not pictured, Coleman Kavgian), the "Wheelie Women"



Some of the donations to the MALL.

CCA 2021 Goals in Review

Goals are listed with some points on the progress made on those goals.

Goal 1: More engagement between CCA and the Deaf community

- Holly Elkins, Chair, Legislative Committee, Indiana Association of the Deaf, presented at our virtual Breaking down the Barriers event in April 2021.
- Efforts were made to reach out and invite other members of the Deaf community, but thus far no hearing-impaired people regularly attend CCA meetings.

Goal 2: Building permits within Monroe County to comply with ADA requirements and a closer connection to the County

- State Senator Shelli Yoder, who spoke at a CCA meeting where this issue was discussed, said she would follow up on this issue on the state level.
- The Accessibility Committee worked with Monroe County on assessing all County buildings in the City.
 Progress also was made on accessibility of the new City parking garages. Some City departments that
 have not worked closely with the CCA on various issues of accessibility in the past, including
 Engineering, Planning, Parks and Recreation, Economic and Sustainable Development, and Public
 Works, are now consulting CCA more regularly.

Goal 3: Create interconnectivity through the CCA's three signature events with a wider range of groups to create wider diversity

- Members of the public anticipate the three yearly signature events (Breaking down the Barriers, ADA Anniversary Celebration, and Gather 'round the Table) and changing locations and modes of delivery for the events attracted different populations.
- Annual events coordinated and directed by the Transportation and Mobility Committee are gaining in popularity and the CCA has considered making their pedestrian forum or engineering workshop a fourth signature event.

Goal 4: Educate the community about transportation and mobility in Bloomington and its opportunities and challenges

- The Transportation and Mobility Committee provided training on mobility issues for people with disabilities for the City's engineers, planners, other City staff, and Common Council members.
- Progress has been made in developing Accessible Transportation and Mobility Principles (see below)
 with the hope that the Principles are considered for adoption by the City Common Council and that
 might then lead to interest in working on a Complete Streets policy.

Digital Accessibility

What is digital accessibility? Digital accessibility refers to the inclusive practice of removing barriers that prevent interaction with, or access to websites, digital tools and technologies.

Today's world provides a majority of services, social interactions education, healthcare, ecommerce, and employment online. Everyone benefits from using the best practices needed to ensure that online content can be accessed by people of various abilities and needs.

We invite you to learn about web accessibility by visiting the WebAIM, n to Web Accessibility page, by visiting our resources library, and by exploring our 3-Part Simple Survey and Accessibility Bytes page.



Simple Survey and

Perform a simple digital accessibility survey on your webpages or view our quick Accessibility Bytes.

Accessibility in our Community

Learn about the Council for Community Accessibility and how it benefits Bloomington residents and beyond

Goal 5: Develop a digital accessibility program to augment the general accessibility survey program presently in place

With extensive help from IU's ServeIT students, the City has nearly completed a digital accessibility survey. Features of the survey emphasize the need to expand digital accessibility that would result in increased engagement with the disability community.

Resource Library

A digital accessibility explore and learn more about digital accessibility.

Accessibility Bytes

A digital accessibility website mockup

CCA 2022 GOALS

Goal 1: Create interconnectivity through our three main events with a wider range of groups, including the Deaf and mental health communities, people with intellectual and developmental disabilities, and the neurodivergent communities, to increase diversity

Goal 2: Continue physical surveys for the AccessAbility program and be ready in case other local facilities need survey assistance (such as schools, bus stops, polling places, etc.)

Goal 3: Finalize the digital accessibility survey form and market/distribute it to potential surveyors and businesses



The history of the CCA is online.

Goal 4: Complete the work with Health-by-Design and City staff on the Accessible Transportation and Mobility Principles (see below) for the Common Council to consider

Goal 5: Ensure that the Transition Plan addresses the issues of transportation and mobility

Goal 6: Develop a course on the "why" for ADA design for the Engineering Department that will include a field experience for engineers and people with disabilities together

Goal 7: Continue to work with BT Access on paratransit and connect with the new General Manager of **Bloomington Transit**

Goal 8: Develop a summer or fall event that speaks to a current transportation/mobility topic, such as shared streets/greenways

Goal 9: Support the efforts for the development of a Mobility Aids Lending Library (MALL)

CCA Services

Awareness Training

For organizations, businesses, and government employees

Disabilities Awareness Presentations

To schools and religious and civic groups through our Speakers Bureau

Free Consultations

To review building or architectural plans to evaluate accessibility according to Americans with Disabilities Act (ADA) specifications

Workshops for Businesses

On the benefits and responsibilities of complying with the ADA



Long-time member of CCA and Transportation and Mobility Committee Chair Barbara Salisbury reads to children during Disability and Accessibility Awareness Month.

Accessible Transportation and Mobility Principles

The following Principles are being developed by community volunteers in consultation with City staff members in the Community and Family Resources, Engineering, and Planning and Transportation departments. The intent is for the Principles to be conveyed to the administration and the City of Bloomington Common Council for them to determine how they might fit into policy goals.

Accessible Transportation and Mobility Principles For the City of Bloomington

Statement of Purpose

These Accessible Transportation and Mobility Principles seek to guide how the City of Bloomington plans and implements accessible transportation and mobility considerations for persons with disabilities. These Principles are intended to inform city-wide improvements and developments of public spaces so that legislation and infrastructure truly reflect the needs of our diverse community.

Introduction

Persons with disabilities comprise an estimated 11,000 unique individuals within the City of Bloomington—a population that constitutes the largest and most diverse, marginalized demographic group in the City.

Disability is intersectional, affecting people regardless of age, race, gender, sexual orientation, class, or gender identity: any one person may find themselves a part of this community at any stage in their lifetime. Striving for excellent accessibility for people with disabilities also will help other populations to travel independently, including senior citizens and people with children.

Transportation equity is an essential component of healthy, safe, equitable, and sustainable communities. Despite policy mechanisms in place, transportation barriers often interfere with opportunities for people with disabilities to access services, commute to work, live independently, and otherwise fully participate in community life.

Left unexamined, much of the status quo of inequitable transportation access will remain intact. To foster the full potential of our community, we must design and build a safe, convenient, and comfortable transportation network that is accessible to all.

Our intention in the presentation of these Accessible Transportation and Mobility Principles is to center the experiences of people with disabilities, so that everyone may benefit from spaces to thrive and connect with each other.

Accessible Transportation and Mobility Principles

- 1. Adopt Inclusive Processes: Make genuine efforts to involve people with disabilities in transportation design and decisions, construction, maintenance, and operation decisions by seeking meaningful input and sharing decision-making power. Establish an equitable process based on transparency, inclusiveness, respectfulness, and building trusted relationships within the community. A more fully inclusive process would include other people who are historically marginalized, like people of color, women, LGBTQ+, low-income individuals, incarcerated individuals, senior citizens, and many more.
- 2. **Seek Equitable Outcomes:** An equity-based transportation network shall create meaningful access to connect people with disabilities to jobs, schools, housing, health care facilities, grocery stores, mass transit, parks, and other essential services.
- 3. **Pursue Planning:** Update the City of Bloomington's ADA Transition Plan that details how the City will ensure all of its facilities (buildings and roadway assets), services, programs, and activities in the public right-of-way are accessible to all individuals.
- 4. **Prioritize Safe Access:** Design and repair sidewalks, streets, public rights-of-way, and other transportation facilities to prioritize safety and reduce risk for the most vulnerable users--specifically pedestrians and people using bicycles and public transit.
- 5. **Anticipate and Report Impacts:** Evaluate the extent of probable, favorable, and adverse impacts of transportation decisions on people with disabilities. Use the results to continually review and refine the implementation of these Principles. City Departments shall evaluate their practices relative to existing and emergent accessibility and equity standards of their field. Based on the evaluation, departments should develop actionable plans and change practices to

remediate disparities.

ADA STANDARDS AND GUIDELINES

The City is committed to ensuring that all of its new facilities and all of its renovations, including buildings, parks, trails and sidewalks, comply with the ADA. The City also works to ensure accessibility by installing accessibility improvements that go beyond the physical accessibility or sidewalks. Some of its recent efforts include acquiring an evacuation chair to help people with disabilities evacuate the second floor of the Showers building in case of an emergency, installing five

Title II of the ADA requires local governments to maintain a transition plan.

assistive listening devices in the common council chambers, and acquiring two waterproof chairs so that adults and children with disabilities can enjoy the Splash Pad at Switchyard Park.

In 2011, the City's Board of Public Works passed Resolution 2011-99, adopting the proposed Public Right of Way Accessibility Guidelines (PROWAG) as the standards to follow for evaluation, design and construction of infrastructure in the public right of way (see Appendix B for a copy of the resolution). The City will continue to comply with PROWAG in all future projects and renovations.

SFIF FVALUATION

Evaluation of Physical Facilities

Accessibility surveys and audits were done by CCA-trained volunteers and City staff. The <u>facility survey</u> (<u>AccessAbility Decal Form</u>) is available to view and use on the <u>CCA's website</u> and was originally designed by the CCA and the City's ADA Coordinator (see Appendix A). Parks & Recreation staff reviewed all of the parks for accessibility/inaccessibility.

Definition:

Technically infeasible: In the following tables means, with respect to an alteration of a building or a facility, that it has little likelihood of being accomplished because existing structural conditions would require removing or altering a load-bearing member which is an essential part of the structural frame; or because other existing or site constraints prohibit modification or addition of elements, spaces, or features which are in full and strict compliance with the minimum requirements for new construction and which are necessary to provide accessibility.

Assessment of City-owned Parking Facilities

Table 1: Parking Facilities

Туре	Location	Assessment Status	Barrier Elimination
			Status
Parking Lot	E 6th St. & N. Lincoln St.	Compliant	
Parking Lot	W. 4th St. & N.	Compliant	
	Washington St.		
Parking Lot	E. 4th St. & N. Dunn St.	Compliant	
Garage	300 N. Morton St.	Stairway railings don't	Railings are
	("Morton St. Garage")	all have 12" extensions	technically infeasible
		beyond risers;	to fix; elevators will
		elevators have no	have raised indicators
		raised indicator for	by the end of 2022
		up/down buttons	
Garage	W. 7th St. & N. Walnut St.	Accessible space with	Because there are
	("Walnut St. Garage")	no access aisle;	enough accessible
		elevators have no	spaces, the space
		raised indicator for	without an access
		up/down buttons	aisle will be removed;

Туре	Location	Assessment Status	Barrier Elimination		
			Status		
			elevators will have		
			raised indicators by		
			the end of 2022		
Garage	W. 4th St. & N. College	Compliant			
	Ave. ("4th St. Garage")				
Garage	("Trades District Garage")	Compliant			



Public Works Director Adam Wason places an AccessAbility decal on the Trades District Parking Garage.

Assessment of City-owned Buildings

Table 2: Buildings

All buildings that have no assessment were found to be compliant. All buildings have been surveyed or reviewed in the past two-and-a-half years.

Name	Location	Assessment and Barrier Elimination Status					
Allison-Jukebox	349 S.	Bathrooms were remodeled and accessible features were improved,					
Community	Washington	including doors and entrance area for privacy (2017).					
Center	St.	Added accessible entry ramp to front of building (2019).					
		 Outdoor railing along new accessible ramp needs to extend 12" beyond ramp at the bottom. Railings are technically infeasible to fix (to replace the railings to extend out would create a secondary safety issue as they would protrude too far into the path of travel and thus require a full remodel, cost prohibitive for this small issue). 					
Animal Shelter	3410 S.						
	Walnut St.						
Banneker	930 W. 7 th	Exterior door handles aren't able to be opened with a closed fist; Handrails					
Center	St.	don't all have 12" extensions beyond risers; Restroom doors on the ground					
		floor have door handles on the inside that can't be opened with a closed					

Name	Location	Assessment and Barrier Elimination Status						
		fist. Door handles will be replaced by Summer of 2023; Railings are						
		technically infeasible to fix (see above	· · · · · · · · · · · · · · · · · · ·					
Bloomington Fire Department Station 2	210 S. Yancy Ln.	Needs signage indicating the accessible entrance; restrooms need accessible signage; accessible parking is not striped correctly.	For all of the fire stations, despite the limited amount of the public coming to these buildings, their current condition, the plans for new					
Bloomington Fire Department Station 3	800 N. Woodlawn Ave.	Path to front entrance is a step, so needs a ramp; exterior door have knobs and need to be levers; restroom doors are too narrow and room is not 5' x 5', no grab bars, paper towel dispenser is too high, toilet paper dispensers aren't correct height, no accessible signage; accessible parking is not striped correctly.	buildings to take their place as soon as financially feasible, and the cost of most of the fixes, they <i>are</i> open to the public for tours and are designated Safe Spaces. To mitigate the issues, we will be offering all fire station employees a brief training to ensure that they do their best to accommodate anyone with a disability.					
Bloomington Fire Department Station 4	2201 E. 3 rd St.	Path of travel needs signage to indicate the accessible entrance; exterior door can't be a knob; restroom doors are too narrow and room is not 5' x 5', no grab bars, paper towel dispenser is too high, toilet paper dispensers isn't correct height, no accessible signage; accessible parking is not striped correctly.						
Bloomington Fire Department Station 5	1987 S. Henderson Ave.	Restroom doors are too narrow and room is not 5' x 5', no grab bars, paper towel dispenser is too high, toilet paper dispensers aren't correct height, no accessible signage; accessible parking is not striped correctly.						
Bloomington Police Department Administration Bloomington Police Department	220 E. 3 rd St. 245 W. Grimes							
Sub-Station Cascades Golf Course Clubhouse	3550 N. Kinser Pike							

Name	Location	Assessment and Barrier Elimination Status
Frank Southern	1965 S.	Bleachers are technically infeasible to fix, but Parks & Recreation is
Ice Arena	Henderson	building a platform area for wheelchair users. All other barriers, including
	St.	parking lot restriping and signs, were addressed
Showers City	401 N.	
Hall	Morton St.	
Switchyard	1601 S.	
Park Pavilion	Rogers	
Twin Lakes	1700 W.	
Recreation	Bloomfield	
Center	Rd.	

Assessment of City-owned Parks and Trails

The City's Parks and Recreation Department strives to exceed its obligations under the ADA. The department regularly surveys its facilities to make sure that they are accessible, and when it finds barriers to accessibility in possible violation of the ADA, it implements plans and budgets for removing those barriers as quickly as possible. Parks and Recreation employs an Inclusive Recreation Coordinator who makes sure that its programs are as accessible as possible. Anyone with a question about accessibility at a Parks property or event should contact the Parks and Recreation Department. The site conditions were updated based on site visits in the summer of 2022. A list of all parks and trails locations are in Appendix C.

Table 3: Parks and Trails

Park	Assessment and Barrier Elimination Status							
B-Line Trail	3.1 mile hard surfaced recreational trail, parking lot, site amenities (benches, tables,							
	fountains) are all accessible.							
Bloomington	2 mile crushed stone surface recreational trail is technically infeasible to make accessible.							
Rail Trail	Future potential to build accessible trail next to Rail Trail dependent on funding (no							
	established timeline yet).							
Broadview Park	Fully accessible shelter and playgrounds (2), site amenities.							
Bryan Park	Picnic shelters (3), playgrounds (3), parking lots (6), swimming pool, restrooms, stream							
	bridges (2), south of stream paved fitness trail, site amenities are all accessible.							
	2022 completed the following:							
	 Perimeter trail project improving condition of accessible path and widening it in locations. 							
	Will create a new accessible connection to the North Shelter (previously not accessible).							
	Improving path/road interactions by adding detectable warnings on three new curb ramps.							
	Trail, north of stream, and bridge are technically infeasible to make accessible.							
Building &	Basketball courts (5), restrooms, playgrounds (2), shelters (2), perimeter walking trail,							
Trades Park	parking lot area all accessible.							
	Planned for Fall 2022:							
	Replaced several cracked sidewalk panels along Building Trades Park. The plan is to look							
	at holistic fixes, including a ramp that does not meet ADA specs, to the park design as part							

Park	Assessment and Barrier Elimination Status
	of a later stage of the hospital redevelopment, ~2024, to eliminate the need for that
	separate ramp altogether.
Butler Park	Playgrounds (2), parking lot, restrooms, basketball court are all accessible.
	Paved walking trail is too steep, so technically infeasible.
Cascades Park- Lower	Sycamore Shelter, Waterfall Shelter, Sycamore Parking Lot, 1.5+ miles of paved trail, 700+ feet of accessible boardwalk are all accessible.
	Hiking trails and some areas on the west side of the creek near the southern end of the park (rugged terrain, inaccessible narrow bridges) are technically infeasible to make accessible.
	Completed in 2022:
	• Created 750 feet of boardwalk to create accessible path to waterfall.
	Added .25 new miles of paved trail and 400 new feet of sidewalk to improve access to Waterfall Shelter and improved creek access/interaction.
	Created accessible connections to Waterfall Shelter (none existed).
	• Removed a cable causing issues with accessibility to get from the Sycamore Parking lot
	to the trail; replaced with a bollard. • Corrected issues with soap dispenser heights in the restrooms for accessibility.
	Added four new accessible parking spots for use of the Waterfall Shelter.
	Improved pedestrian crosswalk across Old 37 (mitigated dangerous drop off at edge of
	crosswalk end).
Cascades Park-	Shelter, playground, site amenities are all accessible.
Upper-Lions	
Den	
Cascades Park-	Basketball court, parking, site amenities are all accessible.
Upper-Skate	
Park	
Clear Creek Trail	Trailhead parking lots (3), site amenities, 2.3 mile hard surfaced recreational trail are all accessible.
Crestmont Park	Parking lot, basketball courts, playground (1), site amenities are all accessible.
	Shelters and disc golf course are technically infeasible to make accessible. Completed in 2020:
	Installed new playground and updated pour-in-place rubber surfacing and new concrete walks/ramps for improved accessibility.
Ferguson Dog Park	Parking, access path to fenced dog area, site amenities are all accessible.
Goat Farm	Undeveloped park property.
	Any future development will be accessible.
Griffy Lake	Parking, boat rental, boat dock, trails, fishing pier, and causeway walkway are all
Nature	accessible.
Preserve	Trails are technically infeasible to make accessible. 2022:
	Installed a .25-mile accessible trail along the western edge of the causeway.

Park	Assessment and Barrier Elimination Status
	Created sidewalks between the parking lot and new accessible trail/fishing pier (further)
	improvements planned for 2023/2024).
	Created an accessible fishing pier with ramp access.
Highland Village	Parking, shelter, basketball courts, playground, paved walking trail, site amenities are all
Park	accessible.
Jackson Creek Trail	0.6 mile hard surfaced recreational trail, site amenities are all accessible.
Leonard Springs	Hiking trails are technically infeasible to make accessible.
Nature Park	Thing trails are technically infeasible to make accessible.
Miller-Showers	Parking, observation pier, 0.5 mile paved walking trail, site amenities are all accessible.
Park	Tarking, observation pier, 0.5 mile paved walking trail, site amendes are all accessible.
Olcott Park	Parking, woods trail, shelter, playground, restroom/concession building, site amenities
	are all accessible.
	Trail to Sherwood Oaks Park is technically infeasible to make accessible due to slope.
Park Ridge Park	Tennis courts, shelter, basketball courts, playground, site amenities are all accessible.
Peoples Park	Sidewalks, site amenities are all accessible.
RCA Park	Parking, tennis courts, basketball courts, shelters (2), restroom, playground, north
	walking trail, site amenities, south walking trail, hiking loop trail are all accessible.
	Completed in 2021:
	• Improved .7-mile loop trail with new asphalt and upgraded and widened bridges at
	creek crossings for better accessibility.
	Added an accessible port-o-let to pickle ball courts for winter months.
Rogers Family	Jackson Creek Trail is accessible through the park. Paved trail continues but does not
Park	make full loop currently.
	Planned project for Fall 2022 will add approximately .6 more miles of accessible trail,
	improving informal trail on the southwest side of the park, and adding six new accessible
	parking spots. The mowed trails through the prairie are technically infeasible to make
	accessible.
Schmalz Farm	Playground, shelter, site amenities, pedestrian entrance are all accessible.
Park	Cidovalle plane site amonities are all accessible
Seminary Park	Sidewalks, plaza, site amenities are all accessible.
Sherwood Oaks Park	Parking, tennis courts, playground, site amenities are all accessible. Shelter and basketball court are technically infeasible to make accessible. But in Fall 2022,
Park	there is a plan to address floodplain & sidewalk issues that periodically make sidewalk
	inaccessible/accumulate mud and debris.
Southeast Park	Parking, tennis courts are all accessible.
30dtiled3t i dik	Completed Summer 2022:
	Asphalt repairs were done for a degraded area where it has become inaccessible
	(between parking lot and tennis courts).
Switchyard Park	Stage, Restrooms, Sports Courts, Dog Parks, Playground, Shelter, Spray Pad are all
	accessible.
	In 2021:
	Purchased two water chairs for use at the spray pad.
	the second commence and are also also be an in-

Park	Assessment and Barrier Elimination Status
Twin Lakes	Parking, ballfields, playground, restrooms, concessions, site amenities are all accessible.
Sports Park	Perimeter soft surface walking rail is technically infeasible to make accessible.
'	Completed in 2022:
	Front desk renovation with accessible counter
	Braille signs for bathrooms
	Van accessible signage
Waldron, Hill,	Stage and paver audience area, fountain area, and areas around playground are all
and Buskirk	accessible. When playground is constructed accessible elements and surfacing are
Park	included.
	Completed in 2019:
	Replaced lawn (and mud) with accessible pavers.
	Completed in 2022:
	New playground includes large area of unitary rubber surface for better accessibility and
	additional accessible play elements.
Wapehani	Parking, mountain biking trails are technically infeasible to make accessible.
Mountain Bike	
Park	
Winslow Sports	Parking, ballfields, playground, restrooms, concessions, soft surface fitness trail are all
Park	accessible.
Winslow	Parking, basketball courts, playground, shelter, garden plots, site amenities are all
Woods Park	accessible.
	Hiking trails and the Community Orchard are technically infeasible to make accessible.
	Completed in 2021:
	• Installed a new playground with accessible elements at Winslow Woods. Made major
	repairs to accessibility of path.
	Completed in 2022:
	Addition of an accessible sidewalk to the Community Orchard.



Lower Cascades now has an accessible path to the waterfall

Hiking, mountain biking, soft-surface walking, and mowed trails due to rugged terrain or technical infeasibility to make accessible are not listed above.



Griffy Lake Fishing Pier is now accessible.

Public Right of Way Data

The City of Bloomington uses many different strategies to remove barriers to accessibility in the public-right-of-way. These include identifying and repairing barriers as identified by our sidewalk and curb ramp assessments, responding to citizen complaints, and removing barriers as part of new construction or resurfacing projects. Currently in 2022, the COB Street Division is conducting a citywide assessment that will determine the current condition of streets, sidepaths, sidewalks, and accessible curb ramps. This project builds upon a similar effort that was last performed in 2017 by Public Works with the support of the Office of Innovation and will update the now five-year-old condition data for these important transportation assets.

The Board of Public Works approved a contract with the Infrastructure Management Services (IMS) Company in September of 2021 to undertake this project. Condition data and a variety of associated infrastructure metrics will be collected via a crew in a vehicle that incorporates Light Detection and Ranging (LIDAR) technology. LIDAR is more time-efficient than visual data collection alone and allows for real-time data collection while providing more uniform and accurate reporting.

The collected street pavement data will be utilized to update the current Pavement Condition Index (PCI) ratings for all of the City's 237 miles of public use streets. Staff will use these updated PCI ratings to prepare targeted improvements during the development of the City's annual paving schedule. An updated asset condition picture for the 29 miles of sidepaths and 236-mile-long sidewalk network, plus associated Americans with Disability Act compliant accessible curb ramps, is another major component of this project.

This data will be utilized to directly assist in administering the City's Sidewalk Repair Assistance Program, as well as to better target maintenance activities, identify areas of concern, and provide budget planning and direction for future non-motorized infrastructure improvements. It will allow the City to better plan and budget for maintenance and future improvements for both our motorized and non-motorized transportation networks.

The project began in April 2022 and data collection is on schedule to be completed by the end of September 2022. A finalized condition data summary and statistics report is expected to be delivered by IMS in early 2023. The finished report will be available to the public on the B-Clear Open Data Portal, along with a host of other Street Division operations data and metrics, which can be found at data.bloomington.in.gov/.

The figures below are for work done by the departments of Public Works and Engineering between 2016-2021. None of the figures include work done by developers.

Definitions:

Sidewalks: The part of a street between the curb lines, or the lateral lines of a roadway, and the adjacent property lines intended for the use of pedestrians (I.C. 9-13-2-167)

Multiuse Path: A type of sidewalk designed primarily for use by pedestrians, persons riding bicycles, and persons using coasters for transportation and recreation purposes that is physically separated from motor vehicle traffic and within a highway right-of-way or adjacent easement (BMC 15.04.057)

Multiuse Trail: A facility designed primarily for use by pedestrians, persons riding bicycles, and persons using coasters for transportation and recreation purposes that is physically separated from motor vehicle traffic, has

all the same operational requirements of a sidewalk, and is a public facility not within a highway right-of-way or adjacent easement (BMC 15.04.058)

Table 4: Public Right of Way Data

	2016	2017	2018	2019	2020	2021	2022	2023	2024	2025
Sidewalks New (linear feet)	3105	2885	2295	2095	2310	1505	2000	2000	2000	2000
Sidewalks Repaired/Replaced										
(linear feet)*	7817	5898	6921	8918	8360	7343	8000	8000	8000	8000
Multiuse Path New (linear										
feet)	9522	0	1780	2510	13315	4640	3600	7200	0	0
Multiuse Path										
Repaired/Replaced (linear										
feet)	0	0	0	50	0	160	0	0	0	0
Trail New (linear feet)	1700	0	255	0	0	0	0	3300	0	0
Sidewalk Trip Hazards										
Repaired** i.e., sidewalk										
grinding (linear feet)	***	***	749	0	7400	3861	****	****	****	****
Sidewalk Trip Hazards Saw										
Cut (number of)	***	***	179	0	2272	1112	1000	1000	1000	1000
ADA Curb Ramps Installed										
(number of)	114	191	137	208	174	227	200	200	200	200
Traffic Signals New/Replaced										
(number of)	2	2	1	2	1	3	2	2	2	2
Audible Pedestrian										
Signals****	-	-	-	-	-	-	6	6	6	6

2022-2025 figures are estimates.

- * 2019-2021 includes sidewalk repaired via Sidewalk Repair Assistance Program
- ** Sidewalk trip hazards categories refer to sidewalk grinding.
- *** The program to fix sidewalk trip hazards wasn't started until 2018.
- **** Determined after hazards are fixed.
- ***** Thus far, 58 Audible Pedestrian Signals (APS) in Bloomington have been installed. The plan is to install four more APS each year, in addition to installing them on all new and upgraded traffic signals.

Estimated Costs

The City of Bloomington estimates the cost of sidewalk reconstruction at \$1 million for a half mile of new sidewalk, \$7,000 for ADA ramps per intersection corner (\$15,000 if it includes bump outs), and \$400,000-500,000 per signalized intersection modernization.

Funding Sources

A variety of local, state, and federal sources of funding are available to remove the sidewalk and curb ramp access barriers identified in this Transition Plan. These sources include, but are not limited to, those listed in Table 5.

Table 5. Eligible Funding Sources for Accessibility Upgrades in the Public Right of Way

Funding Source	Туре
General Funds	Local
Tax Increment Finance Districts (TIF)	Local
Alternative Transportation Fund (ATF)	Local
Community Development Block Grants (CDBG)	Federal (HUD)
Surface Transportation Program (STP)	Federal (FWHA)
Highway Safety Improvement Program (HSIP	Federal (FWHA)
Transportation Alternative Program (TAP)	Federal (FWHA)
General Obligation (G.O.) Bonds	Local
Cumulative Capital Development	Local
Motor Vehicle Highway	State
Local Road & Street	State

Modifications and New Construction

Since 1995, the City of Bloomington has included pedestrian facilities in almost all of its public improvements, with very few exceptions. For new construction projects, the City adheres to the proposed Public Right of Way Accessibility Guidelines (PROWAG) for all pedestrian facilities included in our projects. In 2011, the Bloomington Board of Public Works formally adopted the PROWAG as our design standard at the request of the Engineering Department.

Improvements to the right-of-way such as repaving (mill and fill, overlay, etc.), traffic signal modernization, sidewalk improvements and repairs, et al., require the City to update pedestrian facilities to meet ADA specifications. Therefore, the City's policy for paving operations is to update curb ramps at intersections with public streets and public alleys where sidewalks exist to the maximum extent feasible.



A different approach to an accessible curb ramp on S. Washington Street between 3rd and 4th Streets.

For traffic signal modernization projects, the City's policy, in addition to bringing existing curb ramps into compliance with ADA, is to include signal equipment such as pedestrian signal heads (the red, yellow and green light signals at a signal-controlled intersection), audible pedestrian signals, pushbuttons, and other features specified in PROWAG to the maximum extent feasible.

In addition, construction began in 2022 on the City of Bloomington's Crosswalk Improvement Project, a federally funded project that will construct improved crosswalks at three different intersections. The project was prioritized by the Bloomington-Monroe County Metropolitan Planning Organization (BMCMPO) to receive \$494,005 in Highway Safety Improvement Program (HSIP) funding for up to 90% of construction costs. The Highway Safety Improvement Program is a core Federal-aid program with the purpose to achieve a significant reduction in traffic fatalities and serious injuries on all public roads. The City's federally funded Crosswalk Improvements Project has entered the construction phase at the following intersections: 3rd & Grant, 11th &

Blair, and Patterson & Isaac. Improvements included marked crosswalks, accessible curb ramps, warning signs, flashing beacons, a median refuge island, curb bulb-outs, and other traffic calming features.



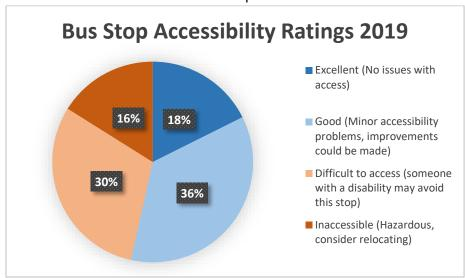
Crosswalk Improvement Process project at 3rd and Grant Streets where new accessible curb ramps were installed.

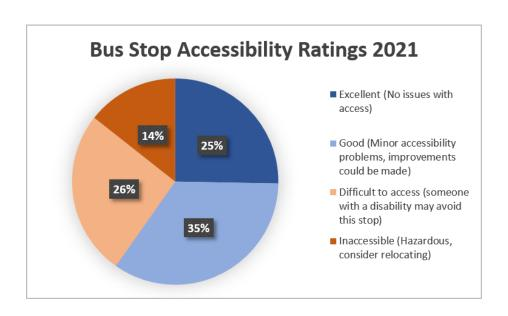
Yearly Schedule

Accessibility improvements will be achieved each year in coordination with the construction of capital facilities, street repaving projects, and traffic signal modernizations.

Sidewalk/Path Improvement for BT Stops

Part of the Recover Forward funding, Bloomington Transit worked to improve accessibility to Bloomington Transit (BT) bus stops. The stops were chosen based on BT's 2019 accessibility inventory, a comprehensive bus stop assessment and inventory that evaluated and rated each bus stop according to ADA and accessibility guidelines. Operationally, they added six new bus stops, improved 22 bus stops from a rating of "Difficult to access" to "Good" or "Excellent," and improved eight bus stops from a rating of "Good" or "Excellent." See the pie charts below that indicate an 11% increase of bus stops rated "Excellent" or "Good."





Document Accessibility for City Website and Digital Distribution

In 2021, the City's Information and Technology Services Department developed and provided training for Document Accessibility for City Website and Digital Distribution. Besides the training and a video, there is a checker on how to make sure your documents (Word, Acrobat, and Google Docs) are accessible and a Web Accessibility Checklist (see Appendix D).

PUBLIC INPUT

The City provided the following opportunities for individuals and community organizations to comment on this Transition Plan:

- Public notice of a public comment period via a City press release (September 9-30, 2022)
- Document made available on the City's website
- Document made available at the Monroe County Public Library
- Presentation and discussion with the City of Bloomington Council for Community Accessibility on September 26, 2022
- Presentation and discussion with the City of Bloomington Bicycle and Pedestrian Safety Commission on October 10, 2022
- Presentation and adoption by City Council on October TBD, 2022

CONTACT

This document is online at LINK

For more information, contact the ADA Coordinator or Council for Community Accessibility staff liaison.

Barbara E. McKinney

812-349-3429; human.rights@bloomington.in.gov

Michael Shermis

812-349-3471; cca@bloomington.in.gov

APPENDICES:

Appendix A: AccessAbility Decal Survey

Appendix B: PROWAG Resolution

Appendix C: Sidewalk/Path Improvements for BT Stops

Appendix D: Web Accessibility Checklist Appendix E: ADA Grievance Procedure Appendix F: ADA Complaint Form

Appendix G: City Council Resolution



AccessAbility Decal Program SCREENING FORM

www.bloomington.in.gov/cca

PLEASE NOTE: You must submit Screening Form results online at

bloomington.in.gov/AccessAbility.

This form is only a basic guide for evaluation purposes, and is not a substitute for state and federal accessibility standards.

FA	CILITY NAME:	SCREENING DATE:	
STF	REET ADDRESS:		
CI ⁻	TY, STATE, ZIP:	PHONE:	
BU	SINESS CONTACT:	CONTACT EMAIL:	
SU	RVEYOR(S):		
SU	RVEYOR PHONE:	SURVEYOR EMAIL:	
	ease use this checklist to document your scoorted.	reening. Photos may also be submitted online to documer	nt the findings
	5. Parking		
1.	 Is there dedicated parking for the facility to "Path of Travel." 	? (parking over which the facility has control) If No, skip	Yes O No O
	a. If yes, how many total spaces are ther	re?	
	b. How many accessible spaces are ther	re?	
	c. Of those spaces, how many have upri	ght signs saying they are accessible spaces?	
	d. How many van accessible spaces are	there?	
	e. Of those van accessible spaces, how Accessible"?	many have upright signs saying they are "Van	
	f. Do all the accessible spaces have a str aisle)?	iped access aisle (two spaces may share a common	Yes O No O N/A O
	g. Are the aisles at least 5 feet wide?		Yes O No O N/A O
	h. Is the width of each van accessible sp	ace plus adjacent access aisle equal to at least 16 feet?	Yes O No O N/A O
2.	. Is the accessible parking on the closest (and/or safest) route to the accessible entrance?	Yes O No O N/A O
3.	. If there is a garage entrance, is it 8' 2" (98	3") vertical clearance?	Yes O No O N/A O

COMMENTS ABOUT PARKING (attach photo if ambiguous):		
Provided Accessible Parking Spaces Handout (only if there is an issue and the organization expresses interest in change)?	Yes O No O	N/A O

5 PATH OF TRAVEL (TO GET TO ENTRANCE, COMMON AREAS, ETC.)		
1. Is there a clear, accessible path of travel from parking to the facility entrance?		Yes O No O N/A O
2. Are there ramps and curbcuts (If No or N/A, skip to #6)\$	Yes O No O N/A O
a. Measure the length of each ramp/curbcut.	b. Measure the height of each ramp/curbcu	ut at its highest point.
A inches	A inches	
B inches	Binches	
C inches	Cinches	
3. Are ramps/curbcuts where the slopes begins and end	s at least 36" wide?	Yes O No O N/A O
4. Is any ramp longer than 6'? If No, skip to #5.		Yes O No O N/A O
a. If yes, does it have railings 34" to 38" high?		Yes O No O N/A O
5. Is any ramp longer than 30 feet? If No, skip to #6.		Yes O No O N/A O
a. If yes, are there landings at least 5' x 5' every 30' of length?		Yes O No O
6. Are there uneven areas along the path of travel, more than ½"?		Yes O No O N/A O
7. Is the path of travel clear of protruding objects between 27" and 80" from the ground?		Yes O No O N/A O
8. Is there a slope along the path of travel that is problem	natic? If so, comment or add photos below?	Yes O No O N/A O
COMMENTS ABOUT PATH OF TRAVEL (attach photo if ambiguous):		

Please use this checklist to document your screening. Photos may also be submitted online to document the findings reported.

FOR THE ACCESSIBLE ENTRANCE: EXTERIOR 1. If there is more than one public entrance to a facility, is it clear (by signage or observation) which is the accessible entrance? 2. a. Is the exterior door an unobstructed, non-revolving, hinged door which can be opened with a closed fist (or automatically) and has an opening at least 32" wide? If no, indicate problem(s) in the Comments section. Yes O No O Yes O No O

b. Measure the height of the door threshold in inches	
c. Is the edge of the threshold beveled (like a tiny ramp)?	Yes O No O N/A O
3. If there is a vestibule, is there at least 5' clearance between doors?	Yes O No O N/A O
4. The door feels like it might be hard to open for a person with disability or a senior.	Yes O No O N/A O
FOR THE INTERIOR DOORS OPEN TO THE PUBLIC	
5. a. If there are interior doors (not including the bathroom doors), are they unobstructed, non-revolving, hinged, easily opened with a closed fist and with an opening at least 32" wide? If No,	
indicate inaccessible door location(s) and the problems in the Comments section. If N/A, skip to #6.	Yes O No O N/A O
b. If there is a threshold, measure the height in inches	
c. Is the edge beveled (like a tiny ramp)?	Yes O No O N/A O
6. The door feels like it might be hard to open for a person with disability or a senior.	Yes O No O N/A O
COMMENTS ABOUT DOORS (attach photo if ambiguous):	
Provided Door Poundage Guidelines Handout (only if there is an issue of a door seeming particularly	
heavy and hard to open and the organization expresses interest in change)? If there is an issue, we will come and use the door poundage gauge to formally measure the opening force.	Yes O No O N/A O

LELEVATORS, STAIRS, & RAILINGS	
1. How many levels owned by this business and open to the public are there?	
One Two Three or more (If One, skip to "Common Areas.")	
2. Are all levels open to the public accessible by ramp or elevator?	Yes O No O
3. Is there an elevator (If No, skip to "Common Areas.")?	Yes O No O
4 . If there are elevators, are controls no higher than 48", closed fist operable, marked with raised characters and Braille? If no, indicate problem(s) in Comments section.	Yes O No O
a. Do elevators have both visual and audible floor indicators and Braille floor indicators on the exterior frame of the elevator on each floor? If no, indicate problem(s) in Comments section.	Yes O No O
5. Are there interior ramps? If No, skip to #6.	Yes O No O
a. Do any ramps along the path(s) of travel exceed 6' in height, or 72" in length?	Yes O No O
b . If yes, are there firm and stable handrails on both sides, parallel with the ground surface, with continuous grippable surfaces between 34" and 38" above ramp surface, and extending at least one foot beyond ramp, with a rounded end? If no, indicate the problem(s) in Comments section.	Yes O No O

c. If yes, are there landings at least 5' x 5' every 30' of length?	Yes O No O
6. Are there flights of stairs accessing the public areas? (If No, skip to "Common Areas.")	Yes O No O
a. If yes, are there firm and stable handrails on both sides, with continuous grippable surfaces between 34" and 38" above stair? If no, indicate the problem(s) in Comments section.	Yes O No O
b. At the top of stairs, do all handrails extend at least one foot beyond the top riser, parallel with the ground surface?	Yes O No O
c. At the bottom of stairs, do handrails extend at the slope of the stair flight for a horizontal distance at least equal to the depth of one step?	Yes O No O
COMMENTS ABOUT ELEVATORS, STAIRS, & RAILINGS (attach photo if ambiguous):	

5. COMMON AREAS (INTERIOR AND EXTERIOR)	
1. Are the aisles at least 36" wide?	Yes O No O N/A O
2. Are the aisles free from protrusions that stick out more than four inches into the aisle between the height of 27" to 80"?	Yes O No O N/A O
3. Is a service counter necessary for transactions? If no, move to #5, but please include a comment on how staff accommodates a person's needs.	Yes O No O N/A O
4. a. If there is a service counter, measure the height in inches at the lowest point.	
4. b. If there is a service counter, measure the width in inches	
5. Is the credit card machine less than 48" high? If you notice any other problem (touch screen, visibility issues, etc.), please mention them in the Comments section below.	Yes O No O N/A O
	Yes O No O N/A O
6. Are seating/tables fixed? If N/A, skip to "Public Restrooms and Drinking Fountains."	Both fixed and not fixed O
7. Is there an outdoor dining area? If No, skip to "Public Restrooms and Drinking Fountains."	Yes O No O
a. Is it on the same level or ramped?	Yes O No O
COMMENTS ABOUT COMMON AREAS (attach photo if ambiguous):	

Please use this checklist to document your screening. Photos may also be submitted online to document the findings reported.

5. Public Restrooms and Drinking Fountains	
1. Are there public restrooms used by the business customers? (If No, skip to #2)	Yes O No O
a. Is there accessibility signage (raised lettering, international symbol of accessibility) near the restroom?	Yes O No O
b. Is the width of the door opening at least 32" or more? If "No", measure the width in inches	Yes O No O
c. For the bathroom doors, are they unobstructed, non-revolving, hinged, easily opened with a closed fist and with an opening at least 32" wide? If No, indicate inaccessible door location(s) and the problems in the Comments section.	Yes O No O
d. If there are multiple floors open to the public, is there one accessible restroom per floor?	Yes O No O N/A O
e. Is the restroom/stall at least 5' x 5' (measured wall to wall)?	Yes O No O
f. Are there grab bars at the back and side of the toilet?	Yes O No O
g. Is the distance from the floor to the operable part of the following fixtures the appropriate measurement? If no, measure the distance:	
Paper towel dispenser (should be 48" or less)	Yes O No O
Soap dispenser from floor (should be 48" or less)	Yes O No O
Reach across sink to soap dispenser (should be 25" or less)	Yes O No O
Knee clearance from floor to bottom of sink (should be at least 27")	Yes O No O
Hand dryer (should be 48" or less)	Yes O No O
h. Does the sink have levers (not knobs)? If the sink has something other than levers or knobs (such as automatic sensors or push buttons), describe them in the comments.	Yes O No O Other O
i. Is the toilet paper dispenser between 15" and 48" from the ground?	Yes O No O
j. Is the toilet paper dispenser no farther than 9" in front of the toilet?	Yes O No O
2. If there is a drinking fountain, is one of the spouts no higher than 36", measured from the floor to the spout outlet?	Yes O No O N/A O
COMMENTS ABOUT PUBLIC RESTROOMS AND DRINKING FOUNTAINS (attach photo if ambiguous):	

Customer Service and Employment	
1. Does staff receive information during orientation on how to serve customers with disabilities?	Yes O No O

2. Does the business want assistance in obtaining materials in alternative formats for people with visual disabilities (Guidelines for Preparing Menus in Large Print)? Output Description:	Yes O No O N/A O
3. Does the business want assistance in obtaining materials to assist customers with disabilities (Disable Disrespect- A thoughtful guide for your words and actions)?	Yes O No O
COMMENTS ABOUT CUSTOMER SERVICE AND EMPLOYMENT:	

5 GENERAL COMMENTS	
Are there any barriers to accessibility at the facility?	Yes O No O Maybe O
COMMENTS ABOUT THE FACILITY IN GENERAL:	

To submit your Screening Form results, go to www.bloomington.in.gov/AccessAbility

RESOLUTION 2011-99 BOARD OF PUBLIC WORKS Accessibility Guidelines

Whereas, the City of Bloomington is updating the ADA Transition Plan; and

Whereas, to complete the revision, public infrastructure must be evaluated against criteria to determine compliance and barriers; and

Whereas, the United States Access Board has provided Public Right Of Way Accessibility Guidelines specific to pedestrian circulation in public rights of way (hereafter, PROWAG); and

Whereas, the Federal Highway Administration has identified PROWAG as best practices for accessible design for public rights of way.

Now, Therefore, Be it resolved that the Board of Public Works adopts the PROWAG for evaluation, design, and construction of infrastructure in the public right of way.

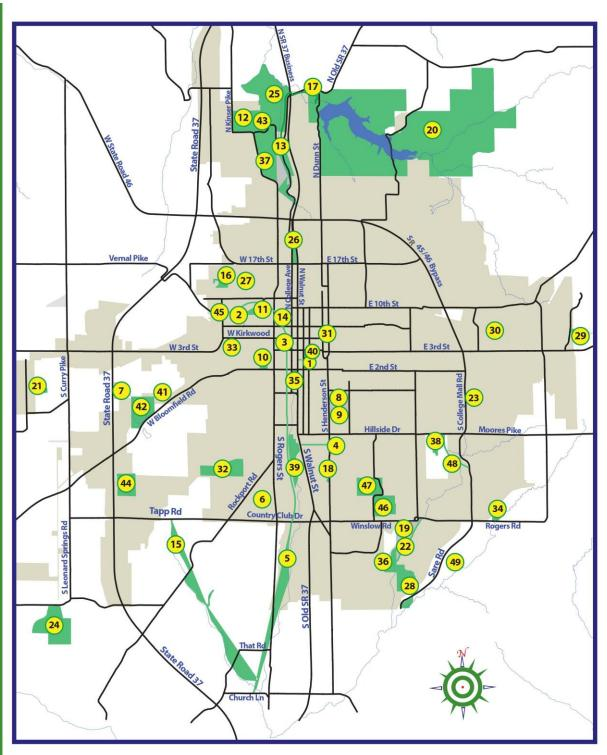
BOARD OF PUBLIC WORKS

Charlotte Zietlow, President

James McNamara

Dr. Frank N. Hrisomalos

Date: 9/27/1/



*Playground at The Waldron, Hill and Buskirk Park temporarily closed for construction.

FACILITIES (restrooms and rental space available in all facilities)	/8	BENNING	PICH(ES/OUNT)	SEASO 181 ES	POPTA LA REST	PARTIC MIS TO	UNGOTRAIL	ACCEPTED TO	SHELLER BALL	5/11/00	BASCHOU	BALFIERIO	POLIFICOSOUR	FINISORI	PUSS 55/17	LIGHT ART TONG	ELECTIFICATION OF THE PROPERTY
1 Allison-Jukebox Community Center 351 S. Washington St. • 349-3731 (see page 4)	•				•			•								• •	
2 Banneker Community Center 930 W. Seventh St. • 349-3735 (see page 5)	•							•			•					• •	
9 Bryan Park Pool 1020 S. Woodlawn Ave. • concessions (open seasonally)	•	•	•	•				•								• •	
12 Cascades Golf Course 3550 N. Kinser Pk. • 349-3764 (see page 6)	•	•	•		•	•	•	•	•							• •]
14 City Hall/Showers Common 401 N. Morton St. • 349-3700 (open M–F, 8 a.m.–5 p.m.)		•													•		
18 Frank Southern Ice Arena 2100 S. Henderson St. • 349-3740 • concessions (see pages 10–13)	•	•	•		•			•								•]
27 Mills Pool 1100 W. 14th St. (open seasonally)		•	•		•			•								•]
41 Twin Lakes Recreation Center 1700 W. Bloomfield Rd. • 349-3720 • concessions (see pages 12–13)	•	•	•		•			•			•		•	•		•	

41	Twin Lakes Recreation Center 1700 W. Bloomfield Rd. • 349-3720 • concessions (see pages 12	2–13)	•	• •		Ш	•	Ш	•		Ш	•	•			•	•	
TRAILS (many parks below also have trails)																		
3	B-Line Trail 3.1-mile trail between Adams St. and Country Club Dr.	29.3	•		•	•			•					9		•		
4	B-Link .32-mile trail between Henderson St. and Walnut St.	1.17				П			•		П			П		П		
5	Bloomington Rail Trail 2.0 miles. Trailhead at W. Country Club Dr. Gravel surface.	63	•	•		П	•			Т	П					П		
13	Cascades Park Trail 1.4 miles. Trailheads at Sycamore Shelter and Lions Den Shelter.		•	•		П			•		•			П		П		
15	Clear Creek Trail 2.4 miles. Trailheads at W. Tapp Rd., That Rd., and Church Ln. between S. Rogers St. and S. Old SR 37.	22		•		•			•							П		
49	Creek's Edge Trail .6 mile in Creek's Edge neighborhood off Sare Rd.					П										П		
22	Jackson Creek Trail . 6 mile. Through Goat Farm between Sherwood Oaks Park and the High, Winslow, and Rogers roundabout.	32.5	•	•		П	•	П	•		П				Т	П		
48	Renwick Trail Southeast Park, 1600 Sycamore Ct. to Sare Rd.	.3				П	•		•									

			/	MAIN	5	2000		//	1	//	1/	1	COURT	Somo!	1/2	5
		- /	We for	5/3	\ <u>*</u>		6/2	3/2		5	2/5			3/8	15%	W. W.
PARKS (see page 18 for shelter and ballfield rental information)	ACP.C.	DRIVE			3/0						TAKE OF	25/2				
6 Broadview Park 704 W. Graham Dr.	1		• •	Ť	Ĥ	•	Ť		•	•		П		ĺΪ	Ť	Ť
7 Brown's Woods Basswood Dr./Just East of Hwy. 37 (undeveloped property)	16				П				П			П		П		П
8 Bryan Park 1001 S. Henderson St.	33	•			•				•							
10 Building Trades Park 619 W. Howe St.	3.3	•		•	П				•			П		П		П
11 Rev. Ernest D. Butler Park and Community Gardens 812 W. Ninth St. • Storywalk Trail	9.7	•		•	П				•	•		•		•		•
16 Crestmont Park 600 W. 16th St. Has an 18-hole frisbee golf course.	14	•	• •			•		•	•							
17 Ferguson Dog Park 4300 N. Stone Mill Rd. Has dog rinse and waste bag stations.	18.5	•				•			П			П		П		П
19 Goat Farm 2000 E. Winslow Rd. Restored native prairie.	31.5								П			П				П
20 Griffy Lake Nature Preserve 3400 N. Headley Rd. • 349-3732 (see page 7) • trails and boating	1,191		•	•	•	•	•		П			П				П
21 Highland Village Park 950 S. Harvey Dr.	6.2	•						•	•	•		•				•
23 Latimer Woods 3200 E. Buick Cadillac Blvd.	10	П		Г	П	•	•		П			П		П		П
24 Leonard Springs Nature Park 4685 S. Leonard Springs Rd.	84.8	П	•	Г	•	•	•		П			П		П		П
25 Lower Cascades Park 2851 N. Old State Rd. 37.	62.4	•		•	П				•				•			
26 Miller-Showers Park 100 W. 17th St.	9	•	•	Г	П				П	Т	T	П		П		П
28 Olcott Park 2300 E. Canada Dr.	41.5	•		•	П				•		•	•				
29 Park Ridge East Park 4221 E. Morningside Dr.	4.5	•			П	•		•	•							П
30 Park Ridge Park 3421 E. Longview Dr.	.5	•		Г	П	•	Г	•	•			П				П
31 Peoples Park 501 E. Kirkwood Ave. • Little Library	.3	•			П			•	П			П			•	П
32 RCA Community Park 1400 W. RCA Park Dr. Has six pickleball courts.	47.9	•		•	П			•	•							
33 Rose Hill Cemetery 1100 W. Fourth St. • 349-3498. Has dog waste bag stations.	26.3		•		П	•						П				
34 Schmalz Farm Park 3010 E. Daniel St.	6	•	• •		П	•	Г		•	•	•	П				П
35 Seminary Park 100 W. Second St.	1	•	•		П				П			П				
36 Sherwood Oaks Park 1600 E. Elliston Dr.	15.8	•			•	•	Г	•	•	•		П				П
37 Skate Park at Upper Cascades 2602 N. Kinser Pk. Has bowl, ramps, rails, and skating terrain.	32	•	•		•	•			П			П				
38 Southeast Park 1600 Sycamore Ct.	8.9	•			П			•	•							П
39 Switchyard Park and Community Gardens 1601 S. Rogers St. (see pages 8–9)	48.9	•		•	П			•	•			П		•		•
40 The Waldron, Hill and Buskirk Park 331 S. Washington St. (formerly Third Street Park)	5.5	•			П	•			П	9	e	П				
42 Twin Lakes Sports Park 2350 W. Bloomfield Rd.	52.9				П	•			П		•					П
43 Upper Cascades Park 514 W. Clubhouse Dr.	6.1	•			•	•			•	•	•	П		П		
44 Wapehani Mountain Bike Park 3401 W. Wapehani Rd.	43.3		•		•	•	•					П				Г
45 White Oak Cemetery 1200 W. Seventh St. • 349-3498	3.7					•										
46 Winslow Sports Complex 2800 S. Highland Ave.	40	•	•	•				•		•		•				
47 Winslow Woods Park/Willie Streeter Community Gardens 2120 S. Highland Ave.	40			Г								П		П		



ACCESSIBILITY GUIDELINES FOR DOCUMENTS ON THE CITY WEBSITE

All files uploaded to the City website, or otherwise electronically distributed to the public, need to be fully accessible. Accessible includes, *but is not limited to*, readable by assistive technology, images have captions and/or alternative text descriptions, and the use of high color contrast when placing text over an image.

ACCESSIBILITY CHECKLIST -

Before uploading your file, or distributing it electronically, complete this checklist to ensure the document is accessible.

ADD DESCRIPTIVE CAPTIONS OR ALTERNATIVE TEXT FOR ANY IMAGE(S) IN THE DOCUMENT.

In Word 2013:

- » Add alt text:
 - · Right click on image and select "Format Picture."
 - Select the "Layout & Properties" icon and choose "Alt Text"
 - Enter appropriate alt text only in the Description field (not the Title field).
- » Add caption:
 - · Right click on image and select "Insert caption."
 - · Enter caption.

In Google Docs:

- » Add alt text:
 - · Right click on image and select "Alt Text."
 - · Enter a title and description for the image.
 - · Click "Ok"

USE AN ACCESSIBILITY CHECKER TOOL In Word 2013:

- Open file
- · Click on "File" in the upper left-hand corner.
- On the Info page, click on the down arrow next to "Check for Issues"
- · Select "Check Accessibility"
- · Correct any issues found in "Inspection Results"

In Adobe Acrobat Pro (paid version):

- Open file
- Click on "Tools"
- On the Tools page, locate and click on the Accessibility tool under "Protect & Standardize"
- Click on "Accessibility Check" on the right side of the screen.
- · Click "Start Checking" on next screen.
- · Correct any issues listed in the report.

WHAT TO AVOID -

X AVOID UPLOADING SCANNED DOCUMENTS.

Scanned documents are viewed as an image unless you apply Optical Character Recognition (OCR) using Adobe Acrobat Pro. If your document requires a wet signature and scanning is unavoidable, you must apply OCR on the document after it is scanned.

- » To apply OCR:
 - · Open the scanned PDF document in Acrobat Pro.
 - Click the "Edit" tool in the right side pane.
 - · Adobe will then automatically apply OCR to your document.
 - Click "Close" to return to your document.
 - · Save your document.

X AVOID UPLOADING PDFs TO ONBOARD

Only upload Word documents. The system will automatically convert your Word document to an accessible PDF.

X AVOID LOW COLOR CONTRAST

This is less of an issue for business style text documents where the text is black on a white background but if you are using different color combinations, use this site to check your combinations; webaim.org/resources/contrastchecker/

> For a list of more ways to make your document accessible, check these linked resources at {insert bton.in link} <

APPENDIX E: ADA Grievance Procedure

The Americans with Disabilities Act requires that public entities such as the City of Bloomington that employ 50 or more people adopt and publish grievance procedures providing for prompt and equitable resolutions of grievances alleging any action that could be prohibited by Title II. The City of Bloomington's grievance procedure is described below. Anyone who believes he or she has been denied access to a City facility, program or service because of his or her disability may file a grievance. Anyone who is representing a person with a disability, as a parent, guardian, attorney or advocate, may do so as well.

Step One: Filing a Grievance

You or your representative should fill out an ADA complaint form (See Appendix X or online:

https://bloomington.in.gov/accessible) as completely as possible. The form should be filed in writing with the ADA Coordinator within 60 days of the alleged discriminatory act. Upon request, reasonable accommodations will be provided in completing the form, or alternative formats of the form will be provided. You may obtain a copy of the form by calling 812-349-3429 (voice), by calling 812-349-3458 (TDD), by e-mailing human.rights@bloomington.in.gov or by going to

http://bloomington.in.gov/accessible. The form explains the filing procedures.

Step Two: Conducting an Investigation

The City's ADA Coordinator will notify you that she has received your complaint within two business days of receiving it. She will begin her investigation into the merits of the complaint within five business days of receiving it. If necessary, she or an authorized representative may contact you to get more details about your complaint. If you do not want to be contacted, please indicate that on the complaint form. If your complaint alleges misconduct on the part of the ADA Coordinator, the Mayor will appoint another individual to investigate the merits of your complaint.

Step Three: Decision

After full consideration of the merits of the complaint, the ADA Coordinator or other authorized individual will prepare a written decision. A copy of the decision will be mailed to you within three business days of completion.

Step Four: Appealing the Decision

If you are dissatisfied with the ADA Coordinator's written decision, you may file a written appeal with the Mayor's Office within 20 business days from the date the decision was mailed. Your appeal must include an explanation of why you are dissatisfied with the written decision, and must be signed by you or by someone authorized to sign on your behalf. The Mayor's Office will notify you that it has received your appeal within two business days of receiving the appeal. The Mayor's Office, working with appropriate City staff, will decide the appeal within 20 business days of receiving it. A copy of the written decision on the appeal will be sent to you within three business days of completion.

Any City employee involved with processing or investigating ADA complaints will maintain the confidentiality of all files and records relating to the complaint, unless disclosure is authorized by the complainant or required by law. Any retaliation or intimidation used to discourage a complainant from filing a complaint or to punish a

and/or the Mayor's Office, as appropriate.



City of Bloomington ADA Complaint Form

The City of Bloomington strives to never discriminate against anyone on the basis of any legally protected category, including disability, and takes all such complaints seriously. If you believe the City has discriminated against you on the basis of your disability, please let us know so that we can take appropriate action.

You can file an informal complaint by contacting the City's ADA compliance officer at human.rights@bloomington.in.gov or by calling 812-349-3429. Or if you prefer, you may complete this form and submit it to the City.

You must file your complaint within 180 days of the alleged discriminatory incident.

If you believe that another entity in the City is violating the ADA, we want to know about that, too. We don't have the power to require private entities to comply with the ADA, but we can and do let them know if we believe they are in violation and what steps they can take to be compliant. If they do become compliant, we award them with an accessibility decal so members of the public know they are entering an accessible business.

If you need any assistance to complete this form, or if you need the form in an alternative format, please let us know.

Full name:	

Mailing address:	
Phone:	
Email address:	
Preferred contact method (check one): Mail; Email; Phone	
Please provide a detailed description of the alleged discriminatory practice or a occurred. To the extent you can, please provide relevant names and dates, telling you believed discriminated against you, what happened, when it happened, whappened and any other details you believe would be helpful to us. Feel free to additional pages if necessary.	ng us who nere it

How can this issue be resolved to your satisfaction?	
If there is anyone we may contact for more information to support or clarify your oplease list them here.	complaint,
Have you filed this complaint with anyone else? If so, with whom and when?	

Date

(If you prefer, you may submit this complaint anonymously. We will do our best to look into the situation and to remove any barriers to accessibility, with or without your name.)

You can submit your complaint by emailing it to human.rights@bloomington,in.gov, by faxing it to 812-349-3441, by mailing it to ADA Compliance Officer, P.O. Box 100, Bloomington, IN 47402-0100, or by dropping it off at Showers City Hall, 401 N. Morton St., Bloomington, IN.

Appendix G: City Council Resolution

Forthcoming upon review completion